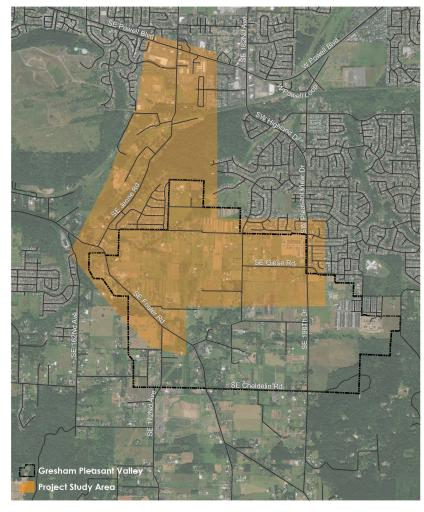
Project Need & Purpose

Pleasant Valley is growing – how do we keep Pleasant Valley moving and prepare for the future?

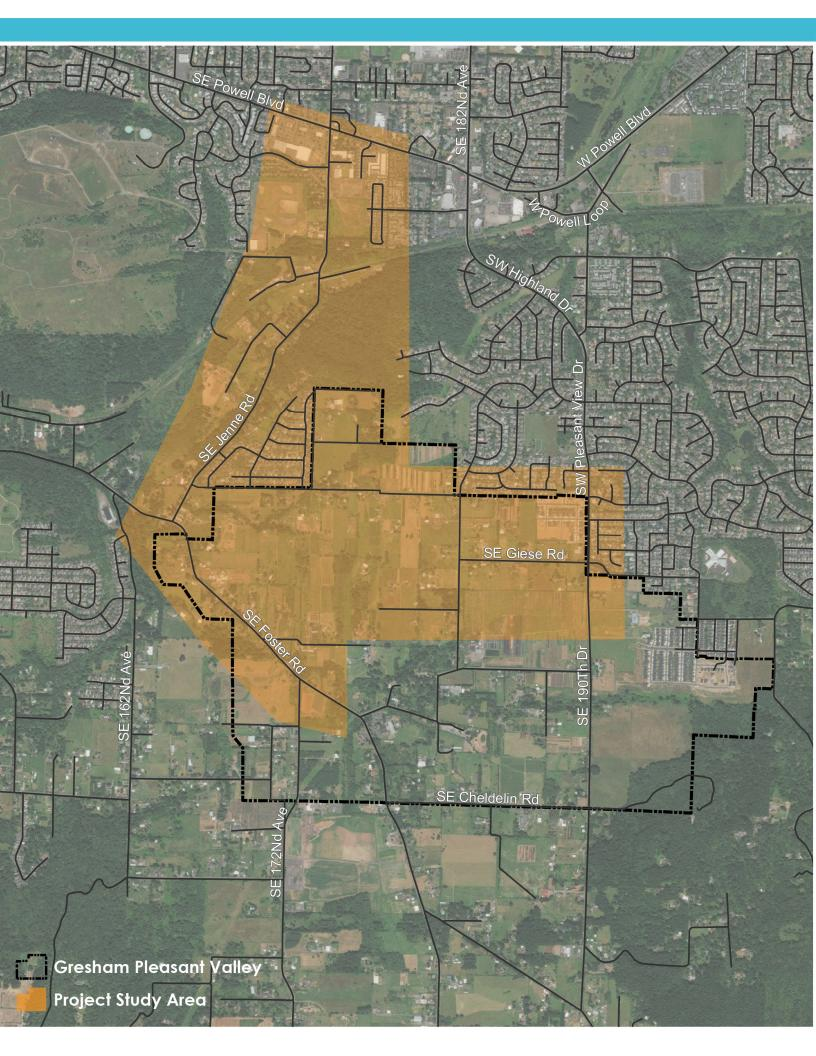
Project Purpose:

- Reassess the Pleasant Valley
 TSP based on the most recent
 transportation plans for the
 surrounding areas and
 projected growth
- Develop a long-term vision for the area
- Find near-term solutions to address community concerns and support growth of the area
- Identify improvement phasing, costs, right-of-way needs, and impacts

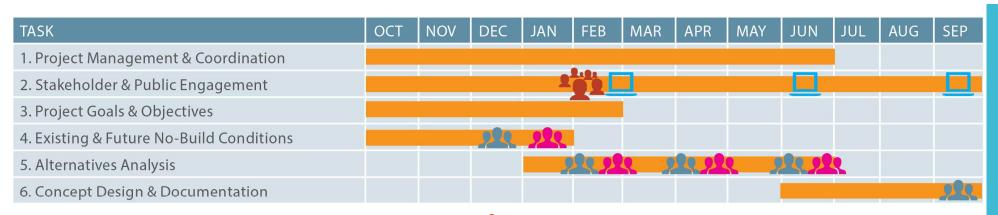








Project Schedule











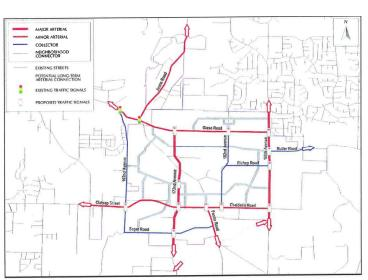




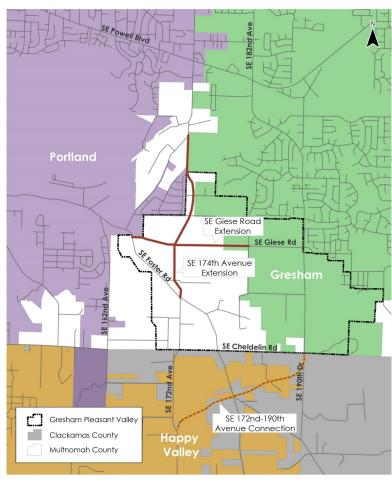


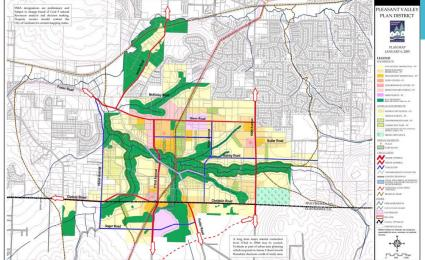
Related Planning Efforts

- Pleasant Valley Concept Plan (2002)
- Pleasant Valley Transportation System Plan (TSP, 2005)
- Pleasant Valley Plan District Plan (2005)
- Happy Valley TSP (2016)
- Gresham TSP (2013)
- Clackamas County TSP (2013)
- Multnomah County TSP (2016)
- Metro Powell/Foster Corridor Refinement Plan (2003)
- Metro Regional Transportation Plan (2014)
- East Metro Connections Plan (2012)



Pleasant Valley Concept Plan and TSP





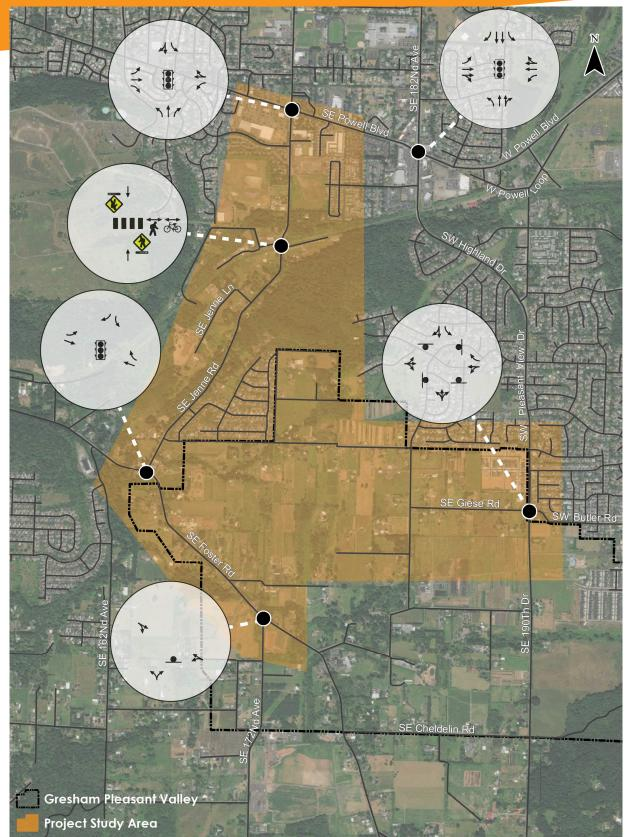








Existing Study Intersections









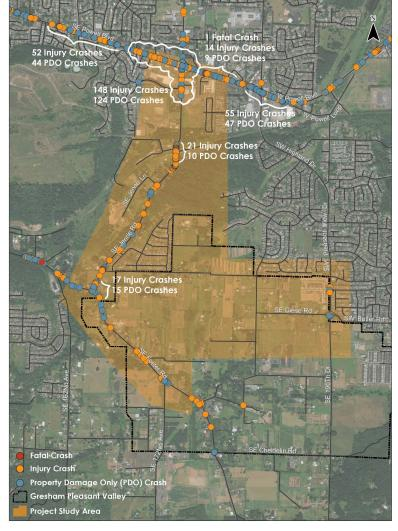
Crash History (2011-2015)

Intersection	Total Crashes	Observed Crash Rate at Intersection	Average Crash Rate by Traffic Control	Observed Crash Rate> Average Crash Rate?
Powell Blvd/ SE 174th Ave	51	0.99	0.477	Yes
Powell Blvd/SE 182nd Ave	58	0.86	0.477	Yes
SE Jenne Rd/ SE Foster Rd	8	0.20	0.275	No
SE 172nd Ave/ SE Foster Rd	30	1.08	0.131	Yes
SE 190th Dr/ SE Giese Rd	6	0.25	0.198	Yes

Exceeding average crash rates:

- Powell/174th and Powell/182nd: rear-end crash trend
- Foster/172nd and Giese/190th: angle crash trend

Crash data reflecting
January 1, 2011
through
December 31, 2015



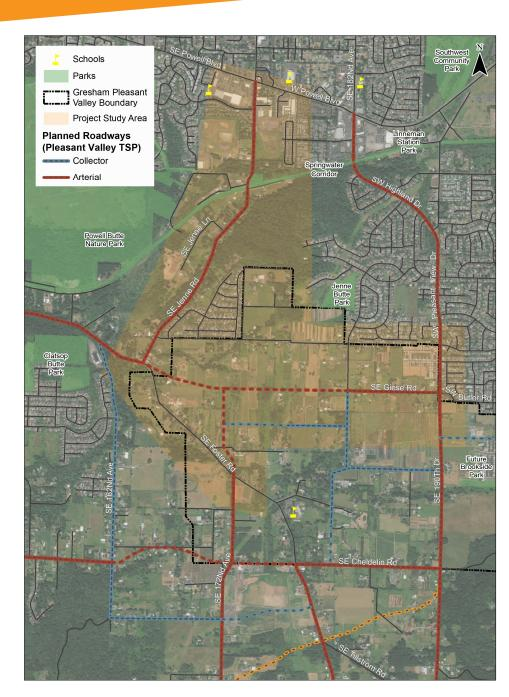




Planned Improvements & Future Conditions

Planned Improvements:

- Sidewalks and bike lane installations
- Transit enhancements
 - Transit hub in town center near 172nd Avenue/Giese Road
 - Regional and community routes
- Roadway extensions (shown with dashed lines)
- 172nd 190th
 Connection (shown in orange dashed line)



Intersections not meeting standards:

- Powell/174th during weekday AM and PM peak hours
- Powell/182nd during weekday PM peak hour (AM not analyzed)







Gresham Pleasant Valley Project Base Map Critical Habitat, ESH, & ORBIC **ESRA** Hydric Soils **NWI Wetlands** LWI Wetlands 100 Year Flood Zones Protection Plan Area (Portland) Tax Lots 25' Contours Planned Roadways (Pleasant Valley TSP) Collector Note: Foster Road (shown in white) downgraded to local road between Jenne and Cheldelin City of Gresham and Metro Lands City of Gresham Metro Metro/City of Gresham Giese Road Butler Road Richey Road

KITTELSON & ASSOCIATES





Project Area Needs

- North-south and east-west connectivity
- Connectivity for those headed to Portland from SE 172nd Avenue (currently provided with Foster Road)
- Improvements for:
 - Projected operational failures at 182nd/Powell and 174th /Powell
 - Safety issues at the SE 172nd Avenue/Foster Road
- Others?









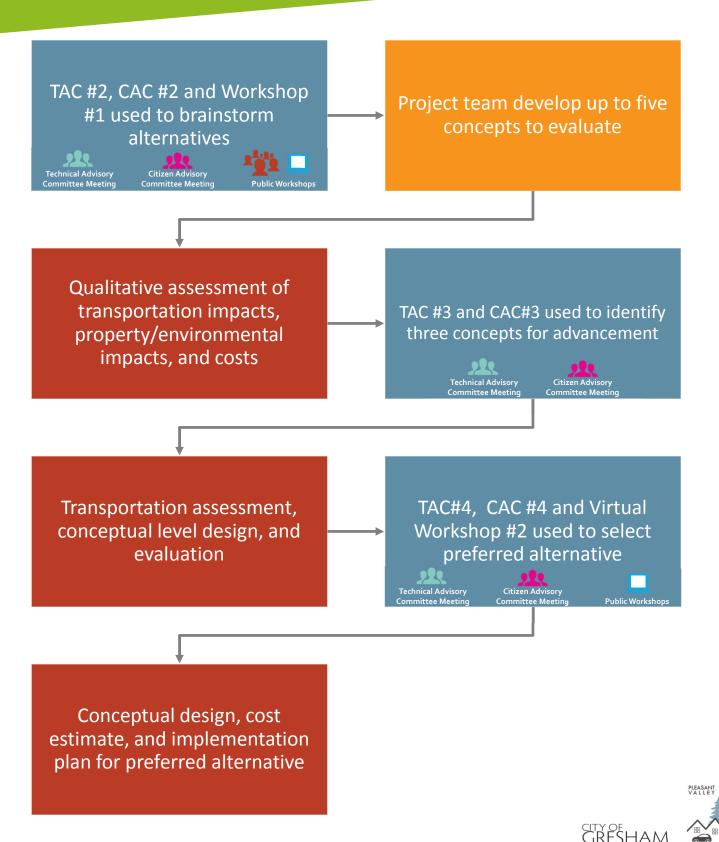
Goals & Objectives

	Goals	Objectives
Process Focused	Clear Plan	 Provide a clear plan for the area, including an implementation strategy. Incorporate and build from previous plans for the study area.
	Community Involvement	 Communicate key milestones throughout the project to the public. Build community support and understanding of how and why the preferred solution was selected.
	Feasible Plan	 Accurately and clearly identify the feasibility of potential alternatives. Consider anticipated costs, funding sources, environmental impacts, and permitting.
	Coordinated Plan	 Coordinate with neighboring jurisdictions and area partners to provide consistency with other area plans.
e Focused	Livability	 Incorporate design elements that increase community livability and cohesiveness. Support an integrated approach to land use and transportation planning to encourage livable and sustainable communities, decrease average trip lengths, and increase accessibility for all modes. Preserve, restore and enhance natural resources and develop connected habitat corridors.
Outcom	Mobility	 Promote efficient movement of people and freight. Facilitate access to daily needs and services. Provide transportation options for all modes of travel. Balance the functional classification system throughout the study area.
	Safety	 Reduce crash frequency and severity of crashes for all modes of travel.





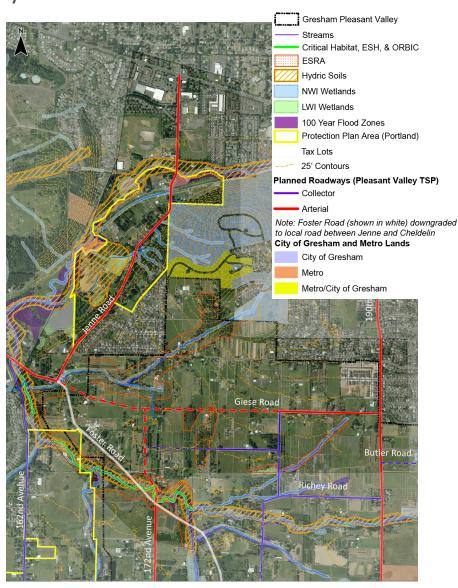
Alternatives Process





Potential Alternatives

Help us generate alternatives to study for the Pleasant Valley Area to improve connectivity and address existing and future transportation needs. For each option, what question would you like us to answer? We've provided a few ideas from the Technical Advisory Committee and Community Advisory Committee to get you started. See the wall for more ideas!



KITTELSON

Potential Alternatives:

Improve Foster Road/172nd
Avenue with a roundabout,
signal, or all-way stop-control

Improve Jenne Road to have turn lanes and a multi-use path

Realign 172nd to free-flow to Foster

Questions to consider include:

What are the environmental and topographic impacts?

How do these options impact planned land uses?

How do these options impact operations on Powell?



Next Steps

Visit our project website for more information and sign up to receive project updates:



https://greshamoregon.gov/ Pleasant-Valley-TSP/



Participate in our Virtual Public Workshop and watch out for our second Virtual Public Workshop in **June**!

