

MEMORANDUM

Project #: 21353 June 12, 2018 Date:

Steering Committee To:

Andy Daleiden, PE From:

Project: 2018 Billings Urban Area Long Range Transportation Plan

Public Comment Summary #1 Subject:

This memorandum summarizes public feedback received to date for the 2018 Billings Urban Area Long Range Transportation Plan (LRTP). Public comments were collected through middle school outreach, an online survey and a public open house in May 2018.

INTRODUCTION

The Yellowstone County Metropolitan Planning Organization (MPO) conducted a public outreach effort in order to introduce the LRTP and collect feedback on goals, objectives and needs. Outreach efforts included:


- Riverside Middle School classroom outreach
- Public open house
- Online survey

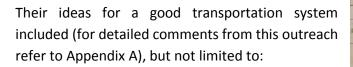
MIDDLE SCHOOL OUTREACH

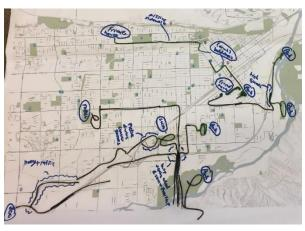
Kittelson & Associates, Inc. (Kittelson) presented to three classes (two geography classes and one social studies class) at the Riverside Middle on Tuesday May 15th, 2018. These three classes included approximately 50 students. Kittelson presented information on transportation planning and then asked the students to map how they traveled to school and to after school or weekend activities. The students mapped the routes they took, and color coded them by what mode of transportation they used (see images on next page). The students then discussed issues about these routes. Next the students were asked "What makes a good transportation system?". They wrote these ideas down on sticky notes



and placed them on a board for group discussion (see comment example below). These notes were also presented at the public open house.









- More sidewalks
- Improve sidewalks
- Test drivers every 20 years
- Hoverboard
- Fix potholes
- More buses
- Better signal timing



PUBLIC OPEN HOUSE

The public open house was held at the Billings Library from 4 pm to 7 pm. The purpose of the open house was to give the public an opportunity to learn about the plan, review technical information about the LRTP, and provide comment on the following three items:

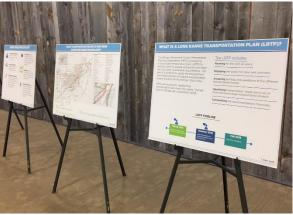
- What goals are most important to you for the plan?
- What transportation needs and opportunities exist today?
- What you like to see for the future transportation system?

Attendees were able to review materials on the LRTP, provide mapped comments regarding needs and opportunities, and provide feedback on goals and focus areas. 25 people signed into the meeting, 32 map comments were received and three comment sheets. Appendix B includes the open house display boards. Appendix C includes the completed comment sheets from the open house. Appendix D includes the sign-in sheet from the open house.





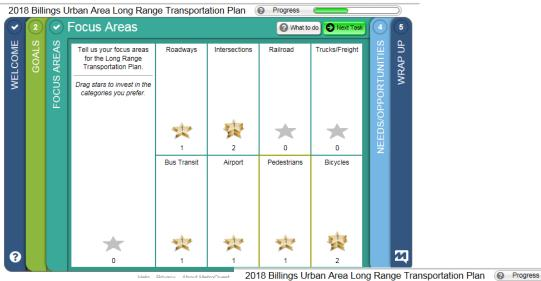


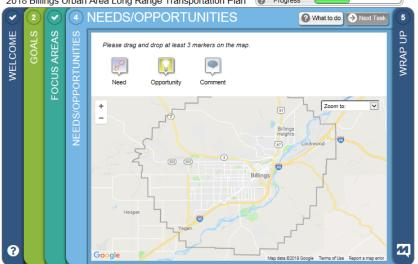


ONLINE SURVEY

An online survey was developed to provide information on the LRTP, collect feedback on goals, priorities and allow users to map their comments regarding needs and deficiencies. The same questions were asked on the survey as at the public open house. The online survey ran from May 14th to May 29th and had 139 participants. The site is no longer active, but the demo site can be viewed at: https://2018BillingsLRTP-demo.metroquest.com





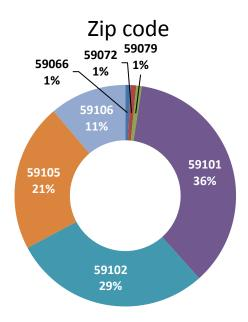


Help Privacy About MetroQuest

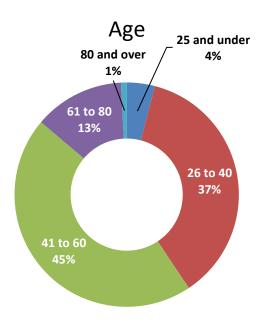
COMMENT SUMMARY

DEMOGRAPHICS

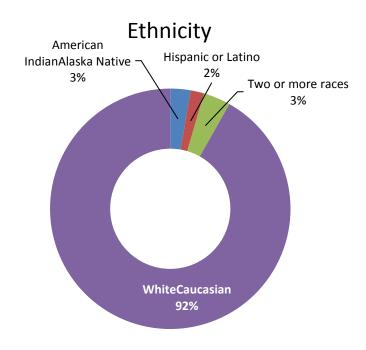
1) What zip code do you live in?



2) What is your age?



3) What is your ethnicity?

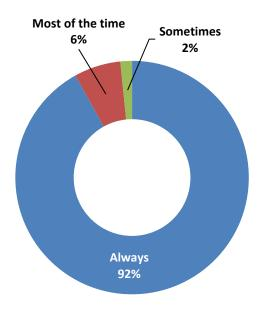


US Census Data Demographics for Yellowstone County

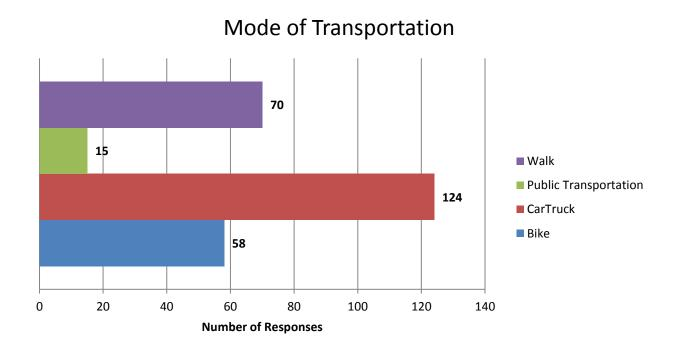
White/Caucasian:91% | American Indian/Alaska Native:4.6% | Hispanic or Latino:5.5% | Two or more races:2.9%

4) How often do you wear a seat belt?

Seat Belt Use



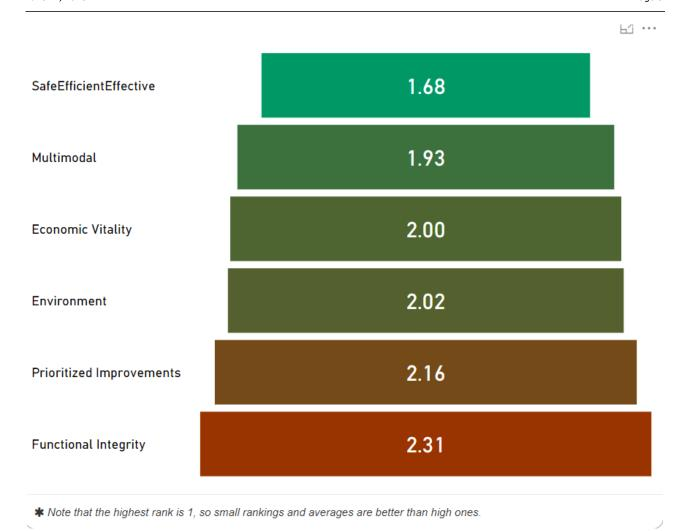
5) What mode of transportation do you use (check all)?



GOALS

Prioritizing goals helps the MPO guide future project prioritization. Survey respondents were asked to rank their top 3 transportation goals.

- Safe, Efficient, Effective: Develop a transportation system that is safe, efficient, and effective
- Functional Integrity: Optimize, preserve, and enhance the existing transportation system
- Prioritized Improvements: Identify and prioritize projects that mitigate deficiencies, maximize the use of existing facilities, and balance anticipated needs with available funding
- **Environment:** Develop a transportation system that protects the natural environment and promotes a healthy, sustainable
- Multimodal: Create a transportation system that supports the practical and efficient use of all modes of transportation
- **Economic Vitality:** Ensure adequate transportation facilities to support the existing local economy and connect Billings to local, regional, and national commerce

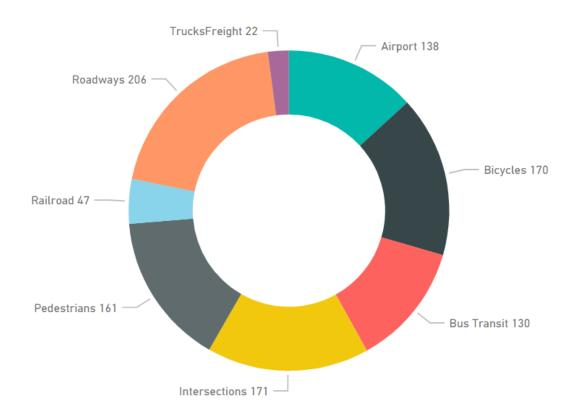


FOCUS AREAS

Survey respondents were asked to identify their focus areas for the Billings Urban Area Long Range Transportation Plan.

- Roadways
- Intersections
- Railroad
- Truck/Freight
- Bus/Transit
- Airport
- Pedestrians
- Bicycles

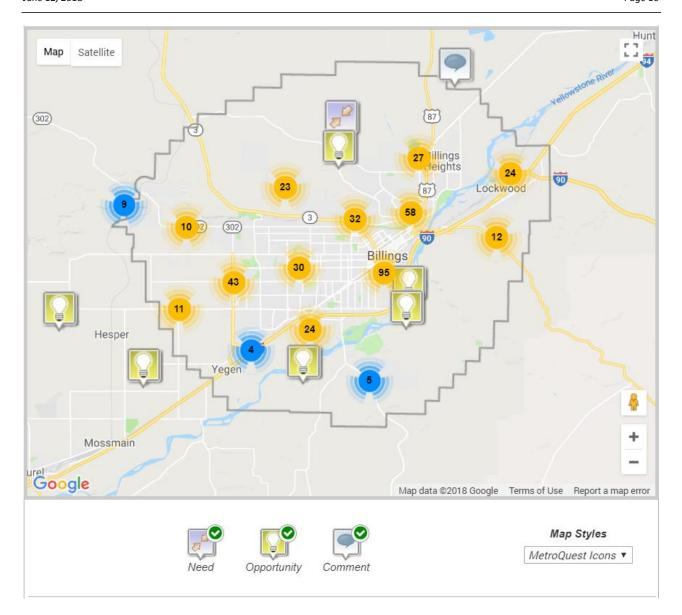
The chart on the next page summarizes the number of chips/coins dropped into a focus area. The focus areas with the most chips/coins were roadways, intersections, and bicycles followed by pedestrians, airport, and bus transit followed by railroad and truck/freight.



NEEDS AND OPPORTUNITIES

Survey respondents were asked to use the map to tell us about needs and opportunities with the existing transportation system in the Billings Urban Area. A spreadsheet of these comments is included in Appendix E. In total, 418 map comments were provided by respondents, which fell into the following categories: 89 general comments, 103 comments on opportunities, and 226 comments on needs. The map on the next page provides a snapshot of where comments were provided within the study area.

Kittelson is evaluating the comments in more detail for further use in the development of the project list for the LRTP. In short, the comments, needs and opportunities included a range of issues and project types, including but not limited to pedestrian crossings, bicycle facilities, more bus frequency, at-grade railroad crossings enhancements, roadway extensions, new roadway connections from Highway 3 to the Interstate, and intersection enhancements.



Appendix A Middle School Outreach Comments - What Makes a Good Transportation System?

Middle School Comments - What Makes a Good Transportation System?

29. Safer neighborhoods

30. More street lights

31. Transit

1. More bridges over train track 32. Less potholes 2. More sidewalks 33. More drains 3. More sidewalks 34. Stop Signs 4. Hoverboards 35. Safety/Personal Safety Good Roads 36. Less drunks 6. Good Drivers 37. More than one way to get somewhere 7. More plows 38. Subway trains More and better drains 39. Road maintenance 9. Better sidewalks 40. Transportation out of town 10. More sidewalks 41. Sidewalks 11. Less traffic 42. Pedestrian Crossings 12. Using less non-renewable sources 43. Train Crossings 13. Less red light running 44. Crosswalks and more bike roads 14. Better safety at intersections 45. Busses coming more 15. Bike paths 46. Less cars 16. Better passage ways 47. More cautious driving (less dangerous 17. More alternate routes especially in the winter 18. Flying cars 48. Drivers that aren't form Billings 19. More available ride services 49. Less expensive 20. More available ride services 50. Guardrails and rumble strips 21. Better sidewalks 51. Better draining system 22. Not having to worry about getting hit 52. Slow down signs near neighborhoods 23. Underground walk ways 53. More sidewalks 24. Feeling safer 54. Stop Signs 55. Quick lights 25. Sidewalks in more places 26. A driving test every 20 years 56. No major traffic 27. Less Cars 57. More routes to places 28. More walkers, bikers 58. accessible

59. Safe (lots of stop signs)

61. Better crosswalks and sidewalks

60. Sidewalks

- 62. Signs that say "yield to pedestrians"
- 63. Less drunks
- 64. Better roads
- 65. Good Roads
- 66. Good people
- 67. Sidewalks
- 68. Stop lights
- 69. Stop Signs
- 70. Less crammed streets
- 71. bike lanes
- 72. Good roads
- 73. No pot holds
- 74. Stop signs
- 75. Stop lights
- 76. Safe driving
- 77. Good sidewalks
- 78. Less rocks
- 79. More stop signs
- 80. Fixed roads
- 81. More sidewalks
- 82. Better sidewalks
- 83. Less cars
- 84. Some people can ride bikes
- 85. Helicopters and jets
- 86. Safer old drivers
- 87. Less pot holes so my head doesn't hit the car roof
- 88. Heated roads
- 89. Moving sidewalks
- 90. Teleportation
- 91. More careful drivers
- 92. No drunk drivers

- 93. Stop lights that don't change when no one is there
- 94. Better stop lights
- 95. Calm streets
- 96. Safe sidewalks
- 97. More crosswalks
- 98. I want to see more bike lanes

Appendix B Public Open House #1
Display Boards

Thank you for attending tonight's open house for the Billings Urban Area Long Range Transportation Plan. The purpose of this open house is to give you an opportunity to learn about the plan, review technical information, and provide comment on the following three items:

- What goals are most important to you for the plan?
- What transportation needs and opportunities exist today?
- What would you like to see for the future transportation system?

Who Is Involved?











The primary sounding board is the Steering Committee (SC), which includes representatives from the above agencies. Public involvement is a major contributor to the plan development.

The consultant team for the project includes Kittelson & Associates, Inc. and DOWL.







WHAT IS A LONG RANGE TRANSPORTATION PLAN (LRTP)?

The Billings-Yellowstone County Metropolitan Planning Organization (MPO) is preparing a long range transportation plan (LRTP) to address travel by people and goods and meet the local, state, and federal requirements. The plan is a blueprint to guide the development and implementation of needed transportation system projects for the Billings Urban Area.

MPOs are required to update their transportation plan every four years. The last plan for Billings was completed in 2014.

The LRTP includes:

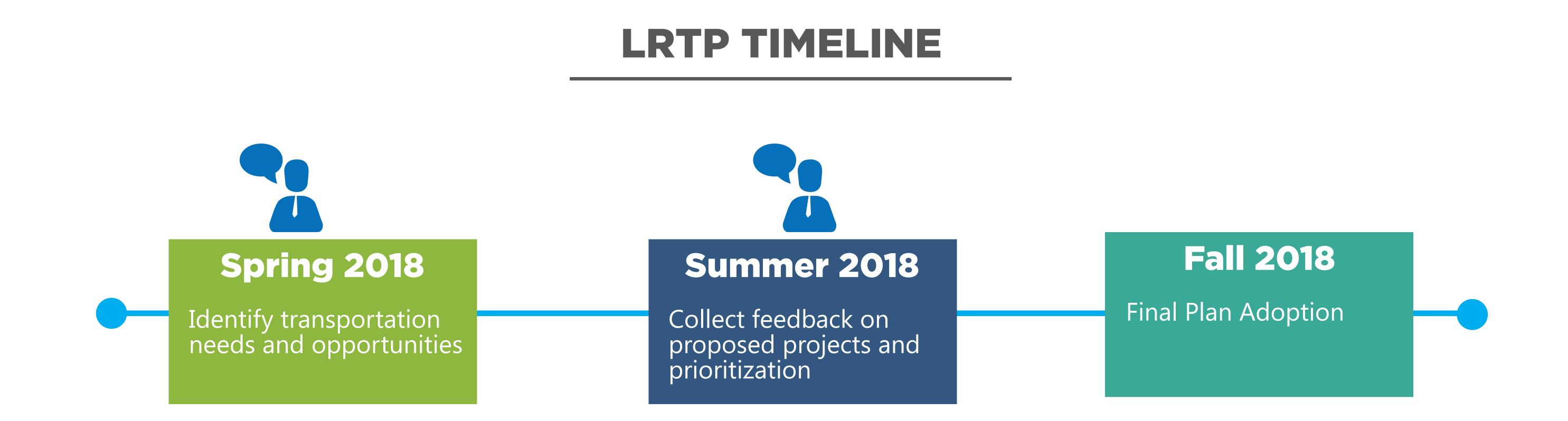
Planning for the next 20 years

Engaging the public for input and comment

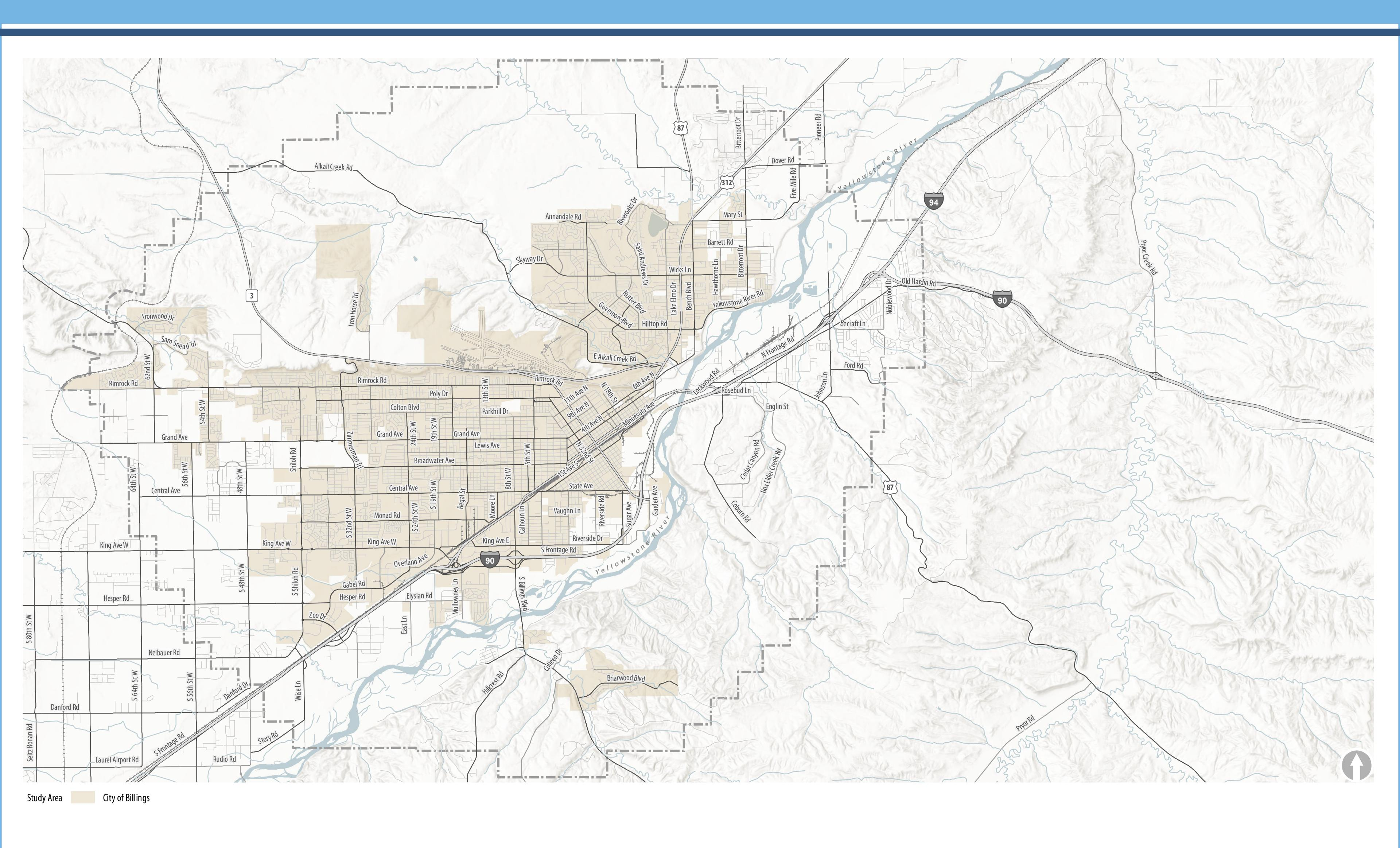
Assessing facilities and operations of the different transportation modes

Identifying transportation needs and a set of short and long-range transportation projects

Constraining the recommendations financially



STUDY AREA




DRAFT GOALS FOR 2018 LRTP




Safe, Efficient, Effective

Develop a transportation system that is safe, efficient, and effective



Environment Develop a transportation system that protects the natural environment and promotes a healthy, sustainable community




Functional Integrity

Optimize, preserve, and enhance the existing transportation system



Multimodal Create a transportation system that supports the practical and

efficient use of all modes of transportation



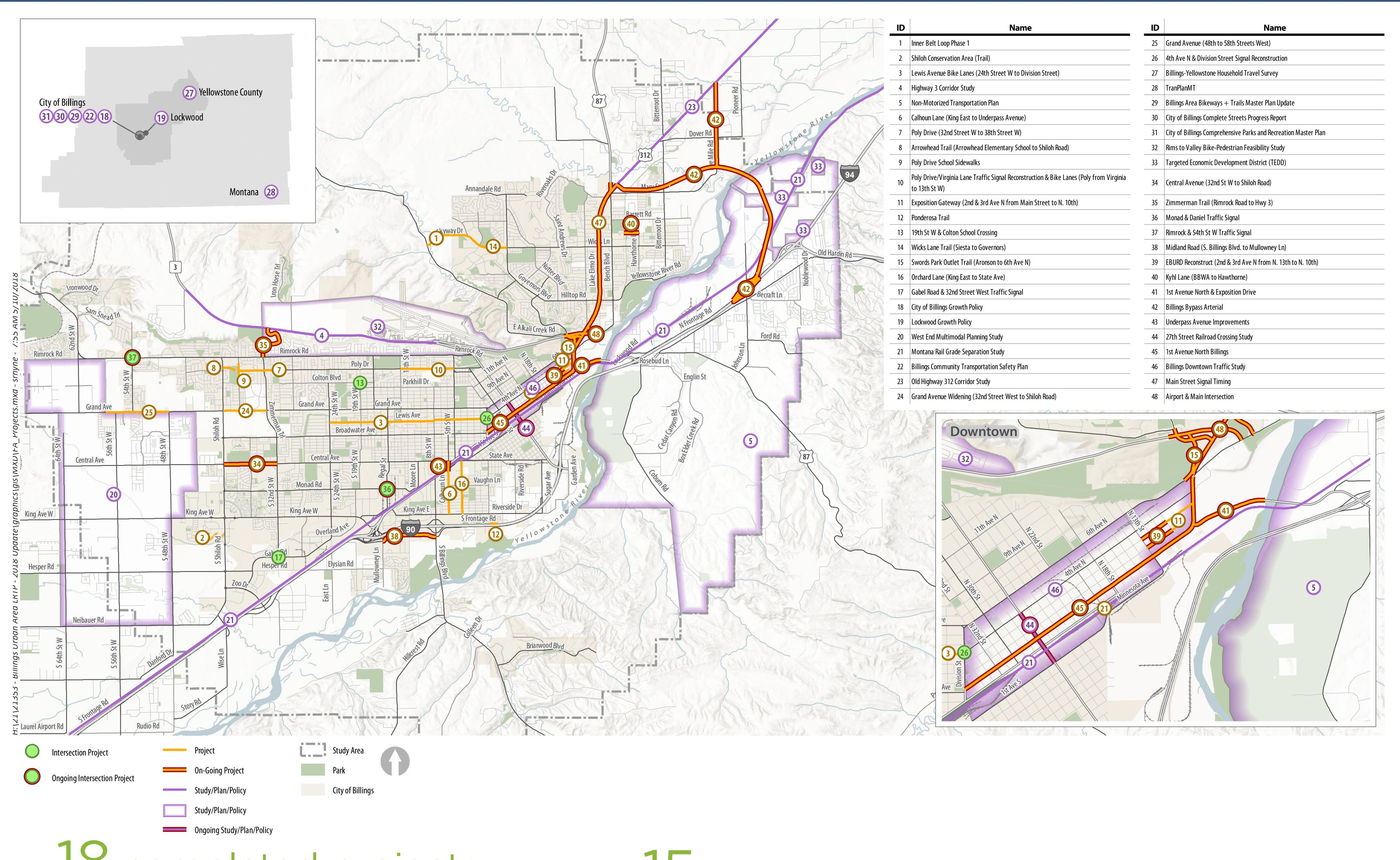
Prioritized Improvements

Identify and prioritize projects that mitigate deficiencies, maximize the use of existing facilities, and balance anticipated needs with available funding



Economic Vitality Ensure adequate transportation facilities to support the existing local economy and connect Billings to local, regional, and national commerce

WHAT TRANSPORTATION PROJECTS HAVE BEEN COMPLETED SINCE THE 2014 LRTP?

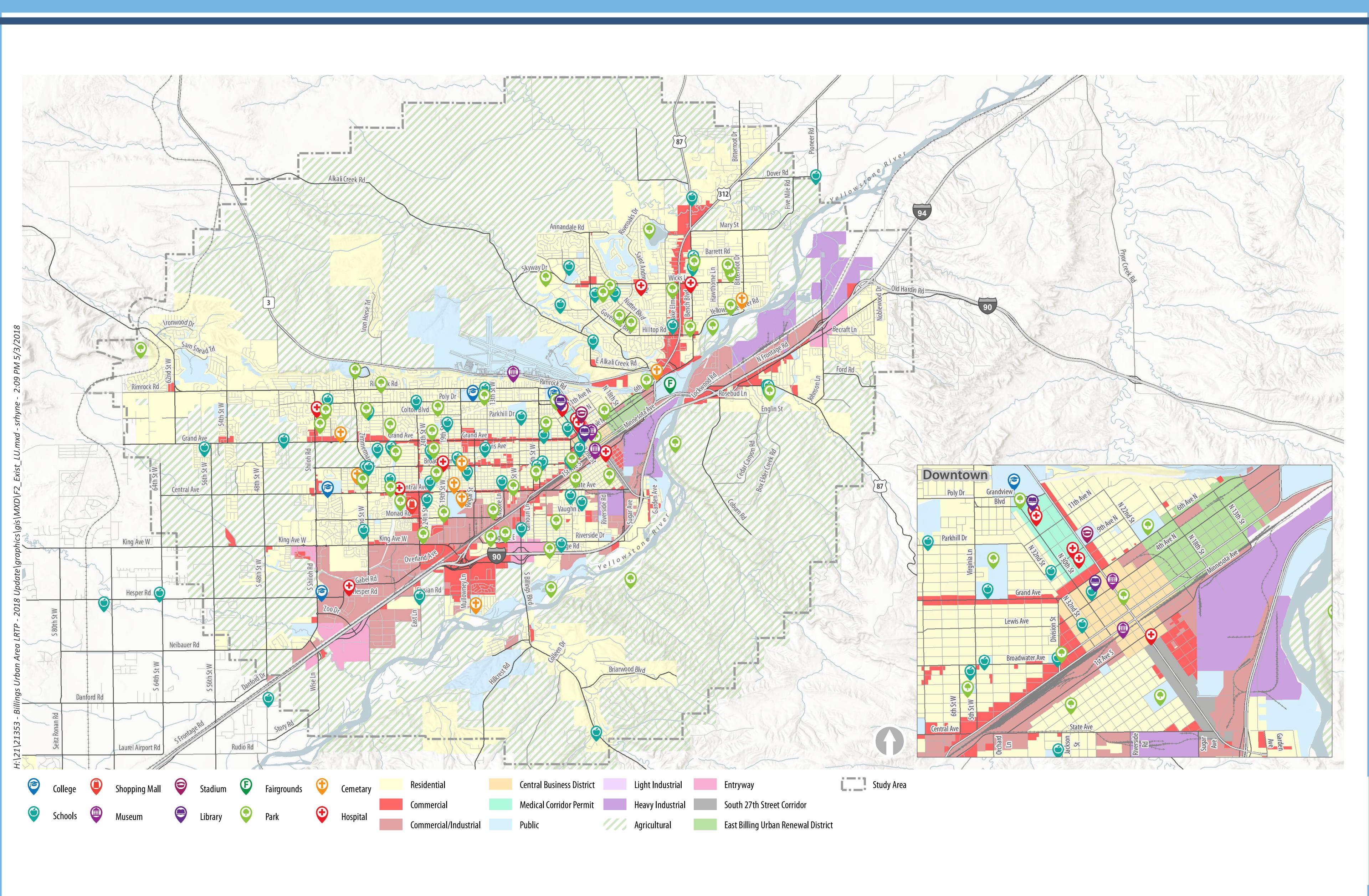


18 completed projects

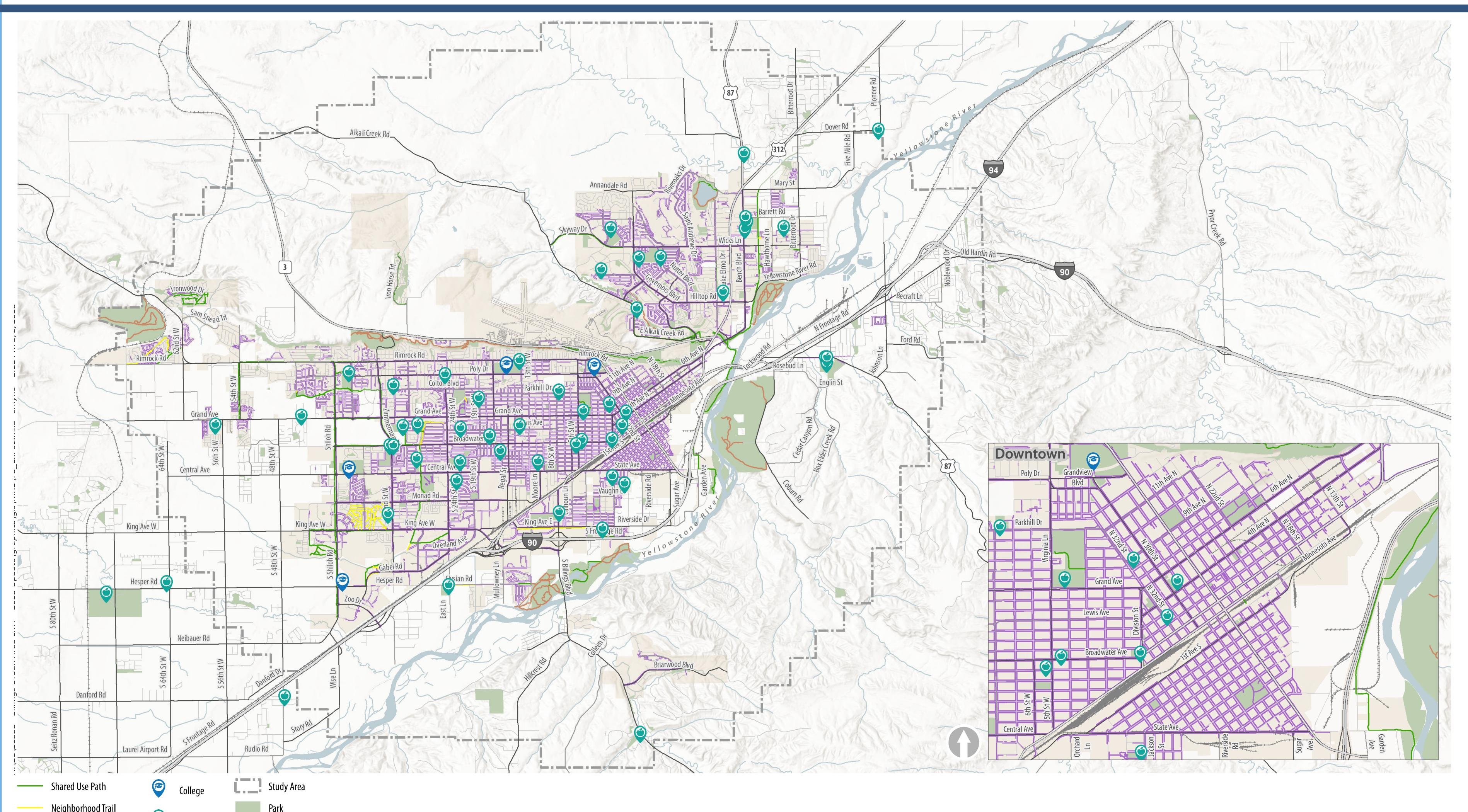
15 Ongoing projects/studies/plans

15 completed studies/plans

EXISTING LAND USE



EXISTING PEDESTRIAN AND TRAIL FACILITIES



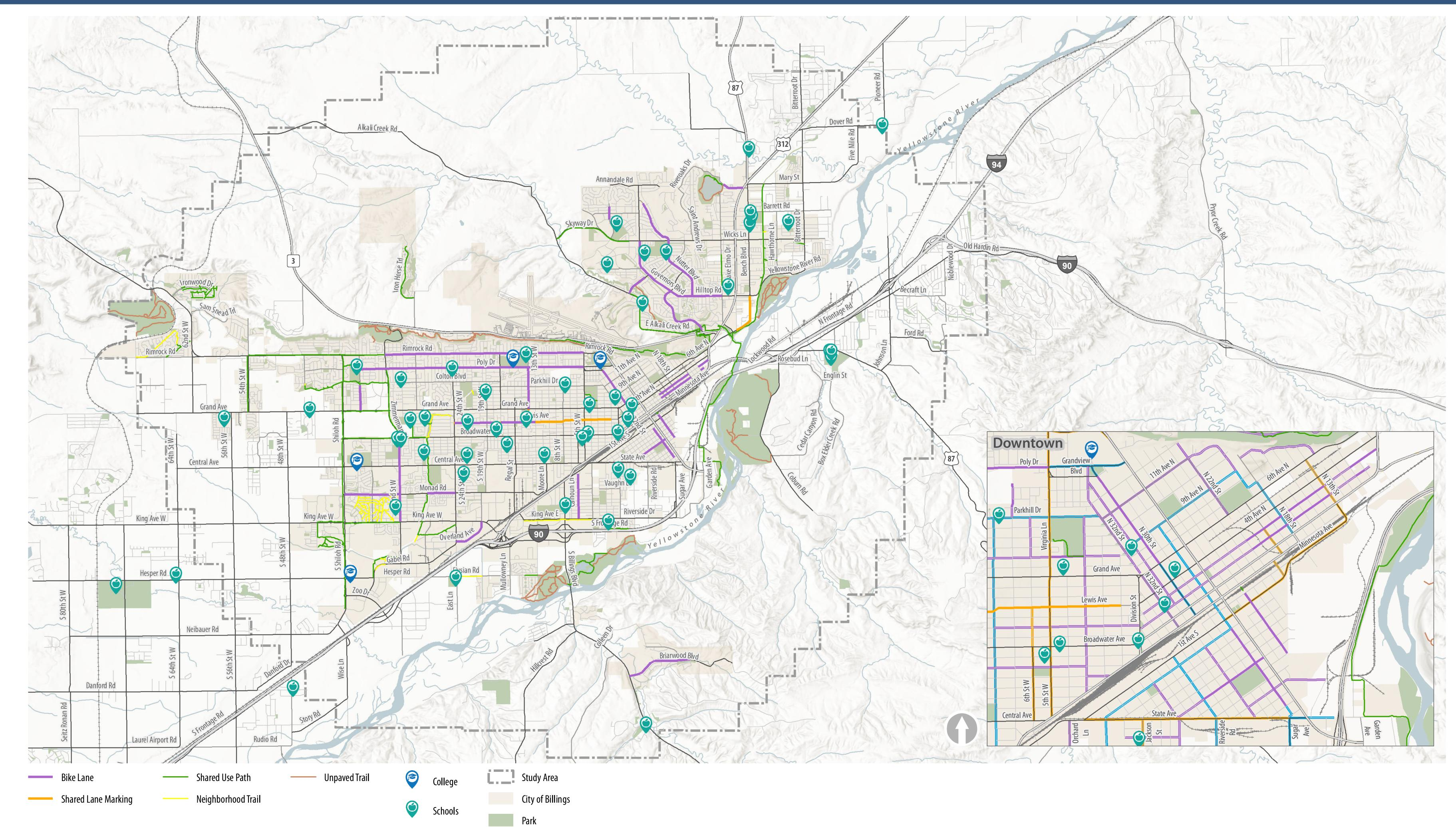
660 Miles of sidewalks

11 Miles of neighborhood trails

45 Miles of shared use paths

3.3% Billings residents commute by walking*

EXISTING BIKEWAYS AND TRAIL FACILITIES



26 Miles of bike lanes

2.6 Miles of shared lanes

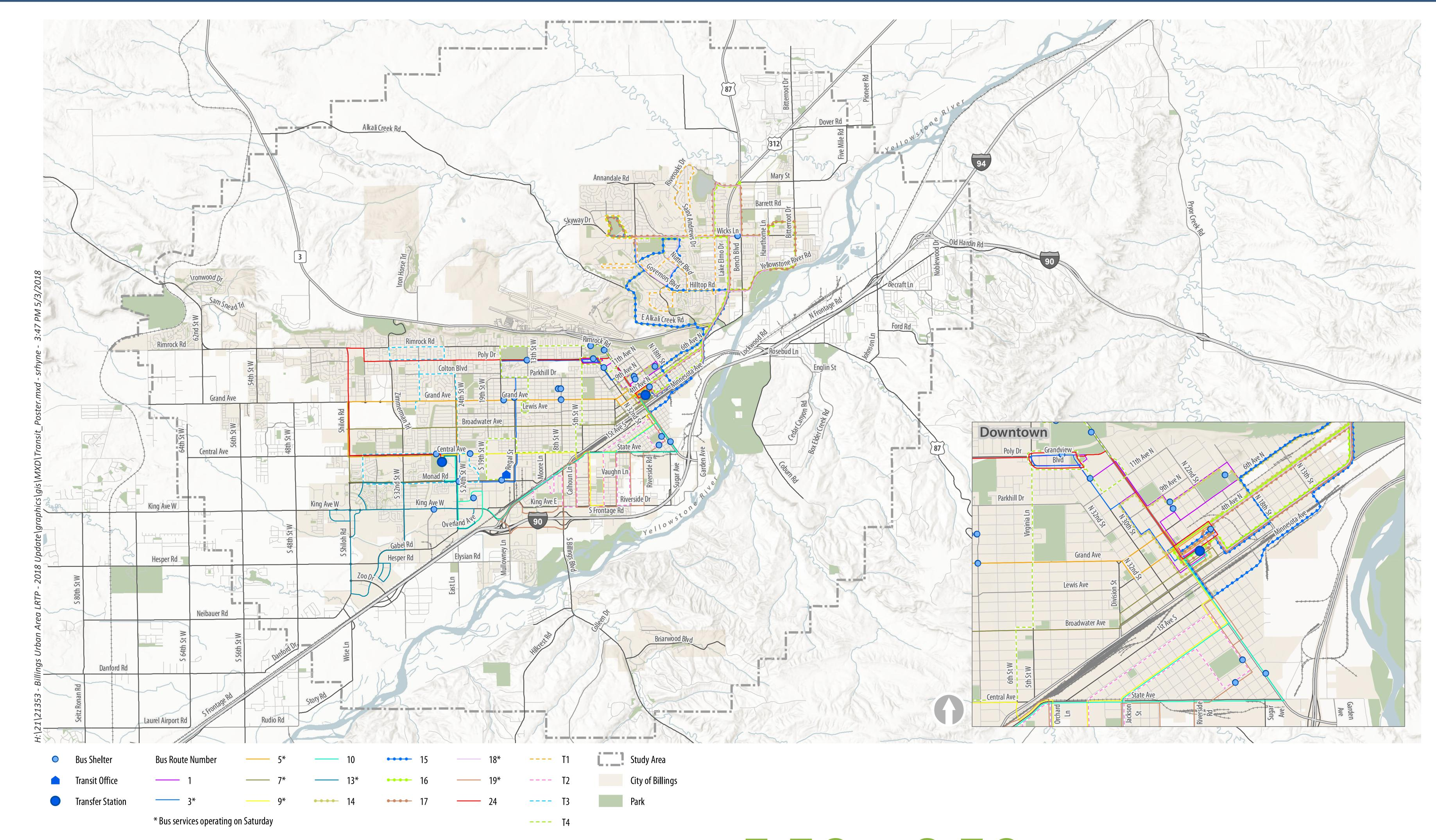
45 Miles of shared use paths

1% Billings Residents Commute by bike*

11 Miles of neighborhood trails

*2010-14 ACS Data MAY 2018

EXISTING BUS ROUTES



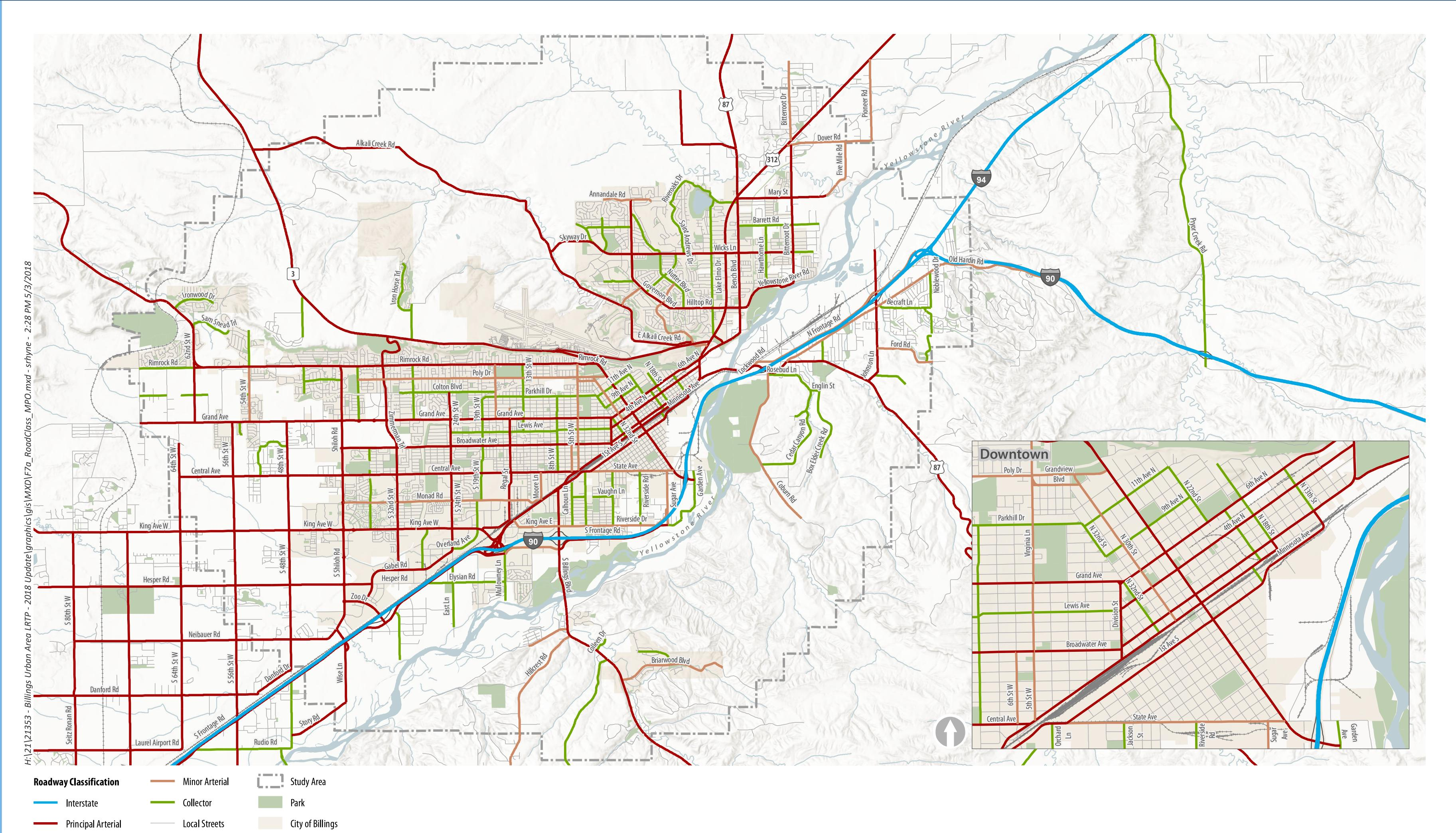
*2010-14 ACS Data

1% Billings Residents Commute by bus*

5:50a-6:50p Weekday hours

8:10a-5:45p Saturday hours

EXISTING ROADWAY FUNCTIONAL CLASSIFICATION



970 Miles of roads

18 Roundabouts

173 of signalized intersections

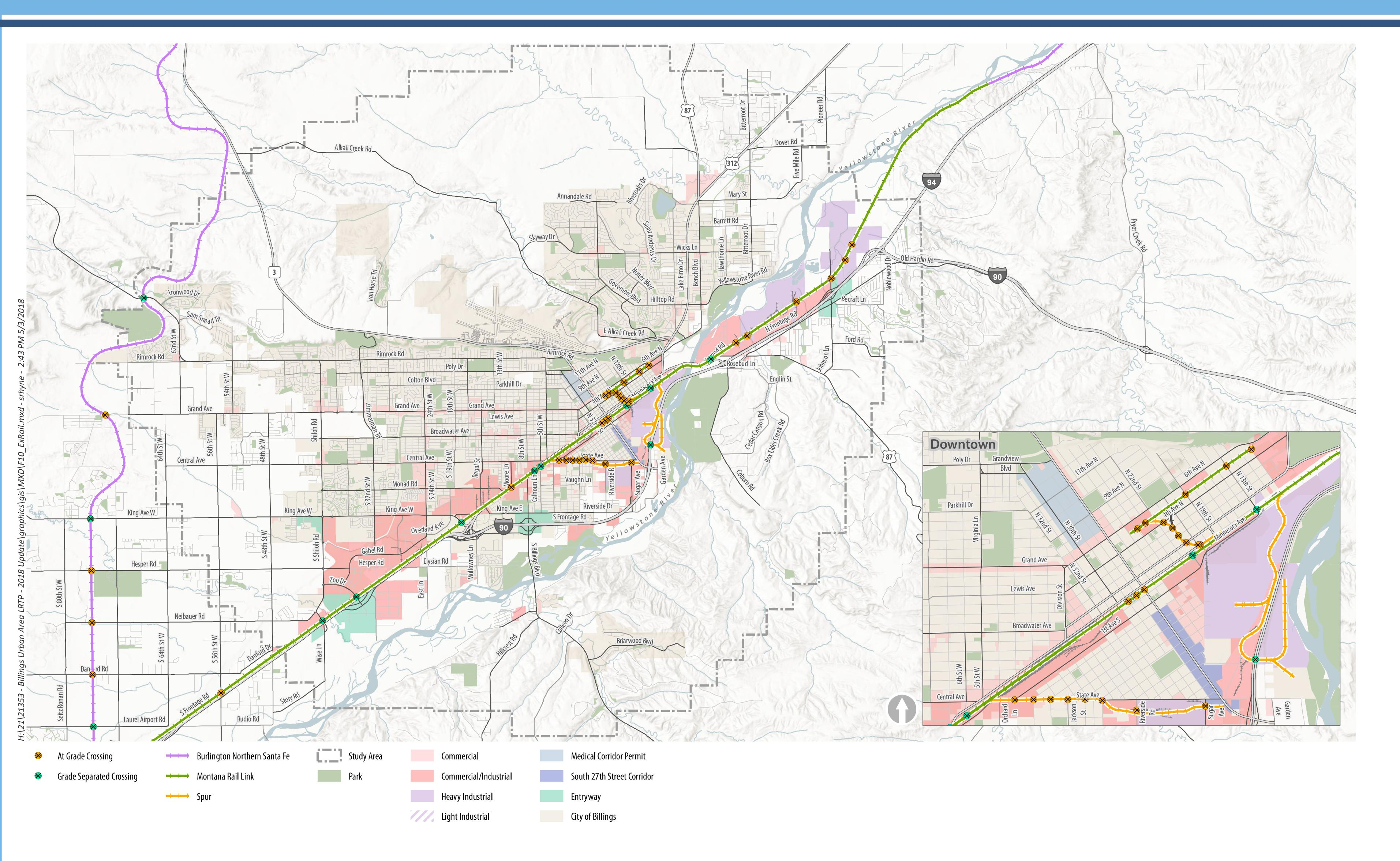
Freeways serve high speed, long distance travel movements and provide limited access to adjacent lands.

Arterials serve higher volumes of traffic, particularly through-traffic, at higher speeds.

Collectors carry locally generated traffic at lower speeds.

MAY 2018

EXISTING RAILROAD FACILITIES

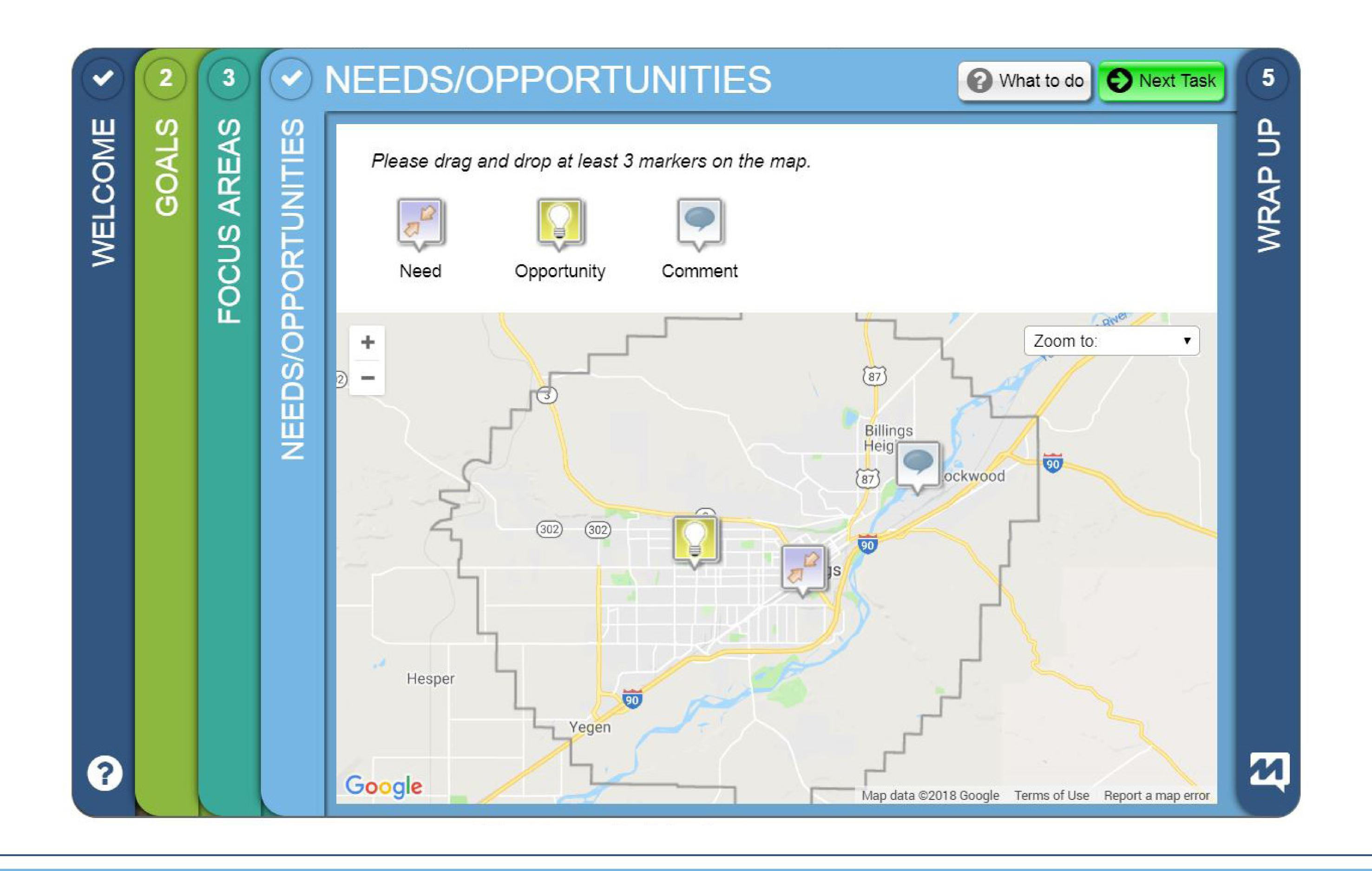


36 at-grade railroad crossings 12 grade-separated railroad crossings

HELP US IDENTIFY THE TRANSPORTATION NEEDS AND OPPORTUNITIES

Based on your understanding of the transportation system, please use the numbered stickers and map to identify the location of needs and opportunities.

Additionally, we have an interactive survey tool (screen shot below) set-up on the iPad that you can use to identify needs and opportunities.



HELP US IDENTIFY THE FUTURE TRANSPORTATION VISION FOR THE BILLINGS-URBAN AREA

In the next phase of the LRTP, a short- and long-range project list will be identified to address current and future transportation needs. This project list will be financially constrained. To assist the project team in identifying the vision and project priorities, please use your comment sheet to identify the three areas that are most important to you.












Bus Transit





Railroad



Stay Involved

- Sign up on the "Notify Me" list on the City's website: http://ci.billings.mt.us/
- Attend future public meetings
- Check back frequently for updates on our project website at www.billingslrtp.com
- Provide comments via our interactive web map survey: http://maps.kittelson.com/ billingslrtp
- Contact **Scott Walker** (MPO) at 406.657.8246 or via email at walkers@ci.billings.mt.us

What is Next?

- Summarize comments from Public Informational Meeting #1
- Develop and analyze year 2040 conditions
- Prepare a draft list of short and long range projects
- Present materials at Public Informational Meeting #2 (September 2018)
- Prepare draft plan for review and comment

All displays and handouts from tonight will be posted on the project website at www.billingslrtp.com for review and comment.

Thank you for participating!

Appendix C Public Open House #1 Comment Sheets

COMMENTS Billings Urban Area Long Range Transportation Plan Public Open House

May 2018

What zip code do you live in? <u>\ \ \ \ \ \ \ \ \ \ \ \ \ \ \ \ \ \ \</u>		
-A	Car/Truck/Motorcycle	
	Bike	LONG
	Walk	20110
	Public Transportation	
	Other:	



Goals

Prioritizing goals helps the MPO guide future project prioritization.

Please rank your top 3 transportation goals.

Rank Top 3 (1, 2, 3)	Goal
	Safe, Efficient, Effective: Develop a transportation system that is safe, efficient, and effective
	Functional Integrity: Optimize, preserve, and enhance the existing transportation system
	Prioritized Improvements: Identify and prioritize projects that mitigate deficiencies, maximize the use of existing facilities, and balance anticipated needs with available funding
	Environment: Develop a transportation system that protects the natural environment and promotes a healthy, sustainable
	Multimodal: Create a transportation system that supports the practical and efficient use of all modes of transportation
	Economic Vitality: Ensure adequate transportation facilities to support the existing local economy and connect Billings to local, regional, and national commerce

Comments: WHEN BYILDING THE LOCKWOOD HELDHIS BYPASS
PLENE STANT THE CONSTRUCTION ON THE NOADS IN LOCKWOOD
BEFORE WORKING ON THE SUNCE. HAVEN THE ROADS IN
LOCKWOOD BYILT WONLD ENCOUNANT BUSINESS DEVELOPMENT
IN THE AREA THAT PROBABLE WON'T MOVE IN MATICE
THE MAIN ROADS AND BUILT. THIS WOULD HELP BUILDING
THE TAX BASE FOR THE SCHOOLS.

Focus Areas

Tell us your focus areas for the Long Range Transportation Plan. Check your top four (4) areas.

Check 4	Focus Area	
	Roadways	
	Intersections	
	Railroad	
	Trucks/Freight	
	Bus Transit	
	Airport	
	Pedestrians	
	Bicycles	
Other Comments: _		
If you would like to reco	eive project updates, please fill out the information below.	
Name: PETER FREIVALVS		
Name: PETER FREIVALDS Email: PJARYZ@GMAIL-COM		

Please leave your completed comment sheet at the sign-in table. If you would like to complete it at a later date, please send it to the YCPB, 2825 3rd Avenue North, 4th Floor, Billings, MT 59101 or take the online survey at BillingsLRTP.com While your comments are always welcome, they can be best utilized if received by May 29, 2018. Thank you!

4 Send to took @ Dowl

Focus Areas SILLINGS HEIGHT

Tell us your focus areas for the Long Range Transportation Plan. Check your top four (4) areas.

Check 4	Focus Area
	Roadways
V	Intersections
	Railroad
	Trucks/Freight
	Bus Transit
	Airport
V	Pedestrians
V	Bicycles

Other Comments: WAKABLE ACCES TO GROCOUT, MEAN
CHTOUTAINNESNE T HANDWONE/BLOG ETC
BAISED WALKWAYS & TOP & BOTTON OS
MAIN STREET FOR PEDESTRIAN & BIKE &
STROWER ETC. (MULTIFAMILY DUBLERYES HEED
FOOT ACCESS!

If you would like to receive project updates, please fill out the information below.

Name: ANK GUEU

Email: Nanvi Suayahoo.com

Please leave your completed comment sheet at the sign-in table. If you would like to complete it at a later date, please send it to the YCPB, 2825 3rd Avenue North, 4th Floor, Billings, MT 59101 or take the online survey at BillingsLRTP.com While your comments are always welcome, they can be best utilized if received by May 29, 2018. Thank you!

COMMENTS Billings Urban Area Long Range Transportation Plan Public Open House

May 2018

What zip code do you live in? 5905	
What modes of transportation do you use? (check all that apply)	8 BILLINGS
☑ Car/Truck/Motorcycle	
Bike	LONG RANGE TRA
Walk	
☐ Public Transportation	
Other:	

Goals

Prioritizing goals helps the MPO guide future project prioritization.

Diago rapid vour ton 7 transportation goals

Please rank your top 3 transportation goals.			
Rank Top 3 (1, 2, 3)	Goal		
	Safe, Efficient, Effective: Develop a transportation system that is safe, efficient, and effective		
	Functional Integrity: Optimize, preserve, and enhance the existing transportation system		
3	Prioritized Improvements: Identify and prioritize projects that mitigate deficiencies, maximize the use of existing facilities, and balance anticipated needs with available funding		
V	Environment: Develop a transportation system that protects the natural environment and promotes a healthy, sustainable		
	Multimodal: Create a transportation system that supports the practical and efficient use of all modes of transportation		
7	Economic Vitality: Ensure adequate transportation facilities to support the existing local economy and connect Billings to local, regional, and national commerce		
Comments: FAMILY ACCESS TO BUSINESS BY			

SILYCLES AND WALKABLE SAFE & CONTROLLED SIDBUACKS AND TOO CLOSE TO

COMMENTS Billings Urban Area Long Range Transportation Plan Public Open House

May 2018

zip code do you live in? 59101 modes of transportation do you use? (check all that apply) Car/Truck/Motorcycle Bike Walk Public Transportation	BILLINGS URBAN AREA LONG RANGE TRANSPORTATION PLAN
Other:	

Goals

Prioritizing goals helps the MPO guide future project prioritization.

Please rank your top 3 transportation goals.

Rank Top 3 (1, 2, 3)	Goal
3	Safe, Efficient, Effective: Develop a transportation system that is safe, efficient, and effective
	Functional Integrity: Optimize, preserve, and enhance the existing transportation system
	Prioritized Improvements: Identify and prioritize projects that mitigate deficiencies, maximize the use of existing facilities, and balance anticipated needs with available funding
	Environment: Develop a transportation system that protects the natural environment and promotes a healthy, sustainable
2	Multimodal: Create a transportation system that supports the practical and efficient use of all modes of transportation
1	Economic Vitality: Ensure adequate transportation facilities to support the existing local economy and connect Billings to local, regional, and national commerce

Comments:	Google M	aps or ,	App to W	elp w/ 1	ntt
Mahre	Sufer a	ecess fo	YOCF	(Tumble	weed)

Focus Areas

Tell us your focus areas for the Long Range Transportation Plan. Check your top four (4) areas.

Check 4	Focus Area
	Roadways
	Intersections
	Railroad
	Trucks/Freight
√	Bus Transit
	Airport
1	Pedestrians
✓	Bicycles
Other Comments: _	he Rounda bouts
Name: Dre	eive project updates, please fill out the information below.
Email:	
Please leave you	r completed comment sheet at the sign-in table. If you would

Please leave your completed comment sheet at the sign-in table. If you would like to complete it at a later date, please send it to the YCPB, 2825 3rd Avenue North, 4th Floor, Billings, MT 59101 or take the online survey at BillingsLRTP.com While your comments are always welcome, they can be best utilized if received by May 29, 2018. Thank you!

Appendix D Public Open House #1 Sign-In Sheet

	Requested Information	Voluntar	y Information
	Name Mailing Address E-Mail Address		
(ONRAN TMOESE Killy MI 59101 Strocketam@gol. com	☐ Male ☐ Female ☐ Disabled	☐ American Indian/Alaskan Native ☐ Asian/Pacific Inlander ☐ Black ☐ Hispanic ☐ White ☐ Other
*	THOM MATERIA BILLINGS ME thommadean & gmal. as		☐ American Indian/Alaskan Native ☐ Asian/Pacific Inlander ☐ Black ☐ Hispanic ☐ White ☐ Other
1	1922 immerman Pl. 1926 Cabrian Bill. Mgs, MT59106	☐ Male ☐ Female ☐ Disabled	American Indian/Alaskan Native Asian/Pacific Inlander Black Hispanic White Other
	Thery Lenhardt 3209 Rimmrock 59102 cherlenhardton	☐ Male ☐ Female ———— ☐ Disabled	American Indian/Alaskan Native Asian/Pacific Inlander Black Hispanic White Other
- Proposition	ED GULICK 3015 10th AVE No. MT 59101 edgulick 47@alumipomonage	Ø Male ☐ Female ☐ Disabled	☐ American Indian/Alaskan Native ☐ Asian/Pacific Inlander ☐ Black ☐ Hispanic ☐ White ☐ Other
_		☐ Male ☐ Female ☐ Disabled	☐ American Indian/Alaskan Native ☐ Asian/Pacific Inlander ☐ Black ☐ Hispanic ☐ White ☐ Other
		☐ Male ☐ Female ☐ Disabled	☐ American Indian/Alaskan Native ☐ Asian/Pacific Inlander ☐ Black ☐ Hispanic ☐ White ☐ Other

	Requested Information	Voluntar	y Information
Na	ne Mailing Address E-Mail Address		
\mathcal{L}	Matter Cla Planning	☐ Male ☐ Female	☐ American Indian/Alaskan Native ☐ Asian/Pacific Inlander ☐ Black ☐ Hispanic
	Mattro c/c Planning	☐ Disabled	☐ White ☐ Other
		☐ Male ☐ Female	☐ American Indian/Alaskan Native ☐ Asian/Pacific Inlander
10	esz Frech. 213 Sohason CA.	□ Disabled	☐ Black ☐ Hispanic ☐ White ☐ Other
		☐ Male ☐ Female	☐ American Indian/Alaskan Native ☐ Asjan/Pacific Inlander ☐ Black ☐ Hispanic
	MG CABREAR 1734 POLY DR 59100	☐ Disabled	☐ White ☐ Other
	one Lel 3725 Haruther Dr. Jehnso bigsky eda. org	☐ Male ☐ Female ☐ Disabled	☐ American Indian/Alaskan Native ☐ Asian/Pacific Inlander ☐ Black ☐ Hispanic ☐ White ☐ Other
(50	on HARPER Box 30635 59107.	✓ Male ☐ Female ———————————————————————————————————	☐ American Indian/Alaskan Native ☐ Asian/Pacific Inlander ☐ Black ☐ Hispanic ☐ White ☐ Other
		Male Female	☐ American Indian/Alaskan Native ☐ Asian/Pacific Inlander
1-6	TEN FREIVALPS 1022 NOBLEWOOD ON PJARYZE COMAIL CO	☐ Disabled	☐ Black ☐ Hispanic ☐ White ☐ Other
		☐ Male ☐ Female	☐ American Indian/Alaskan Native☐ Asian/Pacific Inlander
_		☐ Disabled	☐ Black ☐ Hispanic ☐ White ☐ Other

	Voluntary Information			
Name	Mailing Address	E-Mail Address		
Mke Elagk	44/1 Toyon Or Billing MT	mblackero. yellowstone, mt. gov	Male Female Disabled	☐ American Indian/Alaskan Native ☐ Asian/Pacific Inlander ☐ Black ☐ Hispanic ☐ White ☐ Other
Leo Barsan	1, 3314 Pipeston Drive	· Leoj 47@MSN, com	☐ Male ☐ Female ———————————————————————————————————	American Indian/Alaskan Native Asian/Pacific Inlander Black Hispanic White Other
-Bob Riel	126 Rolling Meadow Drive	Asrich Ognail.com	☐ Male ☐ Female — Disabled	American Indian/Alaskan Native Asian/Pacific Inlander Black Hispanic White Other
- Debra Hag	105 monual Rd Billing 1117		☐ Male ☐ Female ☐ Disabled	☐ American Indian/Alaskan Native ☐ Asian/Pacific Inlander ☐ Black ☐ Hispanic ☐ White ☐ Other
Denise	Doydoci. billings	•	☐ Male ☐ Female ☐ Disabled	☐ American Indian/Alaskan Native ☐ Asian/Pacific Inlander ☐ Black ☐ Hispanic ☐ White ☐ Other
HANK F	vuer y choo	~~~	☐ Male ☐ Female ☐ Disabled	☐ American Indian/Alaskan Native ☐ Asian/Pacific Inlander ☐ Black ☐ Hispanic ☐ White ☐ Other
Kathi W	Orteman 1505 Ave	e, D.	☐ Male ☐ Female ———— ☐ Disabled	☐ American Indian/Alaskan Native ☐ Asian/Pacific Inlander ☐ Black ☐ Hispanic ☐ White ☐ Other
			The state of the s	

	Requested Info	ormation	Voluntar	y Information
Name	Mailing Address	E-Mail Address		
DANNY CHORIK	ei 20 Marshall Arz	danny choriki@gmail	☐ Male ☐ Female ☐ Disabled	☐ American Indian/Alaskan Native ☐ Asian/Pacific Inlander ☐ Black ☐ Hispanic ☐ White ☑ Other
Jack M	947 N. 14th	jacknickels 550 gwwil.	☐ Male ☐ Female ————————————————————————————————————	☐ American Indian/Alaskan Native ☐ Asian/Pacific Inlander ☐ Black ☐ Hispanic ☐ White ☐ Other
Drew Johns	SON 1139 Quirella Dr.	ADJ1223@queil 10M	☐ Disabled	☐ American Indian/Alaskan Native ☐ Asian/Pacific Inlander ☐ Black ☐ Hispanic ☐ White ☐ Other
Jan Reh!	bers 4401 Huy 3	Janfore hiseigranch. com	☐ Male ☐ Female ☐ Disabled	☐ American Indian/Alaskan Native ☐ Asian/Pacific Inlander ☐ Black ☐ Hispanic ☐ White ☐ Other
7/05/	WALKER C	-10 PLNG.	☐ Male ☐ Female ☐ Disabled	☐ American Indian/Alaskan Native ☐ Asian/Pacific Inlander ☐ Black ☐ Hispanic ☐ White ☐ Other
-Mortica P	lecker (/c Planning	☐ Male ☐ Female ☐ Disabled	☐ American Indian/Alaskan Native ☐ Asian/Pacific Inlander ☐ Black ☐ Hispanic ☐ White ☐ Other
WYEGH	FRIDAY F	CSD	Male □ Female □ Disabled	☐ American Indian/Alaskan Native ☐ Asian/Pacific Inlander ☐ Black ☐ Hispanic ☐ White ☐ Other
	-			

Appendix E Detailed Map Comments from Online Survey

May 14th to May 29th 2018

File contains all data collected as of May-29-2018 17:10:26-UTC. Click the Refresh button in Data Center to download the latest dataset.

Latitude	Longitude	VisitId MarkerType	Comment
45.7742453	3 -108.5032665	3078676 Comment	Need more development south of tracks. Bike trails, maybe a protected pedestrian space with no car access.
			we need bus routes that run longer than the current route times (earlier morning, later evening). If we want to continue engaging an active workforce on lower
45.7812272	1 -108.5033481	3079084 Comment	paying wage, we will need to help provide transportation-especially with our extreme weather conditions
45.7829853	1 -108.5016929	3079094 Comment	train tracks over/under pass
45.7997505	5 -108.4672256	3079133 Comment	Utilize the river and make it part of our town
45.7813163	3 -108.5152913	3079631 Comment	I appreciate that this is now a two-lane right turn (for those driving north and turning onto 4th)
45.7700265	5 -108.522845	3079631 Comment	I find this intersection is particularly well-done (traffic flows well from all directions)
45.8059652	2 -108.4836113	3079656 Comment	Bike trails in Alkali Creek are great.
45.7990773	3 -108.5433499	3080043 Comment	
45.7698603	3 -108.6387349	3080161 Comment	Many west end intersections in the County are dangerous. Maybe controlled intersections are warranted.
45.7851573	3 -108.5037861	. 3080574 Comment	As it is now, if you take the bus from the west-end to the heights, chances are you'll have spend a half hour waiting around at the Downtown Transfer Center. It would be more convenient if the schedules were altered so the buses that go to the Downtown Transfer Center would arrive and depart at the same times.
45.8074014	4 -108.4634624	3081031 Comment	
45.8267754	4 -108.4078021	3082342 Comment	Ensure that new development in the Lockwood TEDD installs boulevard sidewalks.
45.7773069	9 -108.5164518	3082447 Comment	It's very difficult for cyclists to move east-west because Division forces all traffic onto Broadwater, which is a poor street for cycling.
45.7769954	4 -108.567917	3082452 Comment	we have very bad traffic lights system (Flow, Timing and duration)
45.8108957	7 -108.4964825	3082460 Comment	I can't think of anything else
45.8195729	9 -108.57788	3082463 Comment	find a way to make the proposed inner belt loop path shorter. Perhaps a straight shot from Highway 3 to Skyway drive. The proposed route west of rehberg ranch seems like it would take too long.
45.7659832	2 -108.5968667	3082461 Comment	It is not necessary to widen the 32nd Street Corridor. People need to utilize the Shiloh Road corridor or other north-south corridors of they think 32nd Street West is too "congested" Millions was spent on Shiloh, and past improvements to 32nd Street West, let's not throw it away to address a few complaints.
45.7611034	4 -108.5458817	3082496 Comment	
45.7835838	3 -108.6005559	3082496 Comment	
45.7691566	5 -108.6170139	3082496 Comment	too many accidents at the circles, need to add signage on how to use them, or remove and replace with signals.

45.8222371 -108.5	580085	3082504 Comment	I have lived in many parts of the country as well as in Europe. In most I was able to organize my life so that I could bus, bike or walk to work and travel regionally by train. Unfortunately, none of those things are practical for me here so I am almost completely reliant on my car. And, it is disappointing to me that it turns out that, in my opinion, Billings has the worst drivers I've ever encountered. I have never seen more people that are completely indifferent to how their actions affect others and never even knew some of the ways in which Billings drivers suck even existed. We need focused police action on dangerous and even stupid and annoying driving habits and a focused public education on getting people to respect others and act like they live in a community. I don't know if world peace would follow but it would be a nice change of pace from the current situation.
45.8265753 -108.5	537142	3082939 Comment	Finish connecting to Airport rd.
45.7650571 -108.57	764525	3082939 Comment	We live in the heights and totally avoid the westend on the weekends because of too much traffic.
45.7764304 -108.50	008847	3082945 Comment	LOVE the bike lanes down to South Park!
45.7828354 -108.5	526076	3082945 Comment	LOVE the bike lanes on Lewis!
45.8026145 -108.52	251533	3082967 Comment	My interests lie in at least one pedestrian/bike trail designated at either Airport Road or Zimmerman trail. Pedestrians and cyclists need a safe way connect to the trail system.
45.769679 -108.63	383879	3082975 Comment	The new 4-way stop planned here shortly is an indicator of the need to plan for additional road and pedistrian/bike improvements in this areaparticularly with Ben Steel Middle School.
45.7800843 -108.5	507378	3082975 Comment	Traffic light here gives unnecessary time in the morning to southbound traffic on N 30th.
45.7856323 -108.49	983658	3082975 Comment	On street parking on 1st Ave N (and other high traffic streets in this general area) near intersections blocks vision of drivers trying to turn onto such streetsvery unsafe.
45.7649402 -108.55	592591	3083041 Comment	Improve the view on the interstate as you drive by Billings, the oil refineries look horrible and I've heard people who drive by Billings on how horrible it looks. Include the river into our city somehow
45.800221 -108.47		3083089 Comment	Use Revenue from Enforcing Red Light offenders and Cell phone use while driving tickets to go towards funding some of your projects.
45.7975355 -108.45		3083213 Comment	Lots of dangerous situations occur near the exit/entrance ramps.
45.7681088 -108.62		3083259 Comment	I get frustrated that we spend millions of dollars improving west end arterials to make it more convenient for people who live outside the city and do not pay arterial fees and city taxes to commute into town.
			·
45.7769691 -108.62		3083373 Comment	More connected bike trails and keep them off the roadsmost of our bike lanes on the roads are very unsafe. Road condition is terrible in town, so much repair and maintenance needs to be done, especially from winter. There are potholes so large around town you could
45.7844515 -108.62	252156	3083373 Comment	lose your entire vehicle.
45.7896436 -108.62	247221	3083373 Comment	Access at dead-end of 43rd Street west just North of Waterford Drive to bike/walking path across the ditch.
45.782153 -108.50	057587	3083689 Comment	change most one wayvstreets to two way
45.7579131 -108.58	887797	3083768 Comment	I think the winter plowing on "side streets" was fine this year. I drive an SUV so I would be fine without it. Need basic service businesses to serve residential areas like this one so transportation needs are reduced. This may be an opportunity also, especially in certain
45.7443044 -108.55	595714	3084771 Comment	areas.
45.7558036 -108.58	842048	3084771 Comment	Automobiles travel far too fast on the big thoroughfares like King, Laurel Frontage Road, even Shiloh sometimes. The roundabouts on Shiloh have been very effective at allowing a thoroughfare without lights and periodic speed checking.

		I don't understand why we rely on typical busses in Billings instead of passenger vans. I generally see buses carrying very few passengers and I often wonder if we
		couldn't get more bus service for our funding if we switched to smaller vehicles like vans. I know this leaves open the question of servicing wheelchairs. I'm not
		sure that I know the exact answer to that concern, but I would raise the idea that we might be able to improve our overall bus service by looking at smaller vehicles
45.7852196 -108.503578	3086153 Comment	making more frequent trips rather than large buses getting limited use.
45.7759216 -108.5399162	3088735 Comment	
45.8719803 -108.4496223	3088930 Comment	Need a fundingv structure that shares responsibility for safe roads to schools
45.7427171 -108.555752	3088735 Comment	Improved pedestrian infrastructure (no sidewalks on arterials)
45.7479581 -108.556224	3088735 Comment	Interchange improvements
45.7625703 -108.5970151	3088735 Comment	EBR at Monad & 32nd
+3.7023703 100.3370131	3000733 COMMENT	EBN dt Monda & 3211d
45.7553844 -108.5967576	3088735 Comment	Adaptive signal timing
45.7932777 -108.4182484	3088735 Comment	Right turn lane or roundabout for traffic calming
45.7532777 -108.4182484	3088733 Comment	Night turn lane of roundabout for traffic callfilling
45.7842157 -108.6177833	3088735 Comment	Pedestrian Crossing @ roundabout needs signal - badly needed! (love the roundabouts :))
4F 700C200 400 C040C47	2000725 Commont	Disht turn land at hattam of Zinamanman Trail
45.7986389 -108.6018617	3088735 Comment	Right turn lane at bottom of Zimmerman Trail
45.8101269 -108.5983855	3088735 Comment	Inner Belt Loop from Skywalk to Zimmerman
45.7841259 -108.638683	3088735 Comment	Grand Ave between Shiloh & 56th - 3 schools - need wider road for/with turning lanes - bike/walking path
45.7769521 -108.5969626	3088735 Comment	Add lanes to 32nd St. W
		There seems to be a lot of backup of people turning left here. So much so that the cars on the overpass get stopped. Since people don't slow down to 35mph on
45.7700414 -108.5282066	3089848 Comment	the overpass as they should, this can be kind of scary when the traffic stops all of the sudden. The entries to the city are dismal. If I were driving by, there is nothing that would entice me to stay in Billings and explore the area. Would like more attractive
45.7667245 -108.4884642	3089899 Comment	gateways to our community.
45.7693441 -108.6595127	3090050 Comment	put in a stop light. No more round abouts
45.7839872 -108.4983668	3090089 Comment	pedestrians on MT ave are an issue. Cars have a hard time seeing people wanting to cross, etc. also have seen lots of speeding vehicles in this area.
		, and the state of
45.8347926 -108.4773804 O	pen House N Comment	Phoebe Lane - no pavement
45.8306064 -108.4710719 O	nen House Momment	Main St - Slow traffic cleanup, main st - improve business climate
15.0500007 100.4710715	pen nouse i comment	
45.8246991 -108.4770749 O	pen House N Comment	Lake Elmo water sewer development
AE 9267029 109 4726202 0	Inon House & Commant	Signay Land naving woods large housing development, west lake almo
45.8267028 -108.4736202 O	pen nouse i Comment	Sioux Lane paving weeds large housing development, west lake elmo
45.7881123 -108.515055 <mark>O</mark>	pen House N Comment	Trolley from downtown to MSUB - rezone NC 32nd

45.7444639 -108.5967658 Open Ho	use N Comment	Upgrade to road on 32nd @ King to Gabel and 32nd
45.74081 -108.606808 Open Ho	use NComment	Congestion backs up traffic coming off interstate @ rush "minute"
45.8000351 -108.4541152 Open Ho	use N Comment	trail/walkway for pedestrian safety along Metra Park and beautification connection to 190
45.7901609 -108.5279296 Open Ho	use N Comment	Needs improved sidewalks
45.7938163 -108.4164245 Open Ho	use N Comment	Roundabout @ So Johnson and Hwy 87 (slow down north to sb on 87)
15/7552155 155/112/12/12 15 6/20/11/15	use i comment	neumanout e se seminar una una con est de con est
45.7996808 -108.4349854 Open Ho	use N Comment	Picoco - remove congestion via?
45.7985139 -108.4321959 Open Ho	use N Comment	Hillner - remove triangle
45.7989328 -108.4375817 Open Ho	usa Mammant	remove left turns into school
43.7363326 -106.4373617 Open no	use i comment	Terriove left turns into school
45.7869936 -108.4548552 Open Ho	use N Comment	Plan Basline Rd to I90 (Grand Ave of Lockwood)
45.7963297 -108.4611637 Open Ho	use N Comment	Trail over yellowstone (off roadway)
45.805784 -108.475712 Open Ho	use N Comment	Elevated foot and bike crossing for walkable improved access to grocery/health/entertainment from housing developments
45.8227138 -108.4709484 Open Ho	use N Comment	Elevated foot and bike crossing for walkable improved access to grocery/health/entertainment from housing developments
45.8130232 -108.4070904 Open Ho	use N Comment	Move Becraft to Johnson off old Hardin Rd. Remove all angle intersections (safety)
45.7623889 -108.4944231 Open Ho	use N Comment	Safe walkway/path for pedestrians to access the YCDF
45.82096 -108.3943721 Open Ho	use N Comment	Old Hardin pedestrian pathway
		Underpass under Shiloh between Shiloh crossing and mt sapphire
45.7522194 -108.617446 Open Ho	use i Comment	Onder pass under Simon between Simon crossing and mit sapprine
45.7925403 -108.4977551 Open Ho	use N Comment	Peds dont use crosswalk
45.7906851 -108.4904166 Open Ho	use N Comment	Improved ped experience through traffic calming
45.7466793 -108.5356494 Open Ho	use N Comment	S Billings Blvd bike/pedestrian to the river park
45.8049271 -108.616459 Open Ho	use N Comment	Traffic connect from Rims/Hwy 3 to Shiloh
45.785897 -108.4761258 Open Ho	use N Comment	Pedestrian bridge connecting four dances and Coulson Park
45.8024141 -108.4867688 Open Ho	use N Comment	Connect Heights and Downtown with a tunnel and name it after Willard Frazer
45.7635673 -108.5422583 Open Ho	use N Comment	Intersection needs to be improved - Moore/Monad/Laurel/RR Bottleneck

45 7225577 400 6020004 6	II 	
45.7335577 -108.6038891	open House N Comment	One overpass - needs more lanes, at least 2 lanes each direction with separate right turn lanes
4F 7FF1427 109 6F9602 6	Onen Heuse A Comment	Needs to keep King Ave traffic flowing 60 mph. for long commuters
45.7551437 -108.658692	Open House N Comment	Needs to keep King Ave traffic flowing 60 mph. for long commuters Overpasses across King, not roundabouts to keep traffic speed going on King to Keep long work travelers from having to slow and waste gas. They want to keep
45.7553234 -108.6905352	Onen House Momment	traveling 60 mph from out west into Billings on King.
43.7333234 -108.0303332	open nouse i comment	travening of high from our west into binings on king.
45.7552643 -108.6347087	Onen House MComment	Traffic concerns on King Aves W too slow. Keep it flowing 60 mph.
	Commone	More pedestrian only places, less cars. More walkability and channels to bike into downtown. More plant life, roof top gardens, and store fronts facing walkways
		so people can see inside. Maybe even more sky walkways for when it gets cold to keep pedestrians safe and motivated to show downtown and be downtown all
45.7820273 -108.5082447	3078676 Need	year long.
45.8027342 -108.5106479	3078787 Need	Need to connect the Heights to downtown, probably with a tunnel.
45.8079325 -108.6269688	3078787 Need	We need another way to get down off the Rim connecting to the West End without seriously impacting residential neighborhoods.
45.7817849 -108.5036518	3078787 Need	A major urban center does not have a train track dividing its core downtown area in half.
45.799385 -108.4756006	3078787 Need	A fly over connecting Bench and 6th Ave would alleviate a lot of downtown/ Heights traffic.
45.8396742 -108.4016564	3078787 Need	Connect Lockwood to Johnson Lane at the northern end.
45 7051246 100 4570027	2070004 Nood	
45.7951346 -108.4570037	3079084 Need	an additional stop for the city bus transportation across the johnson lane bridge
45.7914242 -108.6112415	3079085 Need	make 38th St go all the way through
43.7914242 -108.0112413	3079083 Need	make 36th 3t go all the way through
45.7988448 -108.6527192	3079085 Need	a light and a turn lane for those turning left onto 54th from Rimrock Rd
100,000,110	3073003 11000	This whole area is a cluster. Traffic coming from so many directions and everyone going 55 MPH and only one lane going each way. Also, the curve is terrible in bad
45.7992038 -108.6713659	3079085 Need	weather
		the sidewalks seem to be the first to be neglected when it comes to maintenance. In order to promote other modes of transportation, we need to be able to
45.7893672 -108.5121029	3079084 Need	provide accessible walkways
45.8126545 -108.4140763	3079119 Need	better planned lights/flow during busy times
45.8139645 -108.4139905	3079119 Need	better planned lights for less sitting
45.7942968 -108.494569	3079094 Need	more traffic calming measures and more greenscapre
45.8361122 -108.4623253	3079128 Need	City bus to run on the St. Andrews/Lake Hills side of wicks. Schools are to far for kids to walk, yet not far enough for school buses.
	2070004 N	
	3079094 Need	more traffic calming measures and greenscape
45.7910651 -108.4956848		
	2070122 Nood	Rike route to and from the Pims
45.7910651 -108.4956848 45.8011866 -108.5270857	3079133 Need	Bike route to and from the Rims
45.8011866 -108.5270857		
	3079133 Need 3079128 Need	Bike route to and from the Rims We need to figure out why it is so expensive to fly out of Billings, yet Cody, Wyoming is much cheaper.
45.8011866 -108.5270857		

45 7710125 109 6200404	2070140 Nood	
45.7710125 -108.6209404	3079140 Need	
45.7413564 -108.5351068	3079076 Need	Turn lanes
45.7166475 -108.5013051	3079076 Need	Streetlights in Briarwood neighborhood to increase safety!
45.8038139 -108.5378583	3079178 Need	More affordable flights to compete with Bozeman
45.7831283 -108.5070548	3079278 Need	Public transit downtown to other parts of town. Current bus transit is a joke.
4F 792702 109 F60F026	2070F00 Nood	
45.783702 -108.5605036	3079588 Need	Turn lanes
45.7858902 -108.5073492	3079588 Need	Downtown area needs better pedestrian management
45.768237 -108.5300733	3079631 Need	Difficult for pedestrian traffic to pass through this intersection and/or the underpass
45.7693909 -108.5305212	3079631 Need	Traffic commonly backs up here during peak traffic hours (usually packed with vehicles traveling north to south)
45.8126513 -108.4139869	3079649 Need	The functionality of this area(Johnson Lane-Old Hardin Rod intersection and the ramps on and off of I-90) needs a lot of work. The light before the interstate backs up into the Old Hardin Rd -Johnson Lane interchange and often has traffic backed up well beyond Saddle Lane. Hundreds of cars are stopped for a minute at a time everytime a single car wants to turn north off of the east bound I-90 exit ramp. The light at the east bound exit ramp has really exacerbated an already problematic and congested intersection. I know there is work planned here in conjunction with the bypass, but in mean time something needs to be done with light timing and adding a longer RH turn lane from Old Hardin east of Johnson Lane for those turning north onto Johnson Lane.
45.7840585 -108.5279318	3079649 Need	
45.7985551 -108.4588225	3079649 Need	
45.7964532 -108.4699536	3079649 Need	This bridge is especially problematic in the winter given both a transverse and longitudinal slope. MUCH more attention needs to be paid to keeping this bridge deiced and sanded. It is very hazardous and prone to accidents.
45.811948 -108.598796	3079656 Need	Bypass for the height. Connect into new Zimmerman Trail Roundabout.
45.9264554 -108.8557731	3079693 Need	
45.7974684 -108.6584055	3079693 Need	lower speed limit west of 54th street. The current limit hasn't been lowered to reflect all the new construction going on. There is no shoulder on the road and bikers and runners are at great risk.
45.7798126 -108.5109817	3079725 Need	Bike friendly roadways
45.7962716 -108.556472	3079725 Need	More bus routes from MSUB and Rocky to downtown Billings
45.8184088 -108.5756218	3079878 Need	Finish Inner Belt Loop from Skyway Drive to Zimmerman Trail. Connect the Heights to the West End.
45.7843019 -108.6290085	3079878 Need	Grand West of Shilo needs improvements given all the schools on this stretch. Bike and walking paths. Left and Right Turn lanes into schools.
45.7935188 -108.600856	3079878 Need	Expand Zimmerman Trail to better handle volume.

45.834756 -108.4535959	3079878 Need	Bike and Walking bath needed along Barrett Rd for Student safety.
45.654750 106.4555555	3073070 NCCU	There is a need to define a preferred alignment fro a connection from Hwy 3 to Molt Road. There was a great one, but the developer of Ironwood killed it. This
45.8238437 -108.6467962	3079941 Need	needs to be a community project to provide an alternate route to N 27th and Zimmerman.
		The intersection of Lewis & 8th St W needs some help. The current two-way stop is not ideal, plus the site distances are limited to the north. And the odd angle
45.7809201 -108.53581	3079941 Need	makes for a potentially dangerous situation. A roundabout might work (or not with the grade) but something to slow down traffic and improve sight distance.
		Slow down traffic on Montana east of 27th Street. If you are a pedestrian and try to use the crosswalks good luck. Most vehicles do not stop for you. Do a road
45.7831426 -108.5008125	3079941 Need	diet and reduce to two thru lanes.
45 7040446 400 5270220	2000422 Novel	
45.7949446 -108.5279228	3080132 Need	Improve this intersectionpossibly a roundabout.
45.8025182 -108.5952709	3080132 Need	Separate Bike/Ped Facility alongside Zimmerman Trail.
+5.0025102 100.5552705	3000132 NCCu	Separate bike/rea racinty alongside zimmerman fram.
45.7729283 -108.5969936	3080151 Need	Improve 32nd Street Corridor to 5-lanes
45.8068028 -108.6001693	3080151 Need	Complete "inner belt loop" from Wicks to Zimmerman.
45.8034917 -108.4344878	3080159 Need	
45 705 407 400 404 570 5	2020464 N	Pillianda a Parton Const. a Variance Pala Farehardi to del la confidencia de la confidencia del la confidenc
45.795407 -108.4916736	3080161 Need	Billings' own Daytona Speedway. You can see Dale Earnhardt Jr. driving most days of the week.
45.7936715 -108.4856225	3080161 Need	Area in general needs more pedestrian facilities.
+3.7330713 100.4030223	3000101 Need	74 cu il general necus more pedestrian identics.
45.7833717 -108.5072391	3080201 Need	Two way streets in downtown that explicitly accommodate bikes. Downtown has the highest concentration of jobs and services and needs to be accessible to all.
45.8004639 -108.5286362	3080201 Need	For both commuting and tourism, a trail along 27th for bikes and peds is really needed.
45.7936777 -108.5243281	3080201 Need	Bike lane connecting Poly to N 30th.
45 7050053 400 5366500	2000204 Naad	
45.7859853 -108.5266599	3080201 Need	Pave trail here as a part of bike boulevard system.
45.7685531 -108.5289945	3080201 Need	Underpass and intersections need to safely accommodate bicyclists.
2000200010		,
45.7894392 -108.4984568	3080574 Need	
45.804922 -108.5970555	3080574 Need	
	0000000	
45.744455 -108.5564187	3080682 Need	Side walks and/or bike lane
45.8193659 -108.3916008	3080764 Need	bus and safe bike and walk ways
45.0133033 -100.3310008	3000704 Need	bus and sale bike and walk ways
45.7698598 -108.5805354	3080907 Need	Central is an absolutely disaster, as are many of our roads right now. The amount of pot holes is completely unacceptable.
		traffic backs up to Yellowstone bridge at certain times events and 5pm
45.793999 -108.4813661	3081031 Need	
45.8000916 -108.4794283	3081031 Need	speed limit should be 25mph crest of the street makes it hard to see on coming from left at stop sign and right comes down hill fast

45.7840573 -108.5779542	3081049 Need	This route is very difficult - Several stop light intersections with no designated turn lanes. Did not get plowed during heavy snow fall.
45.8057631 -108.4757404	3081154 Need	Safer intersection
45.7841823 -108.600444	3081154 Need	Roundabouts throughout 32nd St at Grand, Central, Broadwater, King, etc.
45.7826504 -108.5044993	3081154 Need	This intersection desperately needs a left turn arrow for westbound traffic heading north on 27th st.
45.7498279 -108.5564489	3082342 Need	Convert to a red or green left turn arrow from the existing turn arrow and green light. Many accidents occur here.
45.7499476 -108.5761041	3082342 Need	Evaluate this intersection for a controlled intersection.
45.7451448 -108.5457079	3082342 Need	Extend Songbird to Midland Road
AF 90A2F4A 409 A22700	2002242 Nood	Duild sidewalk along Old Hardin Dood
45.8043514 -108.433799	3082342 Need	Build sidewalk along Old Hardin Road
45.8006416 -108.4344427	3082342 Need	Improve Piccolo Ln
45.7623906 -108.5076439	3082451 Need	
45.7833549 -108.5059278	3082446 Need	Need to get rid of the angle parking west of Park Two parking garage it's super hard to see cars coming down 2nd Avenue when trying to pull out of the garage. Put the angle parking across the street and put the curbline parking on the north side of the street to make it easier to see down the street when pulling out of the
45 0442444 400 5257062	2002454 Nand	
45.8442444 -108.5357963	3082451 Need	
45.770165 -108.5216454	3082451 Need	
45.7635051 -108.4784337	3082443 Need	Continue Bike Path
45.7554443 -108.5970794	3082456 Need	Better flow on 32nd from Zimmerman to Gable.
45.8346942 -108.4618217	3082443 Need	Improvements needed to improve safety of people walking in the area. Side walks should be continued the full length of Barrett RD.
45.7771152 -108.6062833	3082452 Need	we need 2 line street.
45.8351554 -108.4595787	3082460 Need	more bus routes/more frequent trips to the Heights
45.8011186 -108.5974675	3082461 Need	Pedestrian/Bicycle access from Highway 3 to Rimrock Road is needed along Zimmerman Trail.
45.8309992 -108.5294019	3082462 Need	Trail
45.7698165 -108.6025963	3082452 Need	2 line street.
45.8451917 -108.4275412	3082443 Need	Do not ruin this park by running a road through it!
45.7841616 -108.6325207	3082456 Need	Work with County to Build Grand and Central to at least 56th. Condemn property if necessary.

45.7856911 -108.5041043	3082460 Need	need last bus to leave later to the Heights in the evenings from downtown, or additional runs from downtown around quitting time
45 0022004 400 5465004	20024C2 No	Tunil off the Directo to town
45.8023801 -108.5465991	3082462 Need	Trail off the Rims to town
45.8042899 -108.5661804	3082463 Need	Bike Trail from Airport to Zimmerman
45.8026145 -108.4788906	3082472 Need	heights to downtown rail, would cut down on metra area congestion
45.7946911 -108.4850619	3082472 Need	Major road reconstruction
		This subdivision is a bane on the community, there needs to be something done about this mistake. It has tarnished the schools and the general well being of a
45.8231164 -108.4400718	3082472 Need	previously wonderful area.
46.0218199 -108.5035061	3082474 Need	
40.0216199 -106.3053001	3082474 Neeu	
45.7896886 -108.4862935	3082487 Need	need a better way to handle the problems with trains and traffic around this intersection. Major problems with traffic back up during peak hours.
		24th - Trees along road to cool environment and calm people down. More right turn lanes to speed traffic through intersections. Cameras at intersections to stop
		people from running red lights. Education to get people to drive better. Driving 50 on 24th is not ok. Driving 10 on 24th is not ok. Failing to use turn signals is not
		ok. Getting engrossed in your phone and failing to notice that the light has changed is not ok. Some of us have places we have to go and we are unfortunately
45.7810696 -108.5303032	3082504 Need	stuck with getting from place to place by motor vehicle so we need to make it possible for that to happen.
45.7855182 -108.5083489	3082880 Need	
45.8036515 -108.5381077	3082880 Need	
45.7669711 -108.5968362	3082939 Need	Should of made it wider from the start. Needs to be widened.
45.7872946 -108.5013782	3082945 Need	light-controlled cross walks on these main thouroughfares through Billings. Montana Avenue, 4th Avenue North, 6th Avenue North are all nighmares for pedestrians and/or bicycle riders to navigate.
45.7740377 -108.576195	3082939 Need	Needs to be widened.
45.7846311 -108.6047827	3082945 Need	Maybe this has been completed already - I haven't been out this far on bike/foot lately, but there was not a connecting pedestrian walkway between Zimmerman & Shiloh on Grand. Stressful when you're trying to walk/run/bike with the drag racers
	30020 10 11000	Traffic traveling north south are stopped at nearly every intersection. Sometimes for long periods of time and no traffic what so ever in site. Are there more ways
		to trip the lighting to change the light? Early/late hours especially. Perhaps making most of these streets change to flashing red light to stop and go instead of
45.7767596 -108.5538208	3082967 Need	wasting gas.
45.7984857 -108.6528265	3083052 Need	Stoplight, roundabout
45.7985156 -108.6736833	3083052 Need	Stoplight, round a bout
45.7841522 -108.6344587	3083052 Need	Widen Grand from Shiloh to 56th
45.7769093 -108.6113488	3083052 Need	widen Broadwater from Shiloh to 30th. Increase speed limit to 45.
45.7698151 -108.6066925	3083052 Need	Widen Central from Shiloh to 32nd. Round a bout at City College.

45.7671314 -108.6514762	3083079 Need	
45.7752696 -108.5013071	3083041 Need	Improve the south side due to crime, poverty, etc.
45.7892098 -108.4994041	3083089 Need	Better turning lanes, turn signals
45.7692096 -106.4994041	3083083 Need	Detter turning lanes, turn signals
45.774844 -108.5230934	3083089 Need	Better traffic flow in Monad road area for morning and evening commute
		The intersection of Becraft and Old Hardin Rd and Johnson Lane is congested with Morning traffic and Semi's. There is limited ways to get on to I-90 if you live East
		of Johnson Lane. Suggest an entrance ramp be built somewhere near Dickie Rd. This would allow another option to get out of Lockwood. With the new road to the Heights and the New High School being built Lockwood should expect to see growth. Looking at the new building going on that growth is going to happen East
45.8240315 -108.3864938	3083094 Need	of Johnson Lane adding to the problem.
45.8117664 -108.4139252	3083094 Need	This intersection needs a round about that would join Becraft.
4E 0120E27 100 412E00	2002004 Nood	Congested area. Vehicles as through local business to avoid this area
45.8130527 -108.412509	3083094 Need	Congested area. Vehicles go through local business to avoid this area.
45.797648 -108.4860145	3083156 Need	Need for a safe and environmentally and user friendly path of connectivity between the heights and downtown for bicyclists and pedestrians.
45.751969 -108.6140398	3083156 Need	Need for public transportation that allows for residents of the heights to see movies on the west end with show times after 1:00 pm or 3:00 pm.
45.7748178 -108.506842	3083156 Need	Need for residents that may not own a car to have public transportation available past 8:00 pm and on Sundays.
45.7740170 100.500042	3003130 NCCu	Need for residents that may not own a car to have public transportation available past 6.00 pm and on sandays.
45.8251081 -108.4568321	3083178 Need	commercial, retail planning and development
		Intersection and traffic is a nightmare. The lit behind Casey's Corner is for sale. Please purchase this and create a cut across road for those needing to travel
45.8121718 -108.4140063	3083199 Need	between Becraft and Johnson Ln. This cut across would alleviate people cutting thru the parking lot. This light people to be better timed. There are down when only 2 or 4 cars coming out of Laskwood can get through the light while it remains green for a long time.
		This light needs to be better timed. There are days when only 3 or 4 cars coming out of Lockwood can get through the light while it remains green for a long time for cars coming off I90 when no one is actually there. Morning rush hour traffic gets backed up all the way to the intersection at Old Hardin/Hwy 87E when the
45.7959855 -108.4560262	3083199 Need	roads are bad. Please put in better traffic light sensors.
45 7056042 400 4420774	2002400 Named	Johnson Lane has GOT to be widened. It is scary driving that close to the edge when the roads are icy. Plus adding in future high school traffic, it needs to have a
45.7956943 -108.4138771	3083199 Need	shoulder on both sides with a middle turn lane near Ford Road and better reconfiguration at Hwy 87E.
45.812397 -108.4078441	3083199 Need	Had a broken pipe sink hole here a couple years ago. There are spots where the road feels like it is dipping again. Please re-level low areas.
45.8281984 -108.4191223	3083213 Need	Connecting Lockwood and the Heights would allow decreased traffic jams in and out of the heights.
45 7455622 100 576000	20020E6 Nood	Overpass over I-90 on 24th street south of Jake's would alleviate a lot of traffic on both the King Ave exit and the Zoo Drive exit.
45.7455622 -108.576008	3083056 Need	Over pass over 1-30 on 24th street south of Jake's would alleviate a lot of traffic off both the King Ave exit and the 200 brive exit.
		Better north and south flow of traffic on 32nd street west from Gable Rd all the way to Zimmerman. It should be 2 lanes each direction like 24th and better timing
45.7706329 -108.5967147	3083056 Need	of lights. Morning and evening commuter traffic on this road gets congested. I suggest widening the road to accommodate more traffic.
4F 02004FF 400 F72407	20020EC N	Composton road from Dahlang Danah an Zimmannan ta Clausay Drive in the height. Cathing to Clause High from Dilling Mark Endia difficult
45.8289155 -108.573197	3083056 Need	Connector road from Rehberg Ranch or Zimmerman to Skyway Drive in the heights. Getting to Skyline High from Billings West End is difficult.
45.7847807 -108.5052621	3083259 Need	Convert one-ways downtown back to two-ways
45./84/80/ -108.5052621	3083259 Need	Convert one-ways downtown back to two-ways

45.7988202 -108.5904447	3083275 Need	Traffic Light
45.7988884 -108.6018671	3083275 Need	Need a traffic light turn arrow for a left hand turn onto Rimrock from Zimmerman .
43.7966864 -108.0016071	3083273 Neeu	Need a traine light turn arrow for a left hand turn onto kinnock from zimmerman.
45.7871449 -108.4907138	3083259 Need	We need a real bike ped connection between downtown and the river. The bike lane on South 26th is a joke.
45.7820273 -108.697158	3083361 Need	Planning to address the extensive growth and additional traffic on westend roads which are generally build to County standards.
45 7000000 400 000040	2002272 No d	Detter interception from delicit
45.7960023 -108.602213	3083373 Need	Better intersection/round about
45.7815185 -108.6009255	3083373 Need	Better intersection/round about
45.7738562 -108.5984364	3083373 Need	Better intersection/round about
45.766552 -108.5969773	3083373 Need	Better intersection/round about
45.7829707 -108.5030159	3083474 Need	Move railroad tracks downtown or dig them down so 27th can have a bridge over them.
45.7681243 -108.5596676	3083474 Need	
45.7491094 -108.5505567	3083522 Need	This entry is important and we need to invest in it.
45.8448423 -108.4255039	3083539 Need	Eastern access into/out of Billings Heights
45.8193659 -108.4708225	3083539 Need	Access over main street for pedestrian crossings Safety concerns
45.8002167 -108.5962017	3083567 Need	
45.7975638 -108.6728674	3083567 Need	improve intersection of Rimrock and 62nd
45.7773333 -108.5682587	3083587 Need	More frequent buses and longer run times
45.8355625 -108.4432892	3083587 Need	More buses in the heights
45.7431758 -108.6723821	3083587 Need	Need to include Laurel
45.7933452 -108.6253637	3083689 Need	an interconnected network of streets should be required for all new developments on the edges of town (west end, heights, south of river etc,
45.7797826 -108.5153042	3083710 Need	make crossing Division St. safe for pedestrians and bicycles.
45.7994336 -108.4817809	3083710 Need	Need to create a safe route for pedestrians and bicycles from the Heights to downtown.
45.8008248 -108.5298588	3083710 Need	Need to create a safe route for pedestrians and bicycles up N. 27th St. to the Rims.
45.923112 -108.8001548	3083768 Need	

4F 7FF4422 100 F0CC20C	20027C0 Nood	Deads peed working Assistant actively methods also get assessment and active ac
45.7554432 -108.5066206	3083768 Need	Roads need repair. Awful pothole almost swallowed my car.
45.7557426 -108.5435064	3083768 Need	Better parking situation
45.7557420 100.5455004	3003700 Need	Detter parking steadton
45.8012084 -108.4799976	3084183 Need	more than 1 main roadway into the Heights. Rush hour can be chaotic and time consuming due to a bottle neck at Main St and Airport Rd
45.7772834 -108.5153277	3084183 Need	better markings for roadway
45.7977029 -108.4814605	3084421 Need	Safe bike rransitio. To 3rd ave
45.8043288 -108.482098	3084421 Need	Connect heratige trial to rims trail
45 7670727 400 5474000	2004470 No. d	
45.7670737 -108.5474908	3084479 Need	very confusing, dilapidated and wasteful road.
45 7414869 -108 5351204	308//79 Nood	You need a southhound left turn lane here very hadly
43.7414003 100.3331204	3004473 NCCU	Tou need a southbound left turn lane here very badry.
45.717806 -108.5147356	3084479 Need	This entire road from Midland to Briarwood would greatly benefit by being two lanes north and south.
45.7404708 -108.5493576	3084771 Need	Need a way for safe, non-motorized travel to the other side of the interstate.
45.8119959 -108.5619575	3084964 Need	
45.8103451 -108.4106377	3085384 Need	Sidewalks, bike accessibility, street lights
45.8010588 -108.598/102	308545 / Need	Need a wider road on Zimmerman Trail 4-lane preferred.
4E 70E6122 109 491226	2005457 Nood	Widen Experition Drive to accommodate one more lane of traffic on each side
45.7930133 -108.481320	5065457 Neeu	widen exposition brive to accommodate one more lane of traffic on each side.
45.7628767 -108.5770549	3085697 Need	Congested
1317 0207 07 1201377 03 13	3003037 11000	on-georeu
45.753435 -108.596709	3085697 Need	Congested
45.9274107 -108.73973	3085839 Need	
45.7830103 -108.5304166	3085839 Need	Increased bus transportation connecting different business centers around town.
/5 7871125 -108 5087700	3086153 Nood	
43.7071123 -100.3007703	3000133 Mced	anyone 3 me setter. La love to see this intersection redeveloped to be a less gritty, hopeless feeling place.
		It would be nice to have a median on 27th. Pedestrians cross mid-block in this area and a median would help avoid car-pedestrian collisions. I know they should be
45.7840002 -108.505917	3086153 Need	
45.7710125 -108.5680687	3086177 Need	Short half hourly bus from West Park Promonade to down town and also one from there to Shilo.
45.7670737 -108.5474908 45.7414869 -108.5351204 45.717806 -108.5147356 45.8119959 -108.5619575 45.8103451 -108.4106377 45.7956133 -108.5987102 45.7628767 -108.5770549 45.9274107 -108.596709 45.7830103 -108.5304166 45.7871125 -108.5087709 45.7840002 -108.505917	3084479 Need 3084479 Need 3084479 Need 3084771 Need 3084964 Need 3085384 Need 3085457 Need 3085697 Need 3085697 Need 3085839 Need 3085839 Need 3086153 Need	very confusing, dilapidated and wasteful road. You need a southbound left turn lane here very badly. This entire road from Midland to Briarwood would greatly benefit by being two lanes north and south. Need a way for safe, non-motorized travel to the other side of the interstate. Sidewalks, bike accessibility, street lights Need a wider road on Zimmerman Trail 4-lane preferred. Widen Exposition Drive to accommodate one more lane of traffic on each side. Congested Congested Increased bus transportation connecting different business centers around town. It is not strictly a transportation need, but this intersection is a mess. It is dangerous for pedestrians and was one of the most dangerous intersections in town last year. The combination of the Albertsons on the north east corner, the gas station on the southeast corner, both selling alcohol and the homeless services slightly farther south on 27th lead to a large number of homeless individuals to be in the area and often intoxicated. The intersection is not super safe to cross anyway. It seems to me that what we have at present is a space that is unsafe for pedestrians crossing the street, offering easy access to alcohol to in a way that isn't making anyone's life better. I'd love to see this intersection redeveloped to be a less gritty, hopeless feeling place. It would be nice to have a median on 27th. Pedestrians cross mid-block in this area and a median would help avoid car-pedestrian collisions. I know they should be crossing at the corners, but I would prefer to have them safely make it across, even if crossing mid-block, and a median would facilitate that.

45.7813585 -108.5030687	3086660 Need	Something needs to be done about the trains and traffic/traffic lights!
45.770134 -108.5536015	3086660 Need	needs a turn signal badly
45.770154 -106.5550015	3000000 Need	needs a turn signal badiy
45.7552634 -108.6175337	3086660 Need	better signage and clearer directions at ALL roundabouts!
45.8308496 -108.4595787	3086779 Need	
43.8308490 -108.4393787	3080773 Need	The heights needs another way in and out of the area. Build the Mary Street bridge! over 30,000 people live in the area and the heights is a go-thru for many
45.8392217 -108.4649002	3087520 Need	neighboring communities (Roundup, Shepherd, Huntley, etc.) which lends to the congestion.
		Dettor coule gutton and cidewalks are needed throughout beights residential areas Many of the streets are still ground difficult to drive because of senators.
45.8271603 -108.459821	3087520 Need	Better curbs, gutters and sidewalks are needed throughout heights residential areas. Many of the streets are still gravel and difficult to drive because of constant potholes. Many of these lye in the County, but a lot of them don't. It would be a plus to have the unpaved streets brought to an acceptable standard.
		, and a second of the second o
45.7734073 -108.5553623	3087580 Need	Need north south bike trails midtown
45.7808525 -108.5172096	3087618 Need	Lewis is a terrible bikeway- it has too much traffic going too fast. Why not Yellowstone instead?
1017 0000 10	0007020 11000	
45.7812106 -108.5124406	3087618 Need	Downtown should have bike lanes! Please!
45.7820928 -108.515315	3087648 Need	
1017020020		
45.777319 -108.5152721	3087648 Need	
45.7870194 -108.5086906	3087648 Need	
10.77 0.70 2.5 1	000701011000	
45.7886346 -108.4920878	3087648 Need	
		Bike/Pedestrian facilities along this busy collector. With the housing development along Elysian Road, high volume of vehicle trips. The roadway promotes high speeds with nowhere for pedestrians or bicyclists to be. MET Transit is expanding the bus route to Riverfront Point and Josephine Crossing, additional bike/ped
45.7467602 -108.5563098	3087729 Need	facilities needed to enhance the usability of that new bus route.
		Minor arterial that has a shared use path on the south side of King Ave E from S Billings to Orchard. Need to finish the SUP along King Ave E to Yellowstone County
45.7552946 -108.5244452	3087729 Need	Detention Facility. Hallowell needs reconstructed to accommodate a complete street design. Hallowell meets up with 2nd Avenue South (across State) which is striped with a bike
45.767049 -108.5203296	3087729 Need	lane. This would continue a bike route from the Southside to downtown.
45.7806531 -108.5760889	3087812 Need	Intersection is poorly designed and functions even worst - needs to be restructured
45.7766956 -108.597284	3087812 Need	Zimmerman from Broadwater to Rimrock needs to be widen
45.8447227 -108.501464	3088333 Need	
45.7996188 -108.4799036	3088389 Need	Options to reduce congestion around the metra would be nice
45.7830249 -108.5061636	3088389 Need	Public transportation to get to and from downtown
45.8327634 -108.4183799	3088930 Need	Barrett road will kill children

45.7724493 -108.5268699	3089165 Need	Safe pedestrian crosswalks
1517721155 10015200055	3003103 11000	oute pedestrian or osswants
45.7944763 -108.5697852	3089165 Need	Pavement improvements
45.7844216 -108.6810218	3089165 Need	Safe intersections
45.7496892 -108.5967582	3089848 Need	This roadway is falling apart, it has very limited pedestrian facilities and the hill is dangerous.
4F 702002F 100 F002011	2000064 Nood	Zimmerman Trail cannot be expected to accommodate the impending vehicle traffic that will result from the Inner Belt Loop. It is crazy to promote a situation
45.7920825 -108.5982811	3089864 Need	where high traffic volumes are dumped onto a very limited capacity roadway. This intersection timing doesn't work at rush hour. If you are travelling north from Overland to 20th, it only allows about 3 cars through. If there is someone
		turning left from King onto 20th on a red, it's even less. If someone turns into the Holiday, it's the same problem. The result is that traffic gets backed up all the
45.7550555 -108.5666617	3089848 Need	way to EBMS some days.
		Turn arrows are needed for Monad! If you are turning from Monad onto 24th it can be very difficult to see and the traffic means you end up running a yellow or
45.7625168 -108.5762619	3089848 Need	red. Scary!
45.7920825 -108.6700355	3089864 Need	Eliminate the triangle intersection past the YCC and Molt Road before someone gets killed!
45 04 44 04 7 4 00 40 00 20 2	2000070 Novel	
45.8141017 -108.4060203	3089879 Need	Bus pick up and drop off sites
45.920246 -108.7946617	3089871 Need	
43.320240 -100.7340017	3003071 NEEd	
45.7838924 -108.505654	3089871 Need	resurface and make safer for pedestrians
		·
45.7987297 -108.6734997	3089883 Need	
45.7909888 -108.4873	3089883 Need	
4F 7042720 100 4012620	2000002 Nood	
45.7942729 -108.4813628	3089883 Need	
45.7995269 -108.6733829	3089899 Need	Round-about and soon! This is a very dangerous curve!
45.7543743 -108.6378833	3090050 Need	King ave needs to be widened
45.7926057 -108.4812007	3090089 Need	needs to be redesigned, traffic backs up often and most vehicles are just sitting not moving.
4F 7F0407 400 F060407	2000102 N	Januarya 22nd Widon plus hika/nod fosilitios from King to Cohol
45.750107 -108.5969107	3090182 Need	Improve 32nd - widen, plus bike/ped facilities from King to Gabel
45.8345763 -108.4660628	3090228 Need	Congestion and traffic flow in this area need improvement.
15.05-5705 100.4000020	3030220 Need	Songestion and dutile flow in this dred inspirement.
45.8056261 -108.4757959	3090228 Need	Pedestrian traffic in this area is dangerous
45.7827068 -108.5018917	3090228 Need	Flashing lights to indicate pedestrians are ready to cross would be helpful. Even going 25 mph it is hard to see pedestrians until you are at the crosswalk.
45.7609535 -108.5708153	3090790 Need	Traffic control on Santa Fe Blvd
45 700724 400 500777	2000700 N	Cancible negling appearturities
45.788731 -108.5007774	3090790 Need	Sensible parking opportunities.

45.8021358 -108.4757149	3090790 Need	Enable traffic movement between the Heights and downtown
45.7724493 -108.4990608	3091246 Need	
45.7849004 -108.6401664	3091246 Need	
45.7652647 -108.579055	3091246 Need	
45.8190803 -108.4786999	3092104 Need	Connect to west end and Lockwood
45.8279789 -108.4709083	3092308 Need	Inadequate safe intersections for youth living west of Main assigned to MC Middle School to cross Main and other major roads safely.
45.8347368 -108.4660374	3092308 Need	Stop Light needed during school drop off and pick up hours
45.8272313 -108.4772275	3092308 Need	additional bus routes for high school and middle school to accommodate center students and athletes.
45.8245857 -108.5873695	3092586 Need	Direct connection to the heights
45.783788 -108.6591289	3092999 Need	Bus Service to Ben Steele Middle School
		Connect and encourage infill with protecting pedestrian walkways down town, add trolley or rail system that makes stops by Metra, Downtown, along Grand, and
45.7920825 -108.4885894	3078676 Opportunity	near West End. A rail with known stops at popular places that already have stores. Connect Billings. Covered rail stations, bike lock buildings with showers inside
45.8449588 -108.4470894	3078787 Opportunity	How the new bridge connects through the northern edge of the Heights is an opportunity to create an economic and cultural center for the Heights.
45.74381 -108.486587	3078787 Opportunity	Biking and x-cross country trails in this region can provide a major new source of outdoor recreation.
45.784477 -108.5194364	3078787 Opportunity	Grand/ 6th Ave if developed with density multi-modal transportation in mind can become a major economic and residential center for Billings downtown and midtown.
45.7883674 -108.5153595	3078787 Opportunity	A bus or trolley connecting downtown, south side, up to the north elevation, including the medical corridor and the university can be the center of a multi-modal lifestyle development.
45.7572364 -108.5528246	3078787 Opportunity	There is room for multi-modal transit on Laurel Road. This should be connected to King Ave W.
45.7152911 -108.5646929	3078787 Opportunity	Biking and x-cross country trails in this region can provide a major new source of outdoor recreation.
45.7950747 -108.6015641	3079085 Opportunity	true turn signal not just a flashing yellow turn light.
45.8111589 -108.4137759	3079119 Opportunity	alternative route for becraft
45.7848406 -108.5066711	3079094 Opportunity	traffic calming measures on 27th and more greenscape
45.8418527 -108.481208	3079128 Opportunity	Create additional ways out of Skyview High School through the lower neighborhoods. Connect a few of the back roads.
45.7568897 -108.4850286	3079133 Opportunity	Bike ways to and from the river to downtown
45.7984318 -108.5277282	3079139 Opportunity	Blind intersection. Mirror needs to be placed across the street for traffic going left.

45.7820419 -108.5067569	3079076 Opportunity	Turn one-ways into two-ways to slow down traffic, reduce navigability difficulty/confusion, increase safety, and incentivize stopping/shopping downtown.
45.782663 -108.5098693	3079178 Opportunity	Switching the one way roads to 2-way would slow traffic and help retail downtown.
45.7812264 -108.5067365	3079178 Opportunity	Adding bike lanes downtown would attract more people and downtown living/culture
45.9679926 -108.6518394	3079617 Opportunity	
45.7951346 -108.6942398	3079693 Opportunity	Widen this road to make a good, safe way to get to other parts of Billings, (like Shiloh)
45.8208015 -108.6996471	3079693 Opportunity	We need another connector to the heights from the west end. That would be a great help.
45.7829851 -108.5069906	3079725 Opportunity	Two way streets downtown
45.7970517 -108.4869798	3079941 Opportunity	add/create a two-way cycletrack on 6ht Ave North to provide safe connection from Heights to Downtown.
45.7914919 -108.5278492	3079941 Opportunity	Virginia seems like a perferct street to add a bike lane.
45.7947535 -108.5278492	3079941 Opportunity	A missed opportunity when the intersection of Virginia and Poly was re-done. A roundabout would have worked much better than the "change". No one uses the left turn lane south of Poly, they still try to turn in the intersection and jam up traffic.
45.7974018 -108.5516755	3080043 Opportunity	
45.795068 -108.5328685	3080132 Opportunity	Opportunity to utilize the BBWA Canal for Bike and Pedestrian use.
45.8038112 -108.5619747	3080151 Opportunity	Improve parking, walkability, and biking between Zimmerman Trail and Black Otter Trail paths.
45.80408 -108.4840236	3080151 Opportunity	Consider roundabout intersection control at Aronson and Alkali Creek
45.7952688 -108.4864483	3080151 Opportunity	Remove parking from 4th Avenue North and consider adding another lane from the lane drop at North 13th (?) towards Exposition.
45.7976924 -108.4814916	3080151 Opportunity	Pedestrian crossing between the west and east side of Exposition.
45.803372 -108.4350027	3080159 Opportunity	
45.7703708 -108.527328	3080161 Opportunity	Really unsafe intersection
45.7936715 -108.489914	3080161 Opportunity	Consistent Speeds with Indianapolis Speedway
45.7801394 -108.5152428	3080201 Opportunity	Division is like a moat that keeps bicyclists from entering or exiting downtown to the west. This intersection with a bike box and contra flow lane would be ideal for bridging Division.
45.791994 -108.4719648	3080201 Opportunity	Cross river on trail attached to Interstate bridge.
45.7933977 -108.4936899	3080201 Opportunity	Rails to trails at rail spur.
45.7738238 -108.4877989	3080201 Opportunity	Connect city to river with trail at underpass.

		I happen to know there are a lot of people who live in Roundup and drive to Billings for work. Perhaps MET Transit could create a Park and Ride location where K-
AF 04404F2 400 4C77FF0	2000F74 Opportunity	Mart used to be. The spaces should be clearly marked as such, and perhaps signage should be placed along Main St. indicating there is a park and ride location
45.8419153 -108.4677558	3080574 Opportunity	there.
45.8025884 -108.5380469	3080574 Opportunity	Quite a few people fly in and out of Billings. If MET Transit provided bus service to/from the airport, it could have the potential to greatly improve ridership
45.7814757 -108.5032923	3081154 Opportunity	Pedestrian/bicycle bridges over railroad tracks
45.7938779 -108.5297023	3081250 Opportunity	more frequent buses downtown from west end
45 7440475 400 5550770	2002242 0	
45.7443175 -108.5562772	3082342 Opportunity	Mullowney Lane needs to be brought to city standards
45.741023 -108.5479945	3082342 Opportunity	Implement a multi-use trail on this ditch.
45.8093288 -108.4138307	3082342 Opportunity	Improve Johnson Lane south to an urban standard
45.7918562 -108.4718093	3082342 Opportunity	Provide multi-modal connection across the river
45.7970028 -108.4812936	3082342 Opportunity	Implement the EBURD recommendations for this corridor
45 7026245 400 5064000	2002447 0	Making the streets in downtown two-way could improve the pedestrian safety downtown and allow for the creation of additional successful urban streets like
45.7826345 -108.5064999	3082447 Opportunity	Broadway.
45.7571211 -108.5534774	3082456 Opportunity	Make Old Laurel Road look inviting to community.
45.7914242 -108.4795692	3082456 Opportunity	Build a connector from Highway 3 to I-90
43.7314242 -100.4733032	3002430 Opportunity	Build a connector from Flighway 3 to 1 30
45.8131888 -108.4975795	3082462 Opportunity	Trail under power line
45 7052642 400 5024004	2002462 Our anti-mit.	Due the buse system on noticed are not been discal. On use electric buses for electric the case and excellence the property of
45.7853643 -108.5024904	3082463 Opportunity	Run the buses system on natural gas rather than diesel. Or use electric buses for cleaner air in the area and smaller carbon footprint. Pedestrian/Bicycle facility along BBWA Canal is a significant opportunity for people to travel through the community safely and enjoy the water feature and
45.792262 -108.5522776	3082461 Opportunity	"greenway" feel of this iconic canal corridor.
45.764993 -108.4765998	3082463 Opportunity	Add a bike/ped bridge to cross the yellowstone river over to the Pictograph caves
45.7909142 -108.4915739	3082472 Opportunity	bring downtown to this area, would make it much safer and would remove the scary zone between downtown and the heights
	· · ·	Evaluate alternatives to bring in more electric charging stations for cars. Perhaps brainstorm ideas to bring in businesses with electric charging stations. This
45.7818754 -108.511273	3082463 Opportunity	appears to be the way of the future.
45.7686775 -108.5084384	3082461 Opportunity	The massive ROW on State Ave. could easily accommodate bike lanes on this corridor and improve safe travel options for cyclists in this part of town.
	11222	
		This entryway into Billings is non-welcoming, dirty, and poorly kept. Ironically, a good portion of the adjacent property is owned by the County and MDT. DO these
45.7945362 -108.4756511	3082461 Opportunity	entities have no civic pride or desire to be good stewards of their property on this high-traffic corridor into our community? We can do better.
45.8399393 -108.4382927	3082487 Opportunity	continue to develop more to the east and less to the west where farmland is being removed for useless apartment buildings
	111 - 11	Some street lights take sooooooo long and at some times of the day, there is no traffic. Installing lights that are sensitive to the presence or absence of vehicles
45.7738861 -108.5347664	3082504 Opportunity	and regulating traffic flow accordingly, at least at some parts of the day, would make travel across Billings quicker and considerably less frustrating.

45.8040105 -108.5448883	3082880 Opportunity	
45.793429 -108.542813	3082945 Opportunity	Close the 11th Street Bridge to pedestrian only traffic. This will reduce/eliminate speeding vehicles through this area around Highland Elementary as children are walking to/from school
		Development in this area of town brings the need for safe pedestrian travel. Schools in the area and absolutely nowhere to walk except the road. Builders and
45.7382085 -108.5565673	3082967 Opportunity	property owners should be required to develop side walks from the intersection at I-90 to the most populated area and continue to the schools.
45.7132578 -108.6853079	3083041 Opportunity	Build up everything between Billings and laurel to add to our community so that its similar and competes with Bozeman and belgrade
45.8247471 -108.3867598	3083094 Opportunity	
45.8241511 -108.4564888	3083178 Opportunity	
45.8261054 -108.4077832	3083213 Opportunity	
45.7957031 -108.5194885	3083259 Opportunity	BBWA canal ROW is a great opportunity to create a connected bike ped trail from the far west end all the way into downtown.
45.7876836 -108.5038458	3083259 Opportunity	The old 5th street ROW is an opportunity to create bike ped connection eastward into EBURD and MetraPark
45.7882378 -108.4767517	3083474 Opportunity	Don't force the liability of corvette power plant location to follow the new investor.
45.7726744 -108.598978	3083474 Opportunity	Sell off some city park land that the city is not developing or maintaining. Use the proceeds to go toward new infrastructure.
45.7391116 -108.5676346	3083522 Opportunity	Improve this area. Lots of new development and folks living in this part of town
45.7806165 -108.5041186	3083522 Opportunity	Continue efforts to make Billings' downtown a special place for our community.
45.8047685 -108.5955345	3083539 Opportunity	Improve Zimmerman Trail Access
45.789515 -108.5011238	3083689 Opportunity	paint parking areas along both 4th and 6th to make these streets feel narrower, slow traffic and become more pedestrian friendly
45.8285471 -108.5376114	3084183 Opportunity	Need a new roadway connecting the Heights to the rest of town. This has been talked about, but lets do it!
45.7649182 -108.5357212	3084479 Opportunity	Connecting 8th W and SBB would greatly increase traffic flow.
45.7143002 -108.5119998	3084479 Opportunity	Another enterance into Briarwood would ease traffic volume here.
45.7167573 -108.5044574	3084479 Opportunity	A sidewalk on Prestwick and Brairwood as whole would make it safer for pedestrians.
45.7944763 -108.4827959	3085457 Opportunity	Make 2nd Ave N a 1-way going east so there is another way to get to Main Street at 5 pm.
45.7854045 -108.5047533	3085839 Opportunity	Partner with the hospitals so that their employees can take public transportation. Everyday there are way too many single person cars going to the hospital area
45.7810098 -108.5296809	3086153 Opportunity	If Lewis is going to continue to be the bikeway into downtown it needs a dedicated lane east of 8th St so that bikes and cars don't have to share space. I would recommend eliminating on street parking between 8th St and Division. The majority of houses have garages and there is significant on street parking on the numbered streets. Eliminating on street parking to facilitate a bike lane here would enable safer bike traffic. It's worth noting that even though this is officially a bike space I consistently see riders making use of the sidewalks which suggests that we haven't yet provided sufficient safety to make riders feel safe in the streets.

		It would be nice to have a bike lane that crosses downtown from north to south. It seems that 27th is probably too high traffic for such a lane. Both Broadway and
		29th have the advantage of crossing the railroad tracks and this would allow them to help connect the Southside to downtown, but they both have significant on street parking that would be lost if such a lane were created. So maybe make a lane and a pedestrian bridge on 30th? We could make 30th a 2 way with bike lanes
		on either side, perhaps?
		on citater state, permaps.
45.7840028 -108.5111383	3086153 Opportunity	I'm not entirely sure where the placement should be but it would be great to have bike lanes moving north to south in downtown.
		It would be useful to have some bile lance in the deventors are somewhat and in a final process in the transfer bile lance does
		It would be useful to have more bike lanes in the downtown area generally. My understanding of relevant research is that re-purposing parking for bike lanes does not hurt local businesses, and making it easier for riders to access to the downtown area would likely improve the value of homes in the Central and Southside
		neighborhoods since those are the areas closest to downtown. If we want to pursue in-fill development and support the downtown ove the long term I think that
45.7818154 -108.5117964	3086153 Opportunity	additional bike infrastructure would be a wise investment.
45.7590373 -108.5062706	3086177 Opportunity	The South Side has a fairly dense population. Can hours be extended for bus service?
AF 74222C2 400 7402424	2006177 Oppositive	Billians I sound shouttle. Any home of gotting a consultant school de thome?
45.7432262 -108.7493431	3086177 Opportunity	Billings - Laurel shuttle. Any hope of getting a workers schedule there? Billings has or will have 50% of its population over 60. Lets get the public transit needs survey to those folks. The hospitals finally stopped their shuttle lets work
45.7781963 -108.5285865	3086177 Opportunity	around that and hit them for sponsored.
	The state of	
		A pedestrian/bike trail exists from the Heights to South 27th, but it would be great to have a better, more direct, SAFE trail to downtown Billings perhaps along
		6th Ave. N. The problem is the traffic from the heights onto 6th is often traveling at a speed greater than the posted speed limit and is very dangerous for bicyclists
45.8083584 -108.4630119	3087520 Opportunity	and pedestrians alike. Some kind of safety barrier is needed between a trail and 6th Ave. N. to at least North Park area or 27th Street.
45.802136 -108.6022258	2007E00 Opportunity	Riko trail un Zimmorman
45.602150 -106.6022256	3087580 Opportunity	Bike trail up Zimmerman
45.7839429 -108.5079838	3087580 Opportunity	Better publicized bus schedules
45.7839429 -108.5079838	3087580 Opportunity	Better publicized bus schedules
45.7839429 -108.5079838 45.7773718 -108.6522641	3087580 Opportunity 3088333 Opportunity	Better publicized bus schedules Slow down make safer
45.7773718 -108.6522641	3088333 Opportunity	Slow down make safer
45.7773718 -108.6522641	3088333 Opportunity	Slow down make safer Main street is ugly and impedes commerce
45.7773718 -108.6522641	3088333 Opportunity	Slow down make safer Main street is ugly and impedes commerce I think it would be incredible if Lewis could be a designated bicycle route, where bicycles commuters were encouraged to travel here. That way we wouldn't see
45.7773718 -108.6522641	3088333 Opportunity	Slow down make safer Main street is ugly and impedes commerce
45.7773718 -108.6522641	3088333 Opportunity	Slow down make safer Main street is ugly and impedes commerce I think it would be incredible if Lewis could be a designated bicycle route, where bicycles commuters were encouraged to travel here. That way we wouldn't see bikes on streets like Grand and Broadwater. I lived in Portland, OR and they had a street just one block south of a major road for this purpose. It let bikes commute
45.7773718 -108.6522641 45.826065 -108.4722816	3088333 Opportunity 3088930 Opportunity	Slow down make safer Main street is ugly and impedes commerce I think it would be incredible if Lewis could be a designated bicycle route, where bicycles commuters were encouraged to travel here. That way we wouldn't see bikes on streets like Grand and Broadwater. I lived in Portland, OR and they had a street just one block south of a major road for this purpose. It let bikes commute without car interference and let cars commute without bike interference. Of course if you lived on that street, you could drive on it, but it was marked in a way to
45.7773718 -108.6522641 45.826065 -108.4722816	3088333 Opportunity 3088930 Opportunity	Slow down make safer Main street is ugly and impedes commerce I think it would be incredible if Lewis could be a designated bicycle route, where bicycles commuters were encouraged to travel here. That way we wouldn't see bikes on streets like Grand and Broadwater. I lived in Portland, OR and they had a street just one block south of a major road for this purpose. It let bikes commute without car interference and let cars commute without bike interference. Of course if you lived on that street, you could drive on it, but it was marked in a way to encourage you to drive one block north or south.
45.7773718 -108.6522641 45.826065 -108.4722816 45.7806821 -108.5753274 45.7599955 -108.6418831	3088333 Opportunity 3088930 Opportunity 3089848 Opportunity 3089864 Opportunity	Slow down make safer Main street is ugly and impedes commerce I think it would be incredible if Lewis could be a designated bicycle route, where bicycles commuters were encouraged to travel here. That way we wouldn't see bikes on streets like Grand and Broadwater. I lived in Portland, OR and they had a street just one block south of a major road for this purpose. It let bikes commute without car interference and let cars commute without bike interference. Of course if you lived on that street, you could drive on it, but it was marked in a way to encourage you to drive one block north or south. Before westward expansion of residential and commercial development occurs, a plan for street improvements and amenities (landscaping and pathways) can be prepared.
45.7773718 -108.6522641 45.826065 -108.4722816 45.7806821 -108.5753274	3088333 Opportunity 3088930 Opportunity 3089848 Opportunity	Slow down make safer Main street is ugly and impedes commerce I think it would be incredible if Lewis could be a designated bicycle route, where bicycles commuters were encouraged to travel here. That way we wouldn't see bikes on streets like Grand and Broadwater. I lived in Portland, OR and they had a street just one block south of a major road for this purpose. It let bikes commute without car interference and let cars commute without bike interference. Of course if you lived on that street, you could drive on it, but it was marked in a way to encourage you to drive one block north or south. Before westward expansion of residential and commercial development occurs, a plan for street improvements and amenities (landscaping and pathways) can be
45.7773718 -108.6522641 45.826065 -108.4722816 45.7806821 -108.5753274 45.7599955 -108.6418831 45.7855289 -108.5085692	3088333 Opportunity 3088930 Opportunity 3089848 Opportunity 3089864 Opportunity 3089899 Opportunity	Slow down make safer Main street is ugly and impedes commerce I think it would be incredible if Lewis could be a designated bicycle route, where bicycles commuters were encouraged to travel here. That way we wouldn't see bikes on streets like Grand and Broadwater. I lived in Portland, OR and they had a street just one block south of a major road for this purpose. It let bikes commute without car interference and let cars commute without bike interference. Of course if you lived on that street, you could drive on it, but it was marked in a way to encourage you to drive one block north or south. Before westward expansion of residential and commercial development occurs, a plan for street improvements and amenities (landscaping and pathways) can be prepared. Opportunity to make the downtown area more inviting, a hub of pedestrian activity
45.7773718 -108.6522641 45.826065 -108.4722816 45.7806821 -108.5753274 45.7599955 -108.6418831	3088333 Opportunity 3088930 Opportunity 3089848 Opportunity 3089864 Opportunity	Slow down make safer Main street is ugly and impedes commerce I think it would be incredible if Lewis could be a designated bicycle route, where bicycles commuters were encouraged to travel here. That way we wouldn't see bikes on streets like Grand and Broadwater. I lived in Portland, OR and they had a street just one block south of a major road for this purpose. It let bikes commute without car interference and let cars commute without bike interference. Of course if you lived on that street, you could drive on it, but it was marked in a way to encourage you to drive one block north or south. Before westward expansion of residential and commercial development occurs, a plan for street improvements and amenities (landscaping and pathways) can be prepared.
45.7773718 -108.6522641 45.826065 -108.4722816 45.7806821 -108.5753274 45.7599955 -108.6418831 45.7855289 -108.5085692	3088333 Opportunity 3088930 Opportunity 3089848 Opportunity 3089864 Opportunity 3089899 Opportunity	Slow down make safer Main street is ugly and impedes commerce I think it would be incredible if Lewis could be a designated bicycle route, where bicycles commuters were encouraged to travel here. That way we wouldn't see bikes on streets like Grand and Broadwater. I lived in Portland, OR and they had a street just one block south of a major road for this purpose. It let bikes commute without car interference and let cars commute without bike interference. Of course if you lived on that street, you could drive on it, but it was marked in a way to encourage you to drive one block north or south. Before westward expansion of residential and commercial development occurs, a plan for street improvements and amenities (landscaping and pathways) can be prepared. Opportunity to make the downtown area more inviting, a hub of pedestrian activity
45.7773718 -108.6522641 45.826065 -108.4722816 45.7806821 -108.5753274 45.7599955 -108.6418831 45.7855289 -108.5085692 45.770773 -108.6187946 45.798946 -108.5392619	3088333 Opportunity 3088930 Opportunity 3089848 Opportunity 3089864 Opportunity 3089899 Opportunity 3089981 Opportunity	Slow down make safer Main street is ugly and impedes commerce I think it would be incredible if Lewis could be a designated bicycle route, where bicycles commuters were encouraged to travel here. That way we wouldn't see bikes on streets like Grand and Broadwater. I lived in Portland, OR and they had a street just one block south of a major road for this purpose. It let bikes commute without car interference and let cars commute without bike interference. Of course if you lived on that street, you could drive on it, but it was marked in a way to encourage you to drive one block north or south. Before westward expansion of residential and commercial development occurs, a plan for street improvements and amenities (landscaping and pathways) can be prepared. Opportunity to make the downtown area more inviting, a hub of pedestrian activity There is an opportunity in the far west-end to develop more bus transit routes. However, it must be convenient and have longer hours Opportunity to direct more services for both MSUB and RMC students.
45.7773718 -108.6522641 45.826065 -108.4722816 45.7806821 -108.5753274 45.7599955 -108.6418831 45.7855289 -108.5085692 45.770773 -108.6187946	3088333 Opportunity 3088930 Opportunity 3089848 Opportunity 3089864 Opportunity 3089899 Opportunity 3089981 Opportunity	Slow down make safer Main street is ugly and impedes commerce I think it would be incredible if Lewis could be a designated bicycle route, where bicycles commuters were encouraged to travel here. That way we wouldn't see bikes on streets like Grand and Broadwater. I lived in Portland, OR and they had a street just one block south of a major road for this purpose. It let bikes commute without car interference and let cars commute without bike interference. Of course if you lived on that street, you could drive on it, but it was marked in a way to encourage you to drive one block north or south. Before westward expansion of residential and commercial development occurs, a plan for street improvements and amenities (landscaping and pathways) can be prepared. Opportunity to make the downtown area more inviting, a hub of pedestrian activity There is an opportunity in the far west-end to develop more bus transit routes. However, it must be convenient and have longer hours
45.7773718 -108.6522641 45.826065 -108.4722816 45.7806821 -108.5753274 45.7599955 -108.6418831 45.7855289 -108.5085692 45.770773 -108.6187946 45.798946 -108.5392619	3088333 Opportunity 3088930 Opportunity 3089848 Opportunity 3089864 Opportunity 3089899 Opportunity 3089981 Opportunity	Slow down make safer Main street is ugly and impedes commerce I think it would be incredible if Lewis could be a designated bicycle route, where bicycles commuters were encouraged to travel here. That way we wouldn't see bikes on streets like Grand and Broadwater. I lived in Portland, OR and they had a street just one block south of a major road for this purpose. It let bikes commute without car interference and let cars commute without bike interference. Of course if you lived on that street, you could drive on it, but it was marked in a way to encourage you to drive one block north or south. Before westward expansion of residential and commercial development occurs, a plan for street improvements and amenities (landscaping and pathways) can be prepared. Opportunity to make the downtown area more inviting, a hub of pedestrian activity There is an opportunity in the far west-end to develop more bus transit routes. However, it must be convenient and have longer hours Opportunity to direct more services for both MSUB and RMC students.

		I expect at some point in the future there may be a major accident on the off ramp here. Folks coming over the bridge cannot see the traffic that is sometimes
45.7938026 -108.4586701	3090089 Opportunity	backed all the way along the exit ramp and onto the interstate
45.7908328 -108.4981865	3090182 Opportunity	multi-modal corridor from downtown to MetraPark through EBURD
45.7509505 -108.6195008	3090998 Opportunity	
45.8466436 -108.4618155	3092104 Opportunity	Place a sams or larger store in this location. Capture the business from the North-east
45.8416135 -108.4680759	3092308 Opportunity	connect the bike path with the lake elmo area and the hiltop bike paths to create a functional loop
45.7066822 -108.4992416	3092999 Opportunity	Bus Service to Briarwood