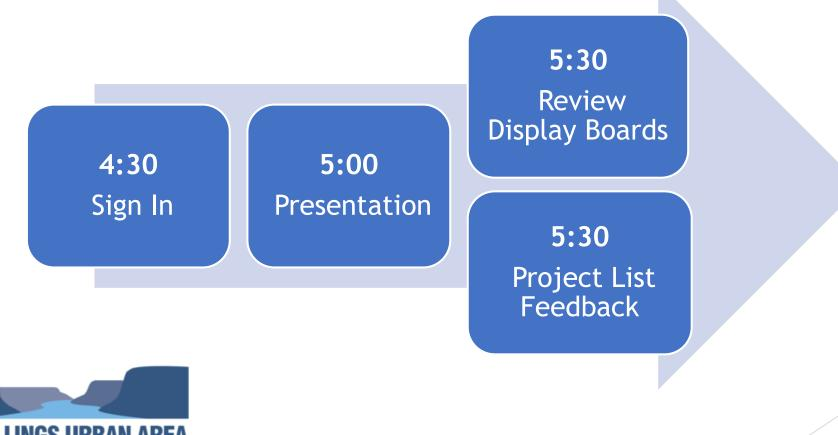
Agenda for Public Open House



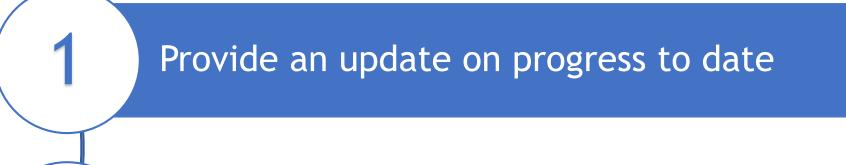


2018 Billings Urban Area Long Range Transportation Plan

Open House #2 September 25, 2018



Open House Goals



Collect public feedback on LRTP project list

What is an LRTP?

A long range transportation plan (LRTP):

- Outlines the long-range vision for the transportation system
- Lists all transportation improvements that are expected in the next 20 years

Why are we updating it?

Metropolitan areas with populations over 50,000 (such as the Billings urban area) are federally required to update their LRTP every 4 years

Updating this document helps Billings define its vision for the transportation system and plan future projects

Who is involved?

BILLINGS - YELLOWSTONE COUNTY







DOWL







Resource Agencies and Public

Introduction

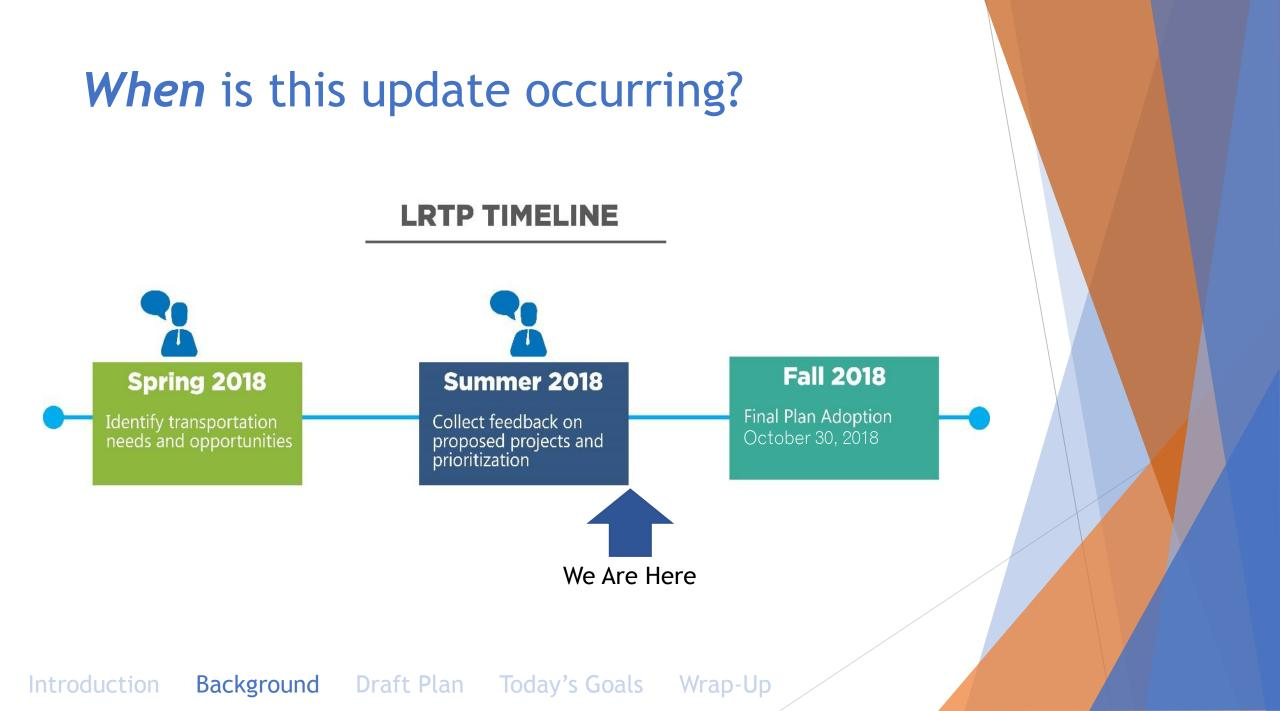
Background Draft Plan

AR

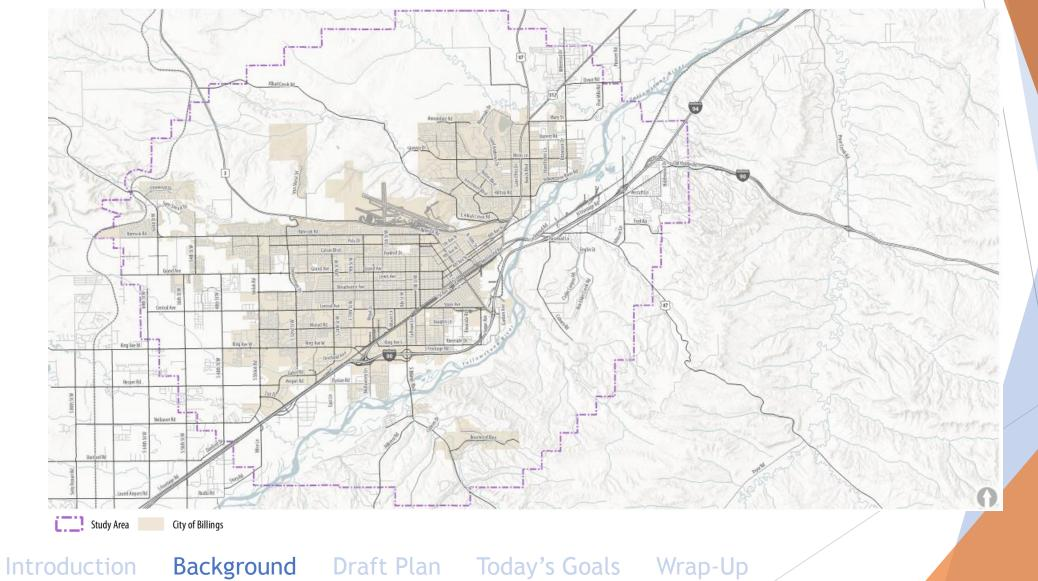
Lockwood

Today's Goals

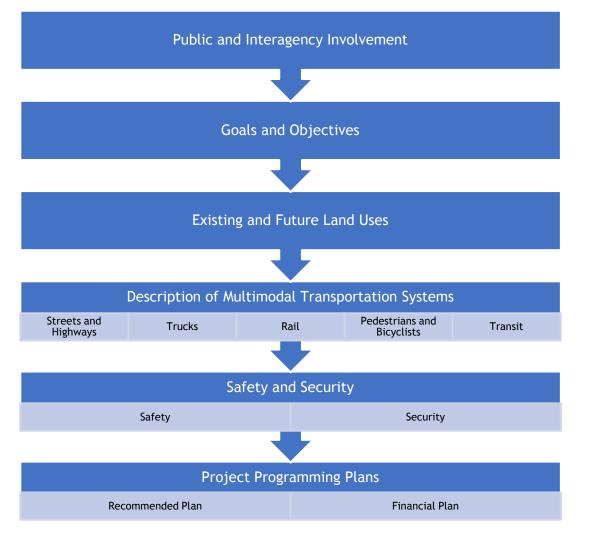
ls Wrap-Up



Where is the study area?



What are the elements of the 2018 LRTP?







1. Safety	•Develop a safe transportation system				
2. Functional Integrity and Efficiency	•Optimize, preserve, and enhance the existing transportation system				
3. Prioritized Improvements	 Identify and prioritize projects that mitigate deficiencies, maximize the use of existing facilities, and balance anticipated needs with available funding Develop a transportation system that protects the natural environment and promotes a healthy, sustainable community 				
4. Environment					
5. Public Transit and Transportation	•Create a transportation system that supports the practical and efficient use of transit				
6. Pedestrians and Bicyclists	•Create a transportation system that supports the practical and efficient use of active transportation such as walking and bicycling				
7. Economic Vitality	•Ensure adequate transportation facilities to support the existing local economy and connect Billings to local, regional, and national commerce				

Background Draft Plan Today's Goals Wrap-Up Introduction

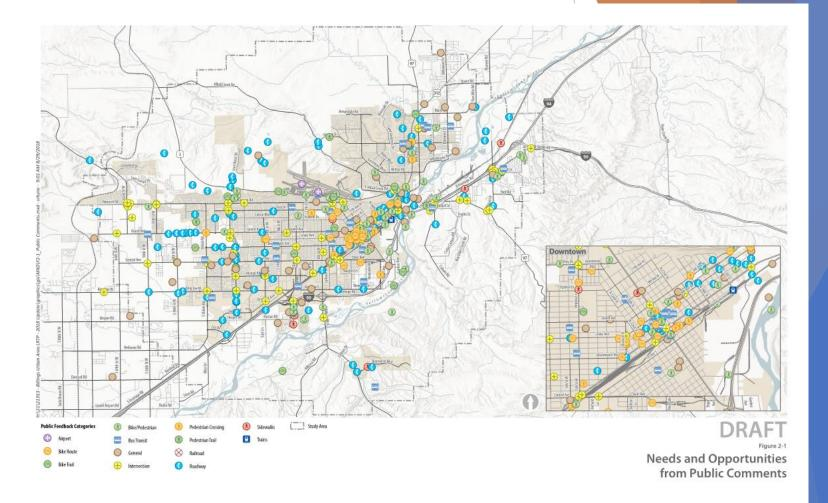
Public and Interagency Involvement

- Project team met with representatives from the following agencies and groups:
 - Billings Area Chamber of Commerce
 - Yellowstone County Fire and Emergency Services
 - Rimrock Task Force
 - West End Task Force (planned)
 - ► MET Transit
- Project team holds monthly meetings with Steering Committee
 comprised of City, County, and MDT staff
- Held Open House #1, school outreach, and online survey in May 2018

Open House #1 Recap

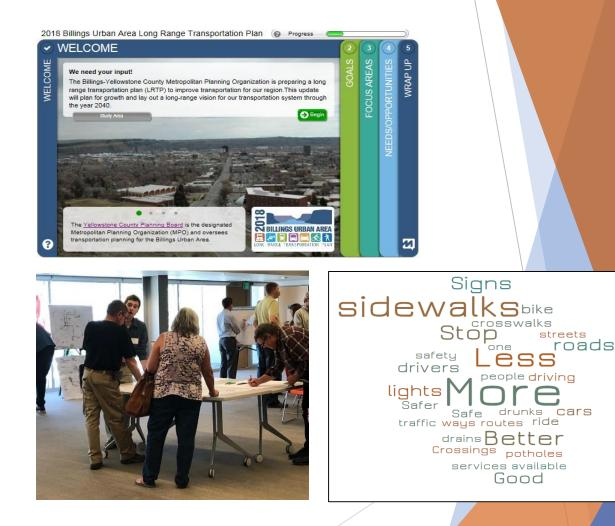
Locations of Interest:

- Map comments
 (32 comments)
- Online survey (337 comments)
- ► In-person discussion



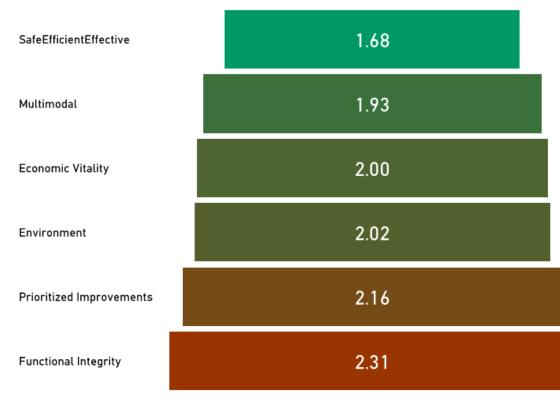
Open House #1 Recap

- Areas of Interest Include:
 - Add or upgrade pedestrian crossings
 - Add bicycle facilities on-street
 - Increase bus frequency
 - Enhance at-grade railroad crossings
 - Extend roadways
 - Add new roadway connection from Highway 3 to the Interstate
 - Enhance intersections



Open House #1 Recap

Relative importance of goals:



Land Use - Population Growth

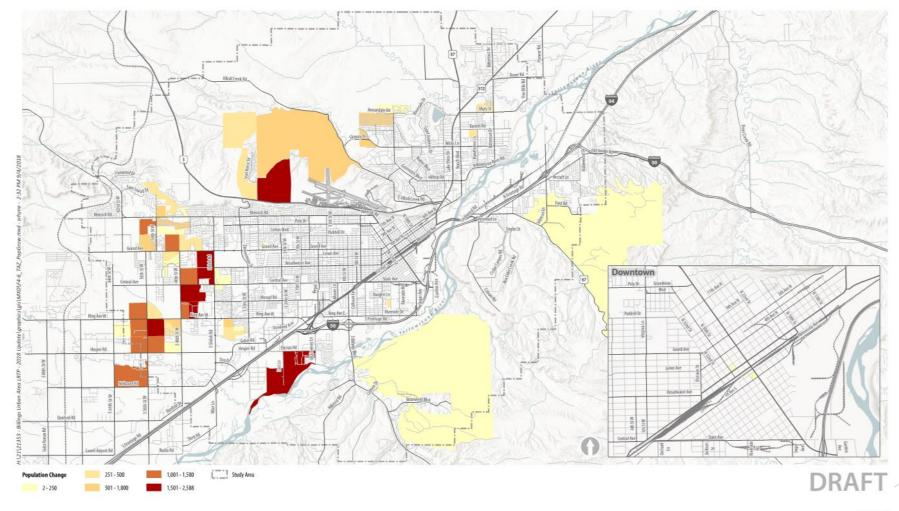


Figure 4-6 Population Growth (2017 to 2040)

Introduction

Background Draft Plan Today's Goals

Land Use - Employment Growth

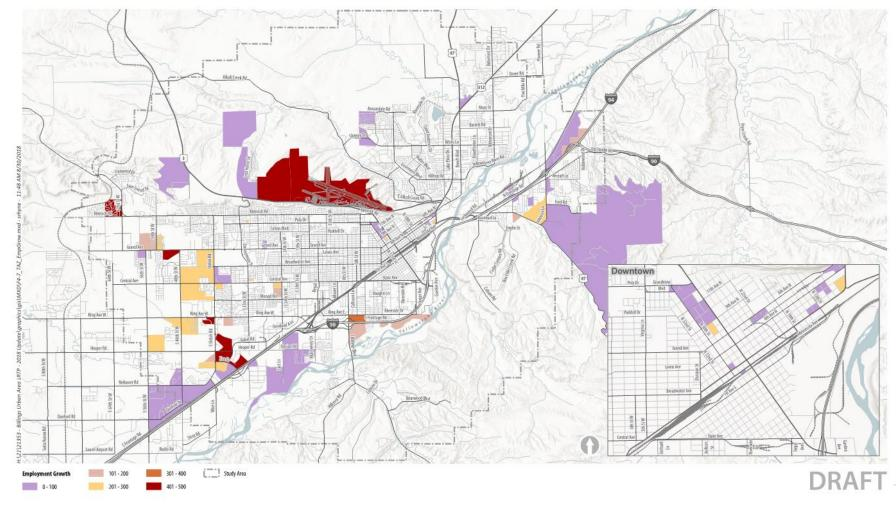
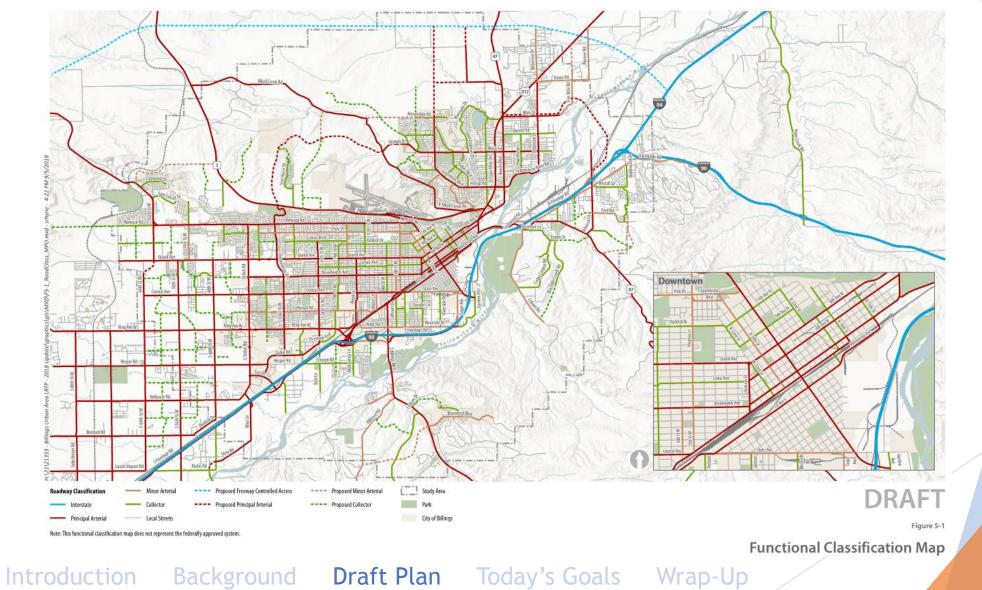


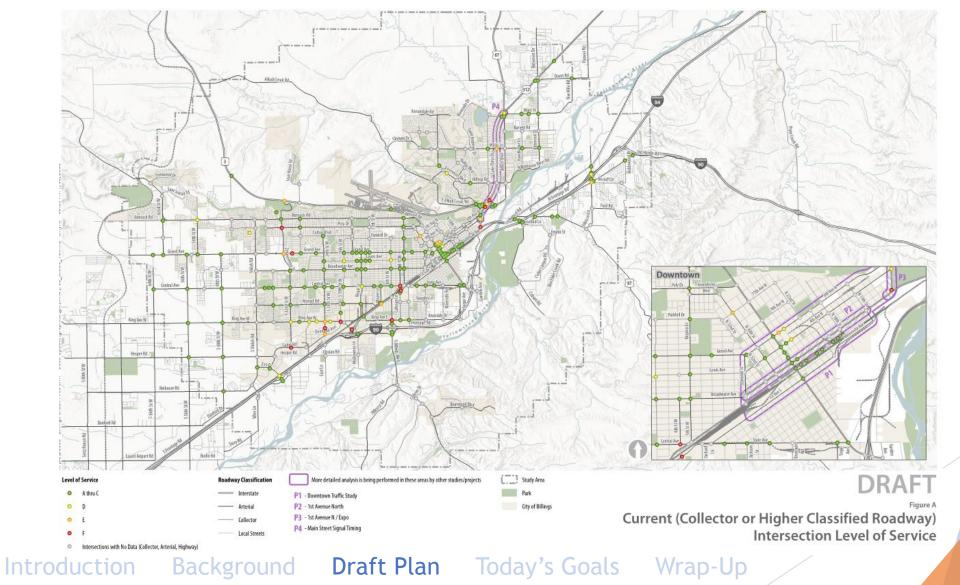
Figure 4-7 Employment Growth (2017 to 2040)

Introduction Background Draft Plan Today's Goals

Traffic Analysis - Functional Classification Map

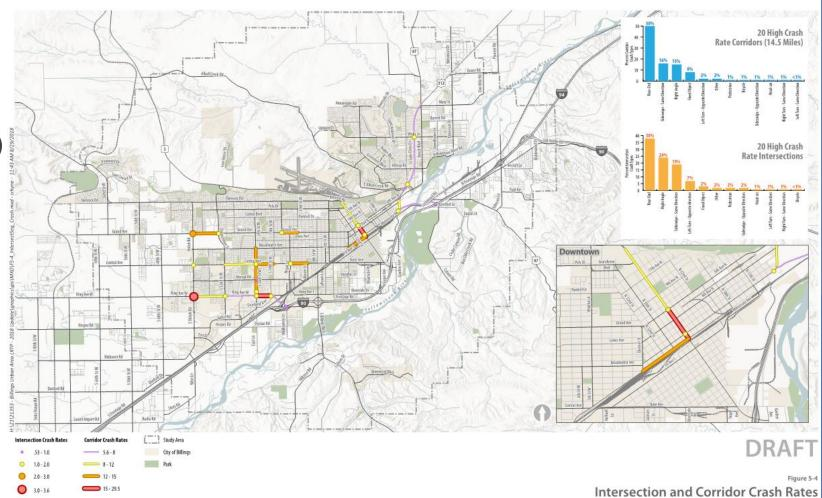


Traffic Analysis - Existing Level of Service

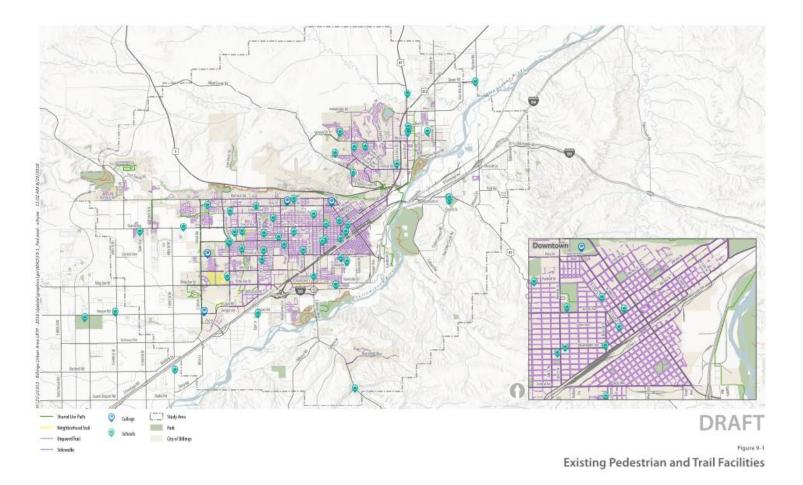



Safety Analysis

- 2013-2017 crash data
 - 14,577 reported crashes (about 8 crashes per day)
 - Identified high crash corridors:
 - ► N 27th Street
 - ► 24th Street West
 - ► King Avenue West
 - Montana Avenue
 - Central Avenue
 - Grand Avenue



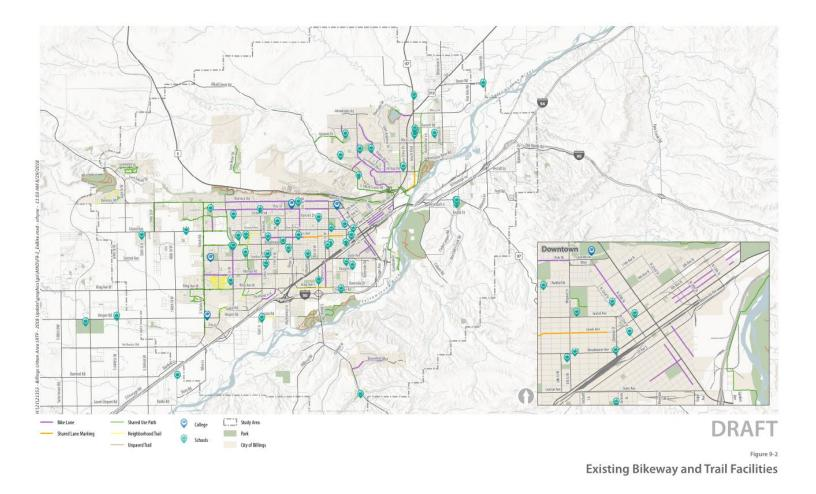
Pedestrian System





Introduction Background Draft Plan Today's Goals

Bicycle System



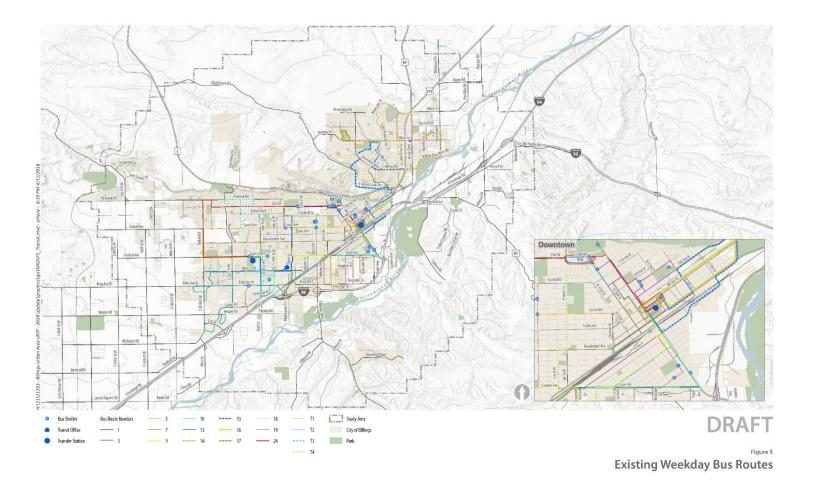


Introduction

Background Draft Plan

Today's Goals Wrap-Up

Transit System

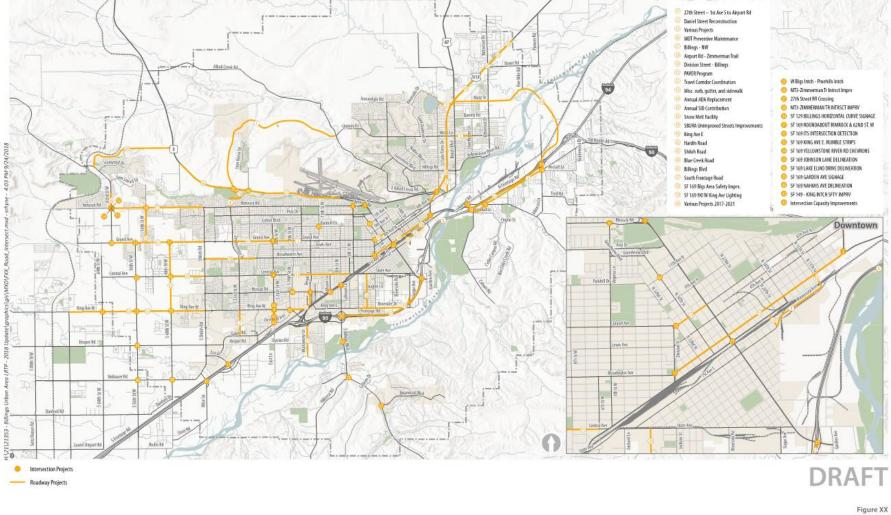






Introduction Background Draft Plan Today's Goals

Draft Project List - Roadway and Intersection Projects

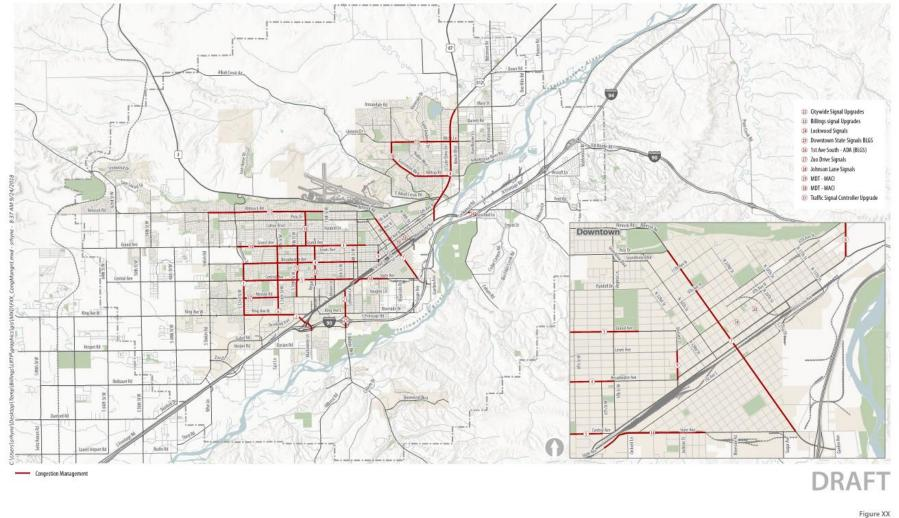


Intersection and Roadway Projects

Introduction

Background Draft Plan Today's Goals

Draft Project List - Congestion Management Projects



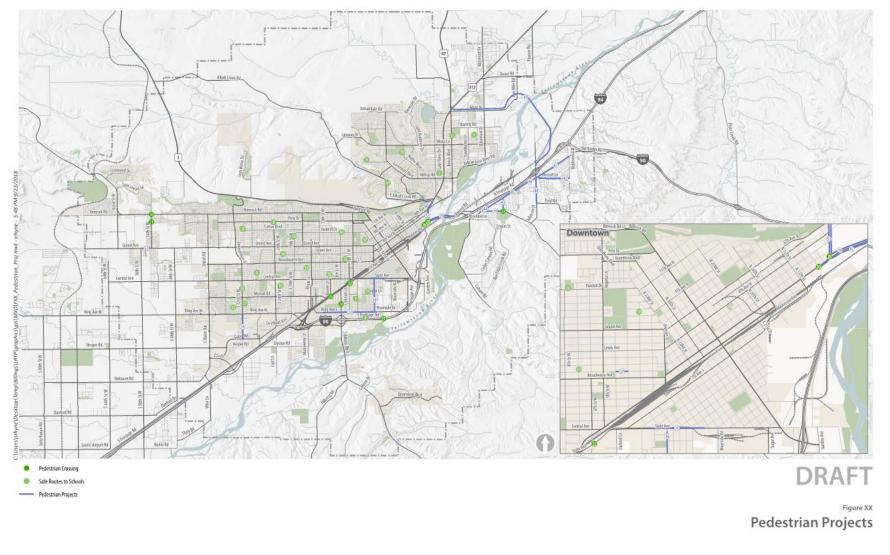
Congestion Management Projects

Introduction

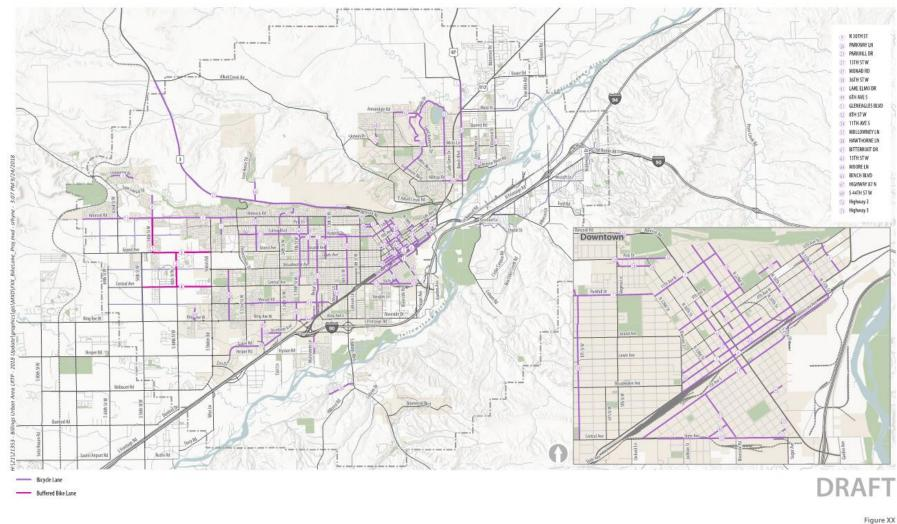
Background Draft Plan

Today's Goals

Draft Project List - Pedestrian Projects



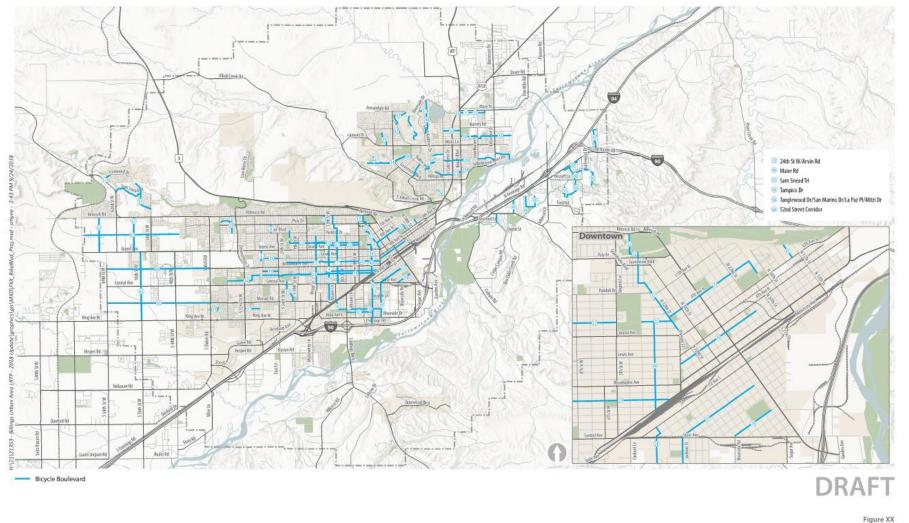
Draft Project List - Bicycle Lane Projects



Bicycle Lane and Buffered Bike Projects

Introduction Background Draft Plan Today's Goals

Draft Project List - Bicycle Boulevard Projects



Bicycle Boulevard Projects

Wrap-Up

Draft Project List - Multi-use Trail Projects

Project ID	Proposed Name	Length (Miles)	Project Description			Estimate Planning Level Cos		ost Reference ¹			
MT1	Audubon Conservation Education Center Connector Trail	0.5	Construct a multi-use trail from ACEC Trails to Mullowney Lane	ti-use trail from ACEC Trails to Mullowney Lane				neer's Estimate from ultant Team			
MT2	Audubon Conservation Education Center Trail	0.5	struct a multi-use trail from Riverfront Park to Josephine Crossing			\$456,695		ieer's Estimate from ultant Team			
MT3	Alkali Creek Trail	0.5	Extend trail from Swords Park northeast along Alkali Creek or Swords Lane to Main Street Pedestrian Underpass			\$250,000	Impr	of Billings Capital overnents Project,)15 - FY 2019 (8-11)	use trail from S 44th St W to Hoggens Slough	\$913,390	Engineer's Estimate from Consultant Team
MT4	Arnold Drain Trail	0.5	Construct a multi-use trail from Arnold Drain Connector to Grand Ave			\$456,695		ieer's Estimate from ultant Team	use trail from Interstate-90 to Shiloh Rd	\$5,480,337	Engineer's Estimate from Consultant Team
MT5	Arnold Drain/Shiloh Road Connector Trail	1	Construct a multi-use trail from Broadwater Ave to Shiloh Rd			\$913,390		ieer's Estimate from ultant Team	use trail from \$ 45th St W to Hogans, Slough	\$913,390	Engineer's Estimate from Consultant Team
MT6	BNSF Rail with Trail	15	Construct a multi-use trail from MRL Rail with Trail to Highway 3	truct a multi-use trail from MRL Rail with Trail to Highway 3				ieer's Estimate from ultant Team	use trail from BBWA Canal Trail to 48th St W	\$2,283,474	Engineer's Estimate from Consultant Team
MT7	Briarwood to Blue Creek School	1.5	Construct a multi-use trail from Briarwood Blvd to Blue Creek Schoo	Iti-use trail from Briarwood Blvd to Blue Creek School				ieer's Estimate from ultant Team	use trail from Interstate-90 to Highway 312	\$8,220,506	Engineer's Estimate from Consultant Team
MT8	Briarwood to Pictograph Caves	2.5	Construct a multi-use trail from Briarwood Blvd to Pictograph Caves State Park			\$1,370,084		ieer's Estimate from ultant Team	use trail from Extension of Existing Trail to Inner Belt Loop	\$913,390	Engineer's Estimate from Consultant Team
MT9	Canyon Creek	6	Construct a multi-use trail from Zoo Montana to BNSF Rail with Trail			\$3,288,202		neer's Estimate from ultant Team	use trail from 54th St W to Cove Ditch	\$1,370,084	Engineer's Estimate from Consultant Team
MT10	Castle Rock	1	Construct a multi-use trail from Governors Blvd to BBWA Canal	uct a multi-use trail from Governors Blvd to BBWA Canal				ieer's Estimate from ultant Team	use trail from Aronson Ave to Inner Belt Loop Trail	\$913,390	Engineer's Estimate from Consultant Team
MT11	Colton Connector	1	Construct a multi-use trail from 32nd St W to 38 St W	uct a multi-use trail from 32nd St W to 38 St W				neer's Estimate from ultant Team	use trail from Shiloh Rd to Big Ditch	\$1,096,067	Engineer's Estimate from Consultant Team
MT12	Cove Ditch	2	Construct a multi-use trail from Molt Rd to Hogans Slough	truct a multi-use trail from Molt Rd to Hogaறை Slough				neer's Estimate from ultant Team	use trail from Suburban Ditch to MRL Rail with Trail	\$913,390	Engineer's Estimate from Consultant Team
MT13	Downtown - Coulson Park Trail Connection	1	Extend trail from South 25th Street to 8th Ave. South to South 26th Street to Lillian Avenue and Coulson Park			\$1,000,000	Impr	of Billings Capital overnents Project,	use trail from 24th St W to 15th St W	\$913,390	Engineer's Estimate from Consultant Team
MT14	Four Dances Connector	1	Trail Construct a multi-use trail from Lockwood Trail to Four Dances Natu	ıral Area		\$548,034	Engir)15 - FY 2019 (8-11) neer's Estimate from ultant Team	iegment up to standards and complete connection to Transtech. Center Trail	\$480,000	City of Billings Capital Improvements Project, FY 2015 - FY 2019 (8-11)
MT15	Heights BBWA	з	Construct a multi-use trail from Aronson Ave to Lake Elmo State Par	Lake Elmo State Park			Engir	neer's Estimate from ultant Team	use trail from Kiwannis Trail to Five Mile Creek	\$2,740,169	Engineer's Estimate from Consultant Team
MT16	Heights Upper Loop	4.5	Construct a multi-use trail from Yellowstone River to Alkali Creek Rd	from Yellowstone River to Alkali Creek Rd				neer's Estimate from ultant Team	use trail from Josephine Crossing Trail to Shiloh Rd Trail	\$4,566,948	Engineer's Estimate from Consultant Team
MT17	High Ditch	4	Construct a multi-use trail from Rimrock West Trail to Hogans Sloug	h		\$2,192,135	Cons	neer's Estimate from ultant Team neer's Estimate from	use trail from Mystic Park Trails to Riverfront Park Trails	\$1,500,000	City of Billings Capital Improvements Project, FY 2015 - FY 2019 (8-11)
MT18	Hogans Slough	5.5	Construct a multi-use trail from Shiloh Rd to BNSF Rail with Trail			\$3,014,186	Cons	ultant Team neer's Estimate from	use trail from Highway 3 to Poly Dr	\$913,390	Engineer's Estimate from Consultant Team
MT19	Inner Belt Loop	6.5	Construct a multi-use trail from Governors Blvd to Highway 3	1 111.20	Bridge	\$5,937,032		ultant Team		\$1,700,000	Engineer's Estimate from Consultant Team
				MT37	BRWA to S Trail	words Park	5.5	Construct a mult	i-use trail from Lillis Park to Aronson Ave	\$5,023,643	Engineer's Estimate from Consultant Team
				МТЗ8	Rim Top Trail from 27th Street West/Airport Road to Zigo; merman Trail Vicinity Downtown BBWA Corridor Trail/On Street Facilities 34th Street Pedestrian Bridge		3.5	New Trail along t	he Rims resulting from Highway 3 corridor study	\$1,200,000	City of Billings Capital Improvements Project, FY 2015 - FY 2019 (8-11)
				МТ39			1.5		rrough MSU-B Campus in alignment with MSU-B Master Plan and trail/on- ong Poly Dr. through Virginia Lane intersection to 13th/Poly Drive	\$210,000	City of Billings Capital Improvements Project, FY 2015 - FY 2019 (8-11)
				MT40			0.25	Construct a mult	i-use bridge to cross the tracks near 34th Street	\$2,000,000	City of Billings CTEP List

Introduction

Background Dr

Draft Plan Today's Goals Wrap-Up

Draft Projects and Strategies - Other Modes

Transit

- Increase funding through federal or local sources
- Improve equipment and facilities
- Service to Billings Heights by 2020
- Vehicle tracking and automatic fare collection by 2025
- Designated fixedroute bus stops by 2025

Truck

- Various highway projects:
 - Billings Bypass
 - I-90 Yellowstone River Bridge
 - Inner Belt Loop
- Widenings and reconstructions throughout the Billings urban area

Rail

- Crossing studies at 27th Street and Moore Lane
- Improve underpasses at 21st Street and 13th Street
- Coordinate rail infrastructure improvements with Lockwood

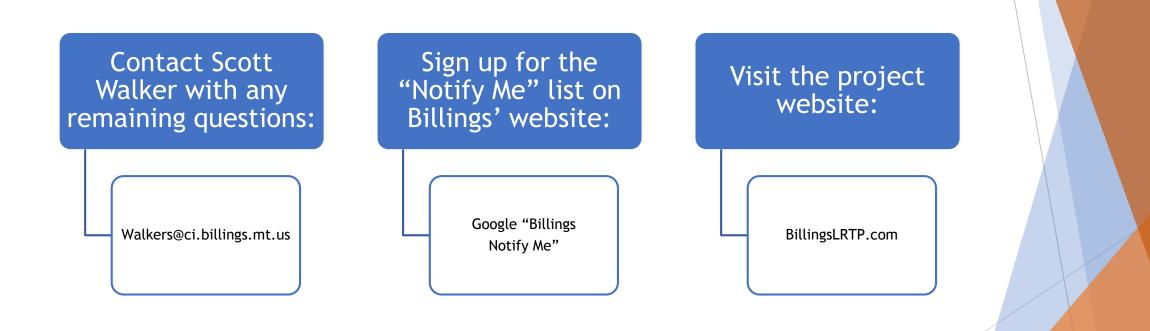
Today's Goals

- View display boards and chat with us about any information or viewpoints on the transportation system you'd like to discuss
- Provide project list feedback
 - Sort projects by mode or area of town; you don't need to examine every project

Project Team Next Steps

- Review and address comments received from the public on the Draft LRTP
- Finalize the LRTP for plan adoption
- Coordinate plan adoption process
 - October 30, 2018 Policy Coordinating Committee

How to stay involved



Introduction Background Draft Plan Today's Goals

Thank You For Your Time

Please review the boards around the room and provide project list feedback

Introduction Background Draft Plan Today's Goals