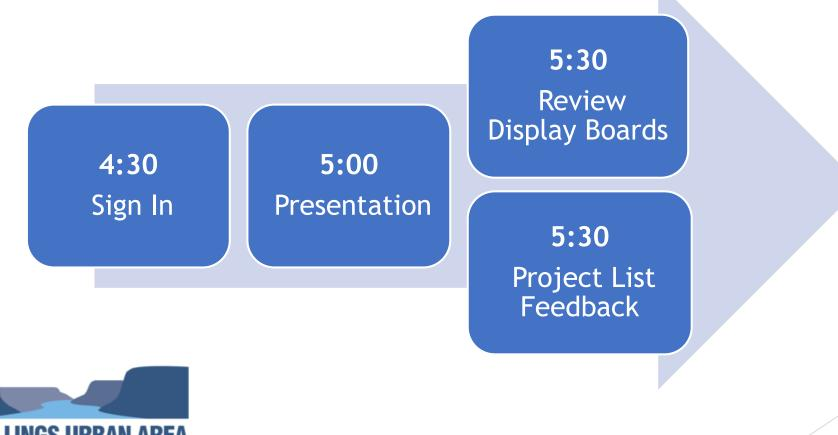
#### Agenda for Public Open House



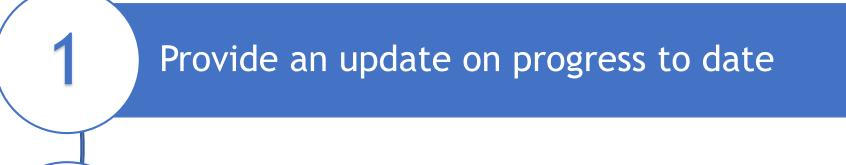


#### 2018 Billings Urban Area Long Range Transportation Plan

Open House #2 September 25, 2018



#### **Open House Goals**



Collect public feedback on LRTP project list

#### What is an LRTP?

#### A long range transportation plan (LRTP):

- Outlines the long-range vision for the transportation system
- Lists all transportation improvements that are expected in the next 20 years

#### Why are we updating it?

Metropolitan areas with populations over 50,000 (such as the Billings urban area) are federally required to update their LRTP every 4 years

Updating this document helps Billings define its vision for the transportation system and plan future projects

#### Who is involved?

#### **BILLINGS - YELLOWSTONE COUNTY**







DOWL







Resource Agencies and Public

Introduction

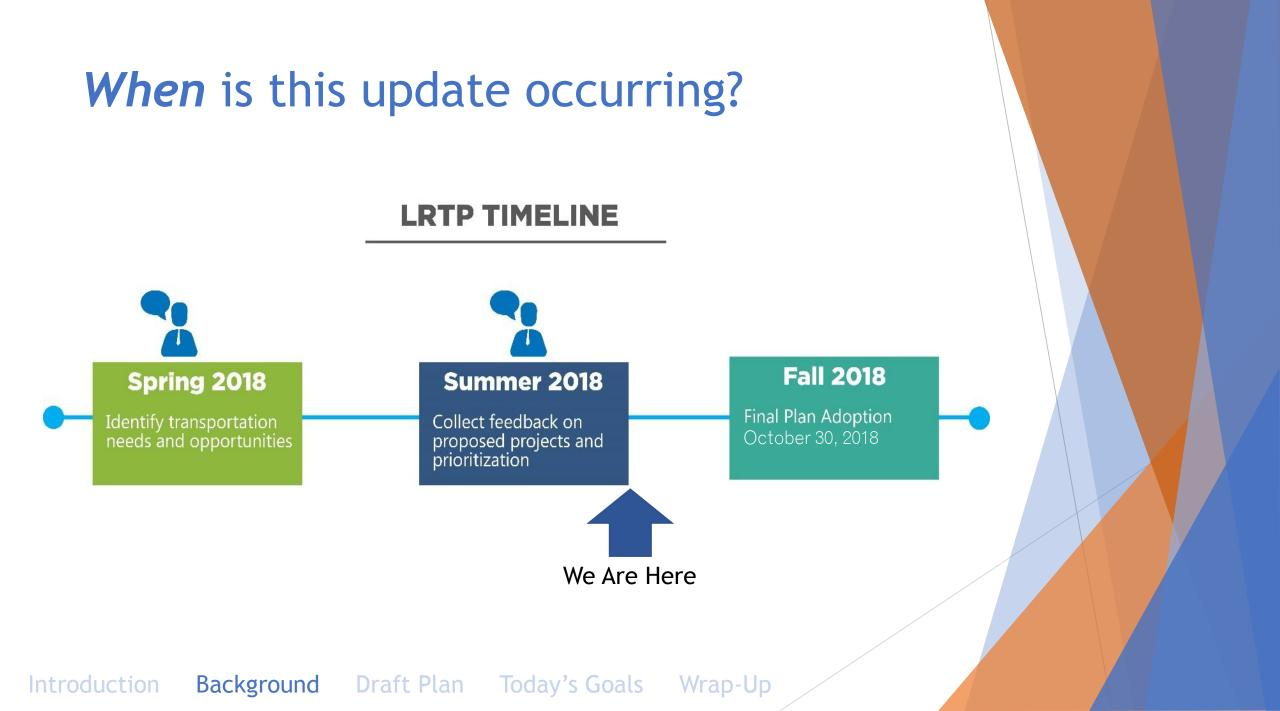
Background Draft Plan

AR

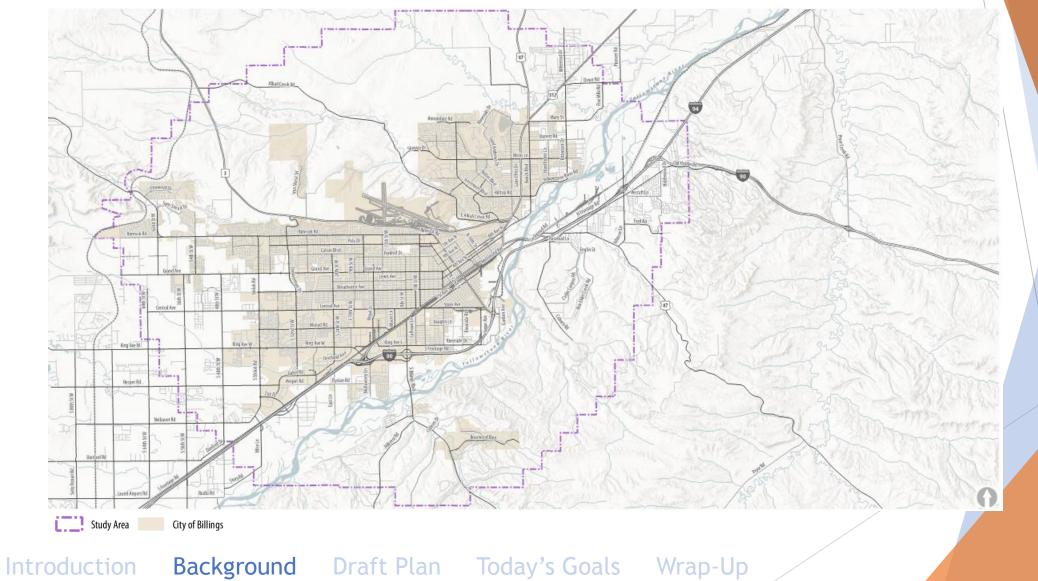
Lockwood

Today's Goals

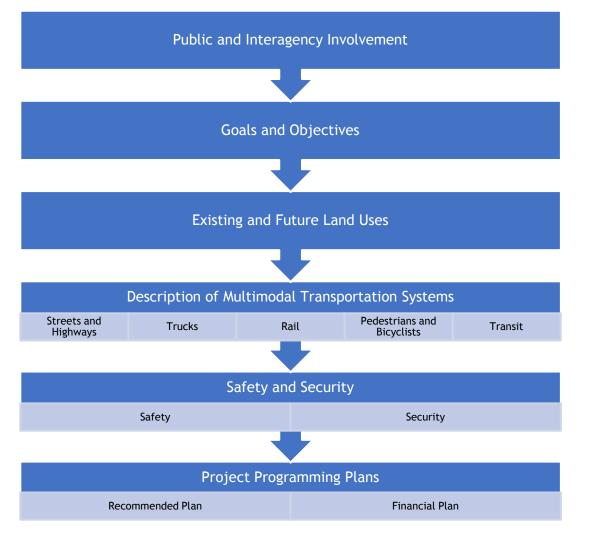
ls Wrap-Up



#### Where is the study area?



#### What are the elements of the 2018 LRTP?







1. Safety	•Develop a safe transportation system				
2. Functional Integrity and Efficiency	•Optimize, preserve, and enhance the existing transportation system				
3. Prioritized Improvements	<ul> <li>Identify and prioritize projects that mitigate deficiencies, maximize the use of existing facilities, and balance anticipated needs with available funding</li> <li>Develop a transportation system that protects the natural environment and promotes a healthy, sustainable community</li> </ul>				
4. Environment					
5. Public Transit and Transportation	•Create a transportation system that supports the practical and efficient use of transit				
6. Pedestrians and Bicyclists	•Create a transportation system that supports the practical and efficient use of active transportation such as walking and bicycling				
7. Economic Vitality	•Ensure adequate transportation facilities to support the existing local economy and connect Billings to local, regional, and national commerce				

Background Draft Plan Today's Goals Wrap-Up Introduction

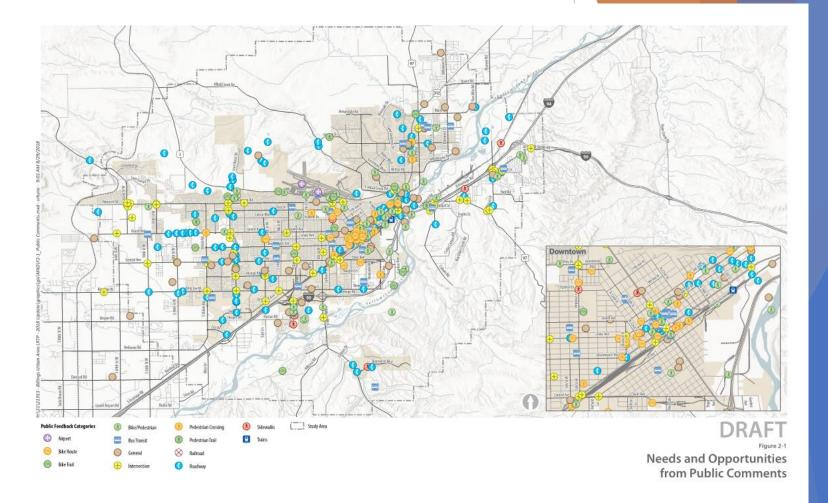
#### Public and Interagency Involvement

- Project team met with representatives from the following agencies and groups:
  - Billings Area Chamber of Commerce
  - Yellowstone County Fire and Emergency Services
  - Rimrock Task Force
  - West End Task Force (planned)
  - ► MET Transit
- Project team holds monthly meetings with Steering Committee
   comprised of City, County, and MDT staff
- Held Open House #1, school outreach, and online survey in May 2018

#### Open House #1 Recap

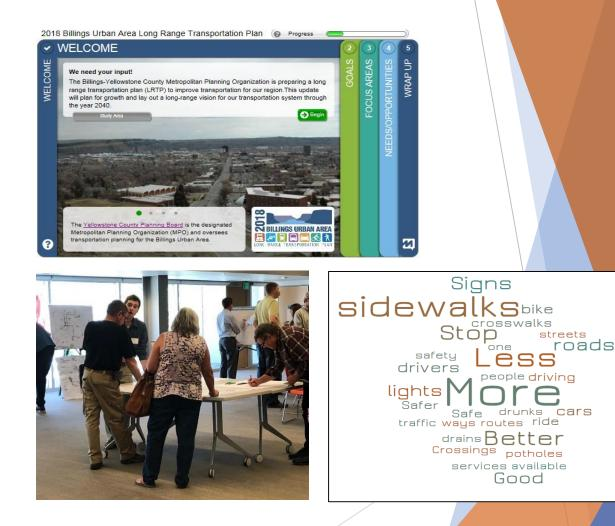
#### Locations of Interest:

- Map comments
   (32 comments)
- Online survey (337 comments)
- ► In-person discussion



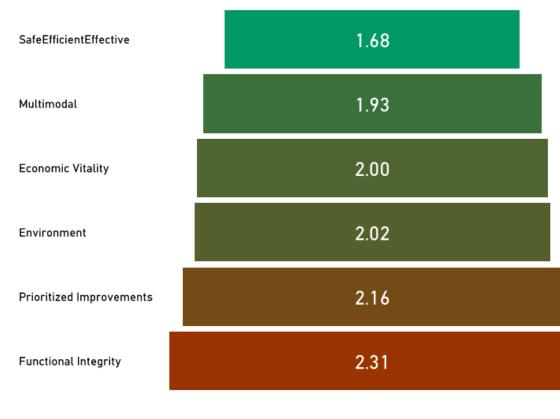
#### **Open House #1 Recap**

- Areas of Interest Include:
  - Add or upgrade pedestrian crossings
  - Add bicycle facilities on-street
  - Increase bus frequency
  - Enhance at-grade railroad crossings
  - Extend roadways
  - Add new roadway connection from Highway 3 to the Interstate
  - Enhance intersections



#### Open House #1 Recap

#### Relative importance of goals:



#### Land Use - Population Growth

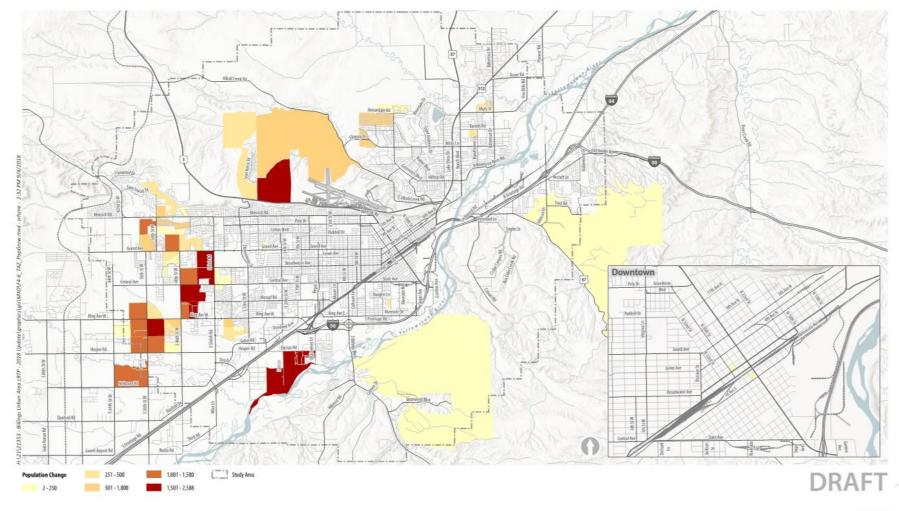


Figure 4-6 Population Growth (2017 to 2040)

Introduction

Background Draft Plan Today's Goals

#### Land Use - Employment Growth

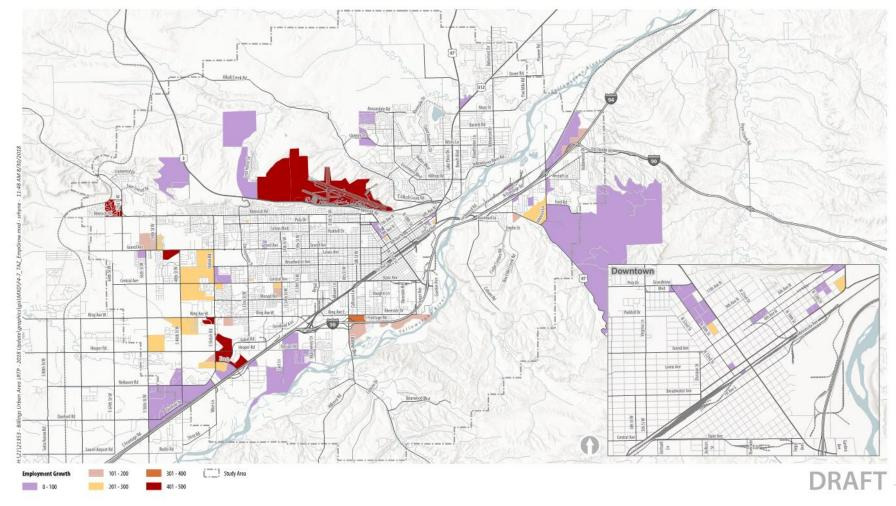
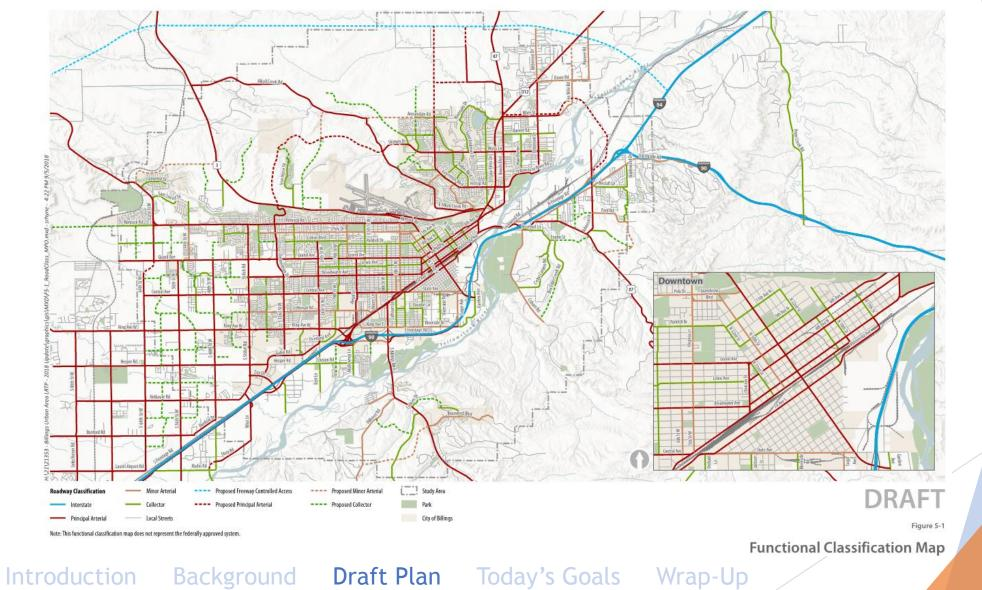


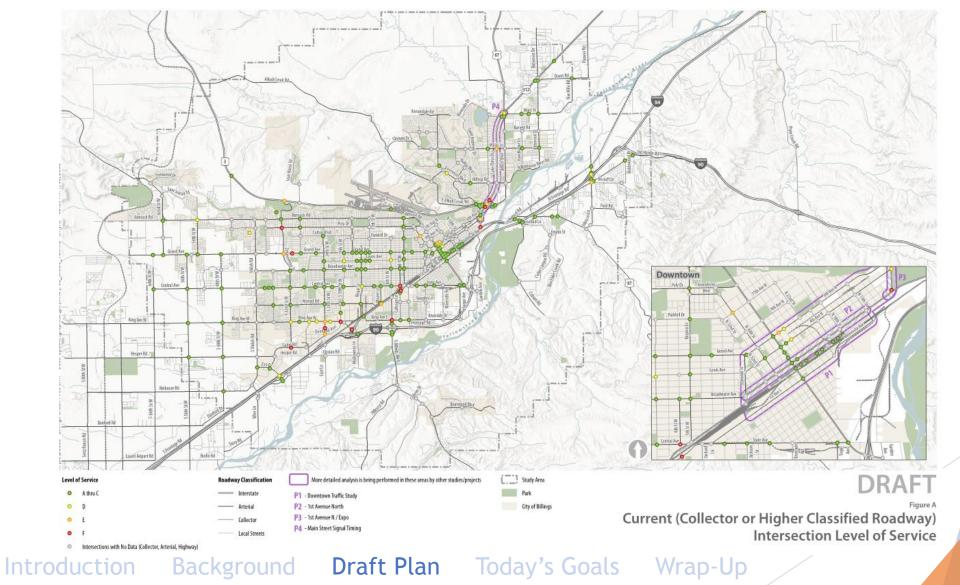
Figure 4-7 Employment Growth (2017 to 2040)

Introduction Background Draft Plan Today's Goals

#### Traffic Analysis - Functional Classification Map

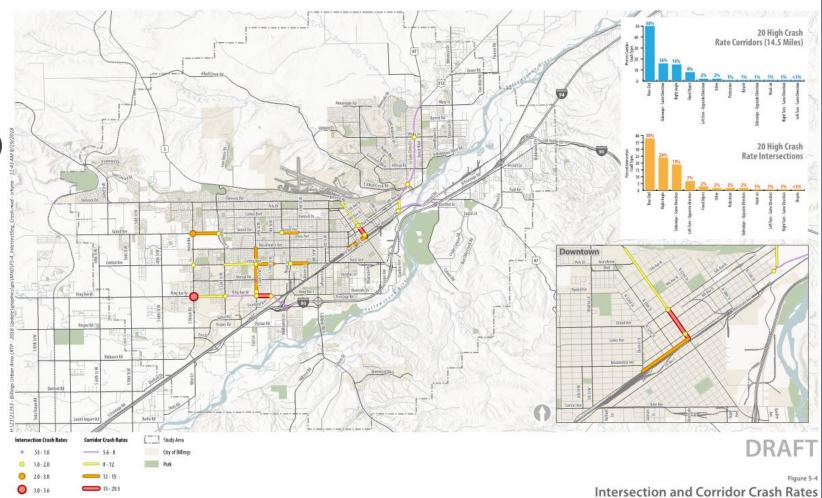


#### Traffic Analysis - Existing Level of Service

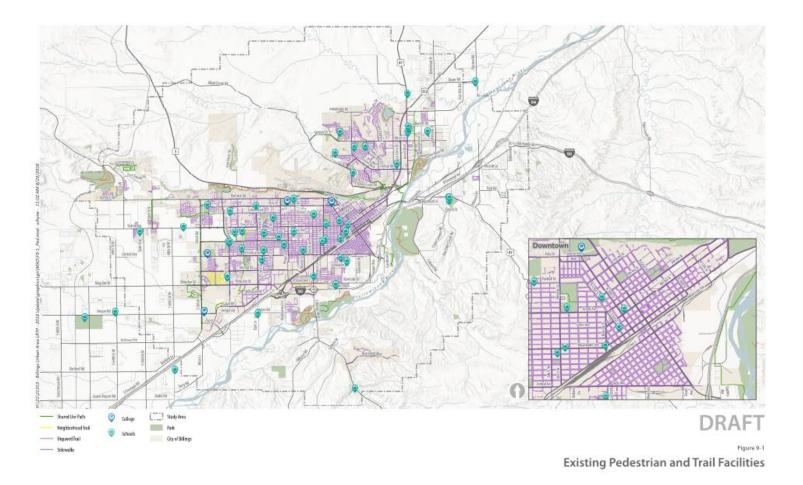



#### Safety Analysis

- 2013-2017 crash data
  - 14,577 reported crashes (about 8 crashes per day)
  - Identified high crash corridors:
    - ► N 27<sup>th</sup> Street
    - ► 24<sup>th</sup> Street West
    - ► King Avenue West
    - Montana Avenue
    - Central Avenue
    - Grand Avenue



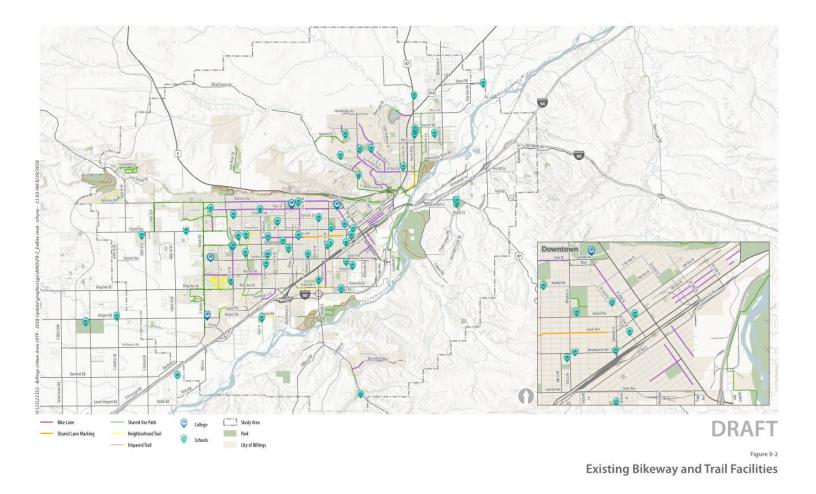
#### Pedestrian System





Introduction Background Draft Plan Today's Goals

#### **Bicycle System**



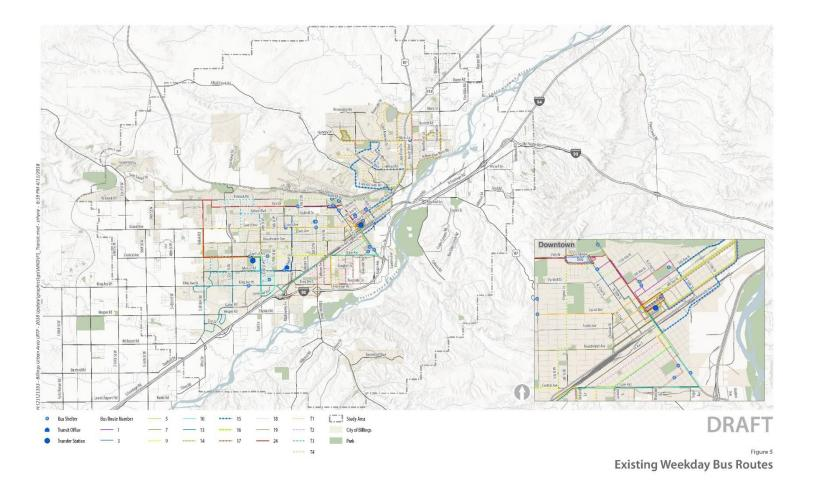


Introduction

Background Draft Plan

Today's Goals Wrap-Up

#### Transit System

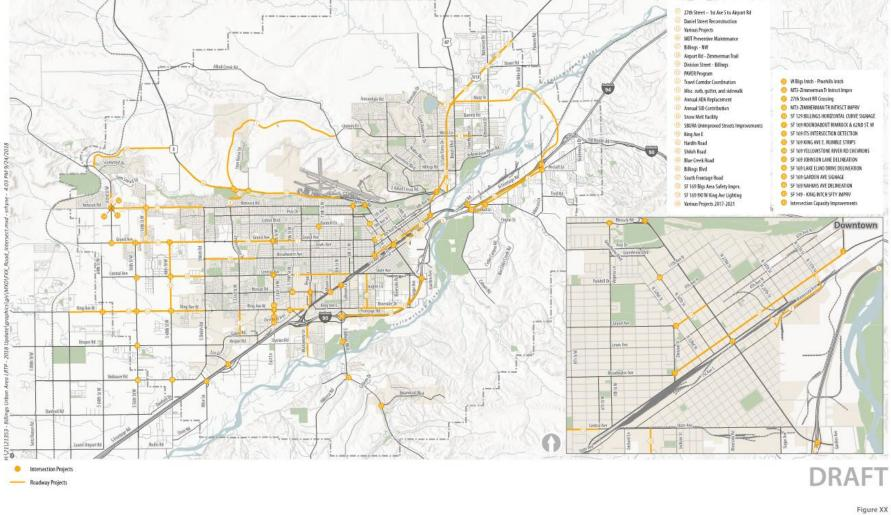






Introduction Background Draft Plan Today's Goals

#### **Draft Project List - Roadway and Intersection Projects**

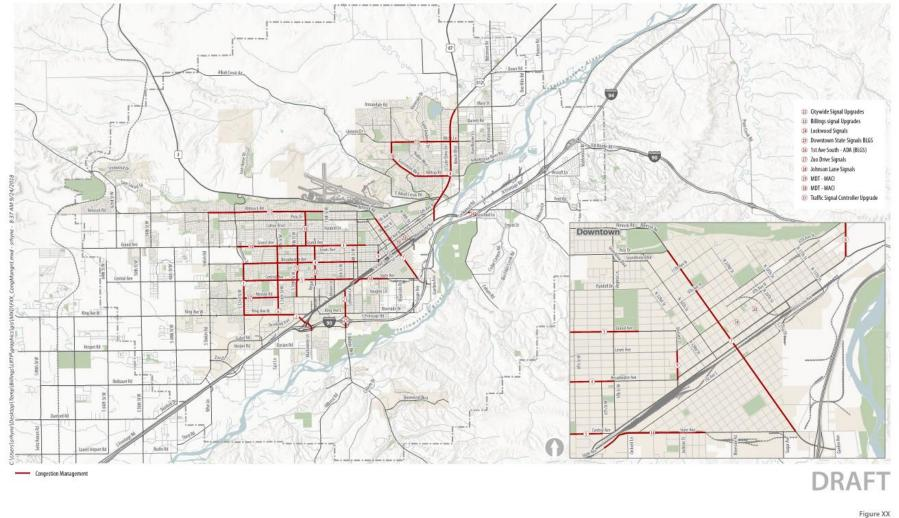


Intersection and Roadway Projects

Introduction

Background Draft Plan Today's Goals

#### Draft Project List - Congestion Management Projects



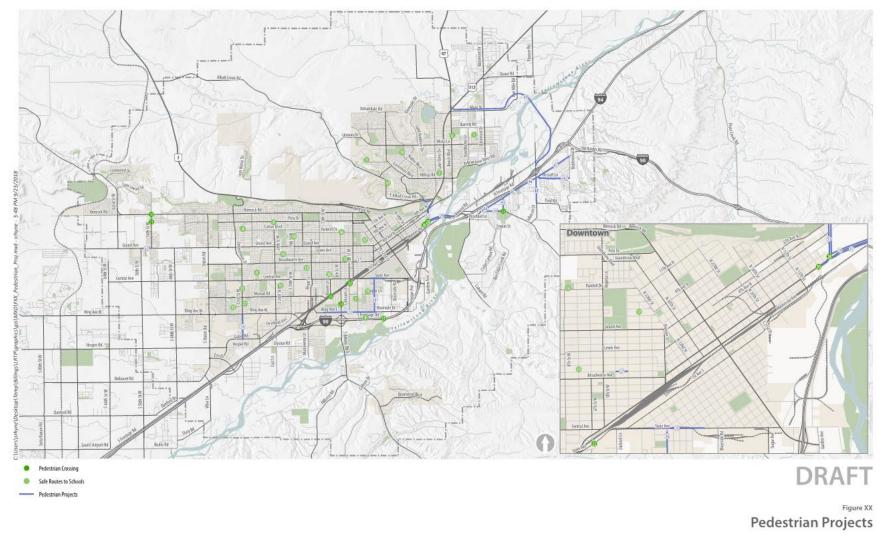
Congestion Management Projects

Introduction

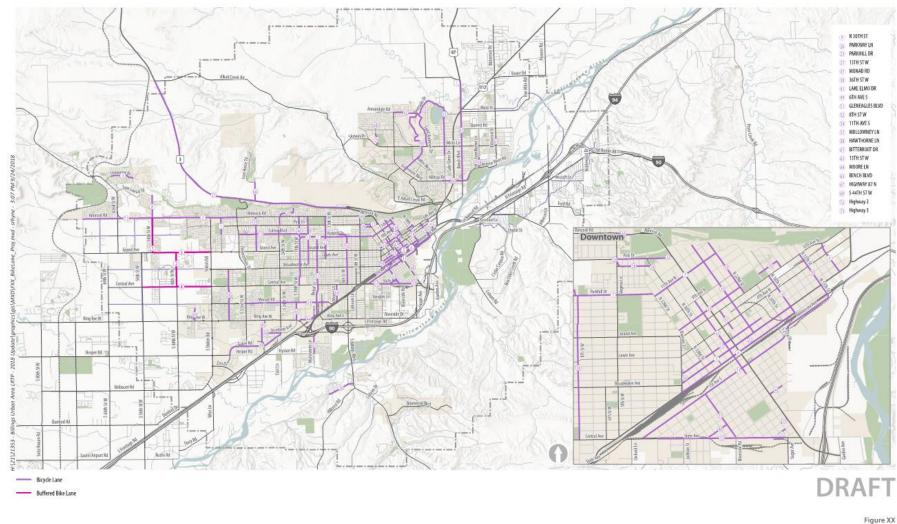
Background Draft Plan

Today's Goals

#### Draft Project List - Pedestrian Projects



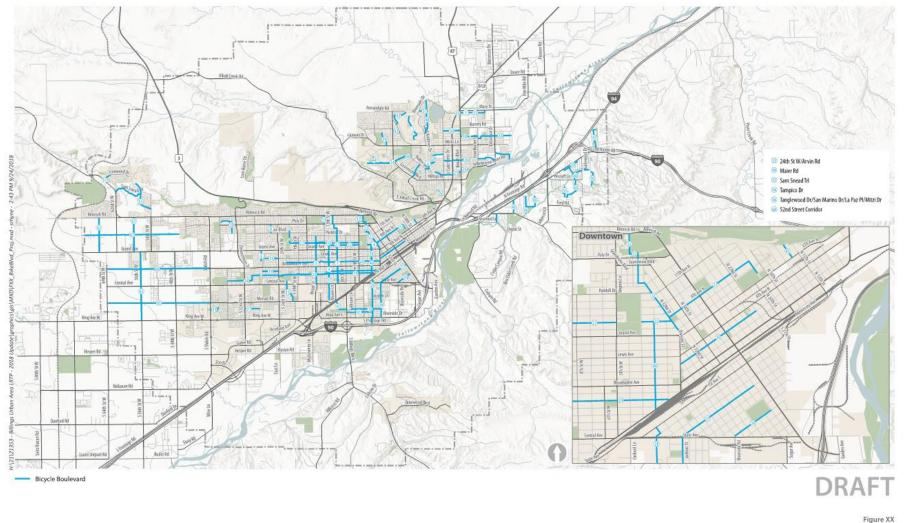
#### Draft Project List - Bicycle Lane Projects



**Bicycle Lane and Buffered Bike Projects** 

Introduction Background Draft Plan Today's Goals

#### Draft Project List - Bicycle Boulevard Projects



**Bicycle Boulevard Projects** 

Wrap-Up

#### Draft Project List - Multi-use Trail Projects

Project ID	Proposed Name	Length (Miles)	Project Description			Estimate Planning Level Cos		ost Reference <sup>1</sup>			
MT1	Audubon Conservation Education Center Connector Trail	0.5	Construct a multi-use trail from ACEC Trails to Mullowney Lane	ti-use trail from ACEC Trails to Mullowney Lane				neer's Estimate from ultant Team			
MT2	Audubon Conservation Education Center Trail	0.5	struct a multi-use trail from Riverfront Park to Josephine Crossing			\$456,695		ieer's Estimate from ultant Team			
MT3	Alkali Creek Trail	0.5	Extend trail from Swords Park northeast along Alkali Creek or Swords Lane to Main Street Pedestrian Underpass			\$250,000	Impr	of Billings Capital overnents Project, )15 - FY 2019 (8-11)	use trail from S 44th St W to Hoggens Slough	\$913,390	Engineer's Estimate from Consultant Team
MT4	Arnold Drain Trail	0.5	Construct a multi-use trail from Arnold Drain Connector to Grand Ave			\$456,695		ieer's Estimate from ultant Team	use trail from Interstate-90 to Shiloh Rd	\$5,480,337	Engineer's Estimate from Consultant Team
MT5	Arnold Drain/Shiloh Road Connector Trail	1	Construct a multi-use trail from Broadwater Ave to Shiloh Rd			\$913,390		ieer's Estimate from ultant Team	use trail from \$ 45th St W to Hogans, Slough	\$913,390	Engineer's Estimate from Consultant Team
MT6	BNSF Rail with Trail	15	Construct a multi-use trail from MRL Rail with Trail to Highway 3	truct a multi-use trail from MRL Rail with Trail to Highway 3				ieer's Estimate from ultant Team	use trail from BBWA Canal Trail to 48th St W	\$2,283,474	Engineer's Estimate from Consultant Team
MT7	Briarwood to Blue Creek School	1.5	Construct a multi-use trail from Briarwood Blvd to Blue Creek Schoo	Iti-use trail from Briarwood Blvd to Blue Creek School				ieer's Estimate from ultant Team	use trail from Interstate-90 to Highway 312	\$8,220,506	Engineer's Estimate from Consultant Team
MT8	Briarwood to Pictograph Caves	2.5	Construct a multi-use trail from Briarwood Blvd to Pictograph Caves State Park			\$1,370,084		ieer's Estimate from ultant Team	use trail from Extension of Existing Trail to Inner Belt Loop	\$913,390	Engineer's Estimate from Consultant Team
MT9	Canyon Creek	6	Construct a multi-use trail from Zoo Montana to BNSF Rail with Trail			\$3,288,202		neer's Estimate from ultant Team	use trail from 54th St W to Cove Ditch	\$1,370,084	Engineer's Estimate from Consultant Team
MT10	Castle Rock	1	Construct a multi-use trail from Governors Blvd to BBWA Canal	uct a multi-use trail from Governors Blvd to BBWA Canal				ieer's Estimate from ultant Team	use trail from Aronson Ave to Inner Belt Loop Trail	\$913,390	Engineer's Estimate from Consultant Team
MT11	Colton Connector	1	Construct a multi-use trail from 32nd St W to 38 St W	uct a multi-use trail from 32nd St W to 38 St W				neer's Estimate from ultant Team	use trail from Shiloh Rd to Big Ditch	\$1,096,067	Engineer's Estimate from Consultant Team
MT12	Cove Ditch	2	Construct a multi-use trail from Molt Rd to Hogans Slough	truct a multi-use trail from Molt Rd to Hogaறை Slough				neer's Estimate from ultant Team	use trail from Suburban Ditch to MRL Rail with Trail	\$913,390	Engineer's Estimate from Consultant Team
MT13	Downtown - Coulson Park Trail Connection	1	Extend trail from South 25th Street to 8th Ave. South to South 26th Street to Lillian Avenue and Coulson Park			\$1,000,000	Impr	of Billings Capital overnents Project,	use trail from 24th St W to 15th St W	\$913,390	Engineer's Estimate from Consultant Team
MT14	Four Dances Connector	1	Trail Construct a multi-use trail from Lockwood Trail to Four Dances Natu	ıral Area		\$548,034	Engir	)15 - FY 2019 (8-11) neer's Estimate from ultant Team	iegment up to standards and complete connection to Transtech. Center Trail	\$480,000	City of Billings Capital Improvements Project, FY 2015 - FY 2019 (8-11)
MT15	Heights BBWA	з	Construct a multi-use trail from Aronson Ave to Lake Elmo State Par	Lake Elmo State Park			Engir	neer's Estimate from ultant Team	use trail from Kiwannis Trail to Five Mile Creek	\$2,740,169	Engineer's Estimate from Consultant Team
MT16	Heights Upper Loop	4.5	Construct a multi-use trail from Yellowstone River to Alkali Creek Rd	from Yellowstone River to Alkali Creek Rd				neer's Estimate from ultant Team	use trail from Josephine Crossing Trail to Shiloh Rd Trail	\$4,566,948	Engineer's Estimate from Consultant Team
MT17	High Ditch	4	Construct a multi-use trail from Rimrock West Trail to Hogans Sloug	h		\$2,192,135	Cons	neer's Estimate from ultant Team neer's Estimate from	use trail from Mystic Park Trails to Riverfront Park Trails	\$1,500,000	City of Billings Capital Improvements Project, FY 2015 - FY 2019 (8-11)
MT18	Hogans Slough	5.5	Construct a multi-use trail from Shiloh Rd to BNSF Rail with Trail			\$3,014,186	Cons	ultant Team neer's Estimate from	use trail from Highway 3 to Poly Dr	\$913,390	Engineer's Estimate from Consultant Team
MT19	Inner Belt Loop	6.5	Construct a multi-use trail from Governors Blvd to Highway 3	1 111.20	Bridge	\$5,937,032		ultant Team		\$1,700,000	Engineer's Estimate from Consultant Team
				MT37	BRWA to S Trail	words Park	5.5	Construct a mult	i-use trail from Lillis Park to Aronson Ave	\$5,023,643	Engineer's Estimate from Consultant Team
				МТЗ8	Rim Top Trail from 27th Street West/Airport Road to Zigo; merman Trail Vicinity Downtown BBWA Corridor Trail/On Street Facilities 34th Street Pedestrian Bridge		3.5	New Trail along t	he Rims resulting from Highway 3 corridor study	\$1,200,000	City of Billings Capital Improvements Project, FY 2015 - FY 2019 (8-11)
				МТ39			1.5		rrough MSU-B Campus in alignment with MSU-B Master Plan and trail/on- ong Poly Dr. through Virginia Lane intersection to 13th/Poly Drive	\$210,000	City of Billings Capital Improvements Project, FY 2015 - FY 2019 (8-11)
				MT40			0.25	Construct a mult	i-use bridge to cross the tracks near 34th Street	\$2,000,000	City of Billings CTEP List

Introduction

Background Dr

Draft Plan Today's Goals Wrap-Up

#### **Draft Projects and Strategies - Other Modes**

#### Transit

- Increase funding through federal or local sources
- Improve equipment and facilities
- Service to Billings Heights by 2020
- Vehicle tracking and automatic fare collection by 2025
- Designated fixedroute bus stops by 2025

#### Truck

- Various highway projects:
  - Billings Bypass
  - I-90 Yellowstone River Bridge
  - Inner Belt Loop
- Widenings and reconstructions throughout the Billings urban area

#### Rail

- Crossing studies at 27<sup>th</sup> Street and Moore Lane
- Improve underpasses at 21<sup>st</sup> Street and 13<sup>th</sup> Street
- Coordinate rail infrastructure improvements with Lockwood

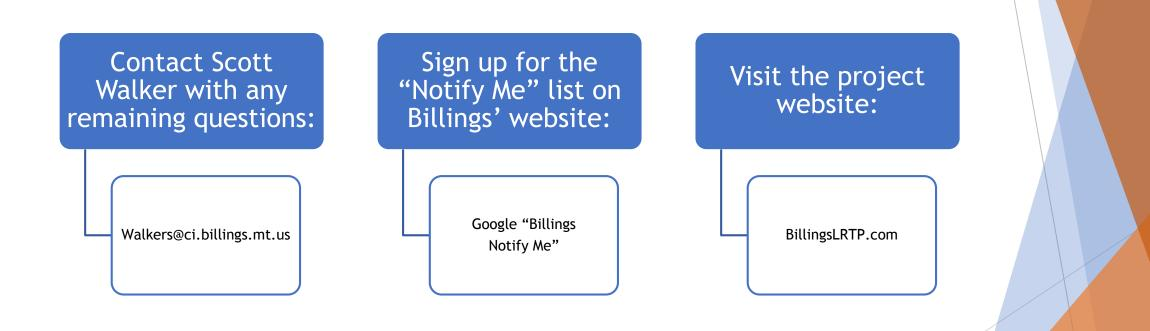
#### Today's Goals

- View display boards and chat with us about any information or viewpoints on the transportation system you'd like to discuss
- Provide project list feedback
  - Sort projects by mode or area of town; you don't need to examine every project

#### Project Team Next Steps

- Review and address comments received from the public on the Draft LRTP
- Finalize the LRTP for plan adoption
- Coordinate plan adoption process
  - October 30, 2018 Policy Coordinating Committee

#### How to stay involved



Introduction Background Draft Plan Today's Goals

#### Thank You For Your Time

Please review the boards around the room and provide project list feedback

Introduction Background Draft Plan Today's Goals

# proposed projects in the following areas:

- Streets and Highways
- Pedestrians and Bicyclists
- Transit, Rail, and Truck

## Who Is Involved?





The primary sounding board is the Steering Committee (SC), which includes representatives from the above agencies. Public involvement is a major contributor to the plan development.

The consultant team for the project includes Kittelson & Associates, Inc. and DOWL.





Thank you for attending tonight's open house for the Billings Urban Area Long Range Transportation Plan. The purpose of this open house is to give you an opportunity to learn about the draft plan, review technical information, and provide feedback on



















## Safety

Develop a safe transportation system

## **Functional Integrity and** Efficiency

Optimize, preserve, and enhance the existing transportation system

## **Prioritized Improvements**

Identify and prioritize projects that mitigate deficiencies, maximize the use of existing facilities, and balance anticipated needs with available funding

## Environment

Develop a transportation system that protects the natural environment and promotes a healthy, sustainable community

# 









## **Public Transit and** Transportation

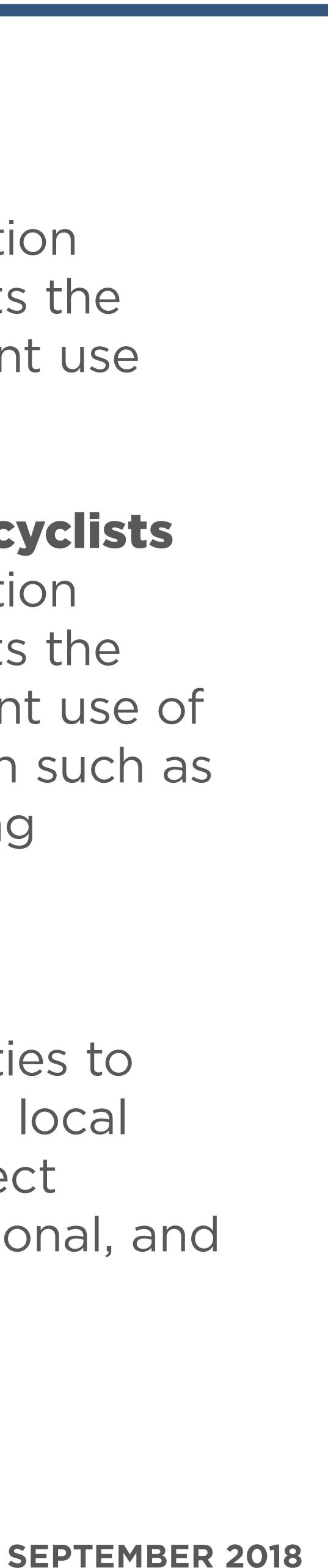
Create a transportation system that supports the practical and efficient use of transit

## **Pedestrians and Bicyclists**

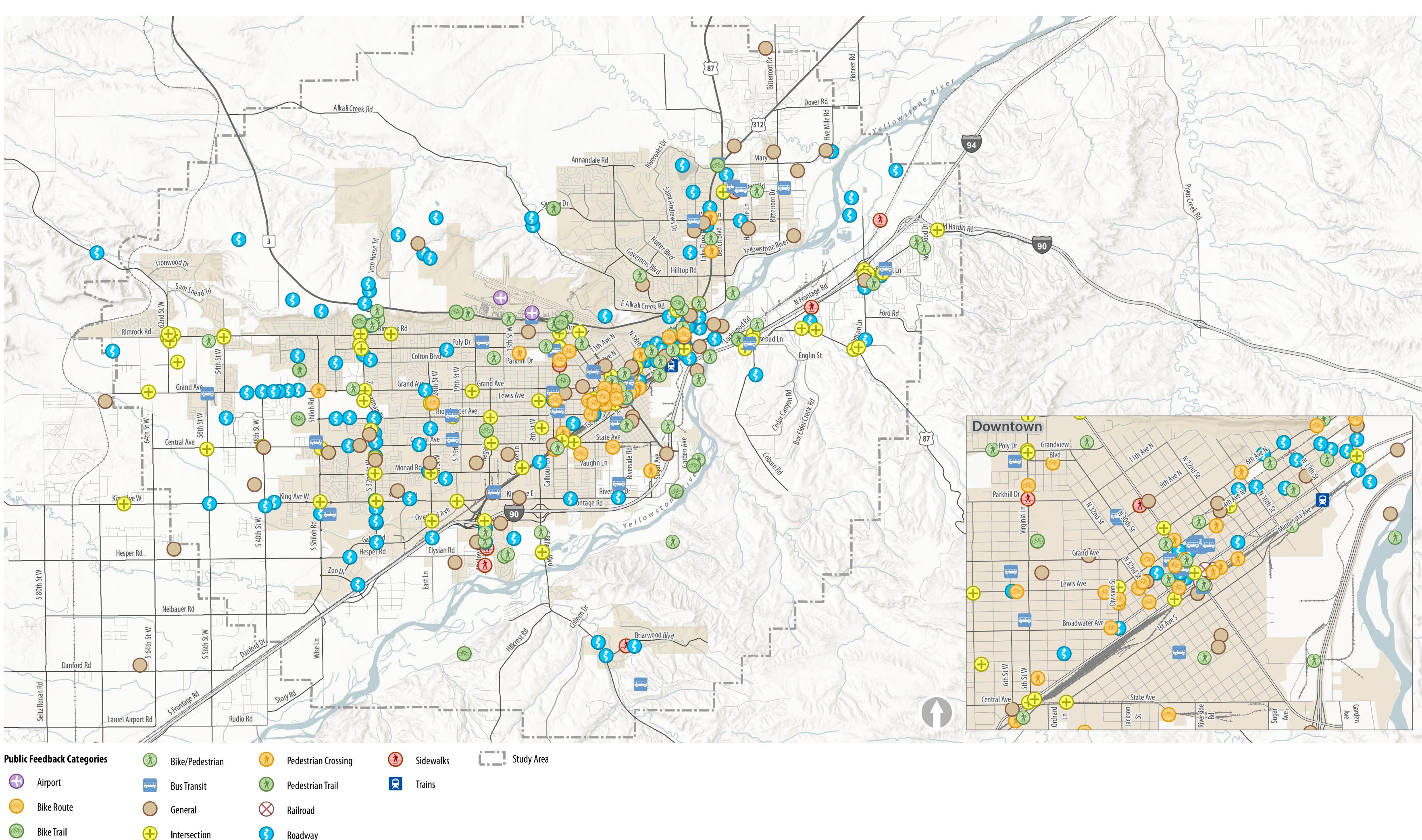
Create a transportation system that supports the practical and efficient use of active transportation such as walking and bicycling

### **Economic Vitality**

Ensure adequate transportation facilities to support the existing local economy and connect Billings to local, regional, and national commerce



# **NEEDS AND OPPORTUNITIES FROM PUBLIC COMMENTS**

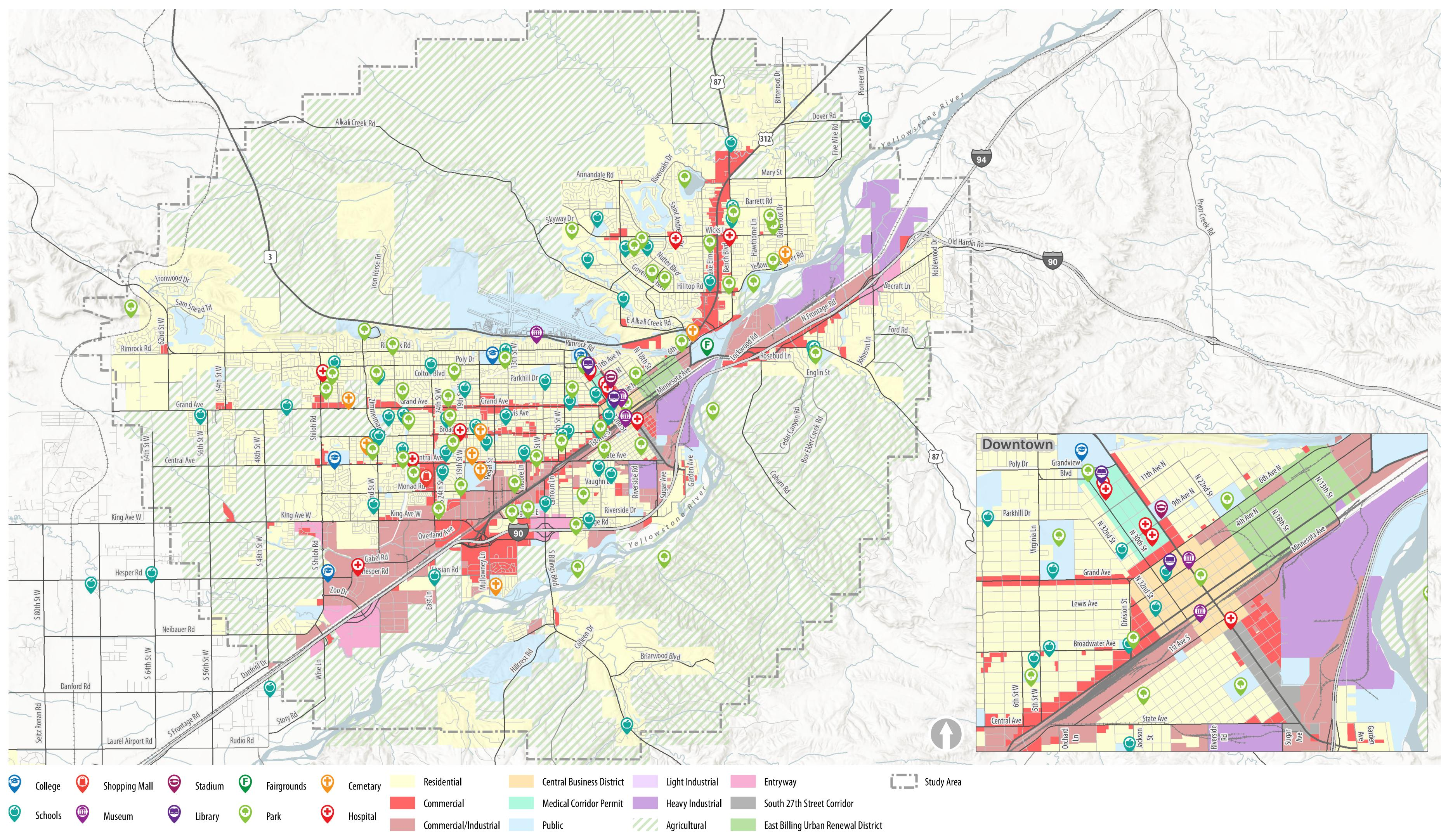


369 total comments 112 on Roadways 68 on Intersections

50 on Bicycle/ Pedestrian 28 on Bicycles

25 on Pedestrians 5 on Rail 2 on the Airport 46 on General 33 on Transit **SEPTEMBER 2018** 

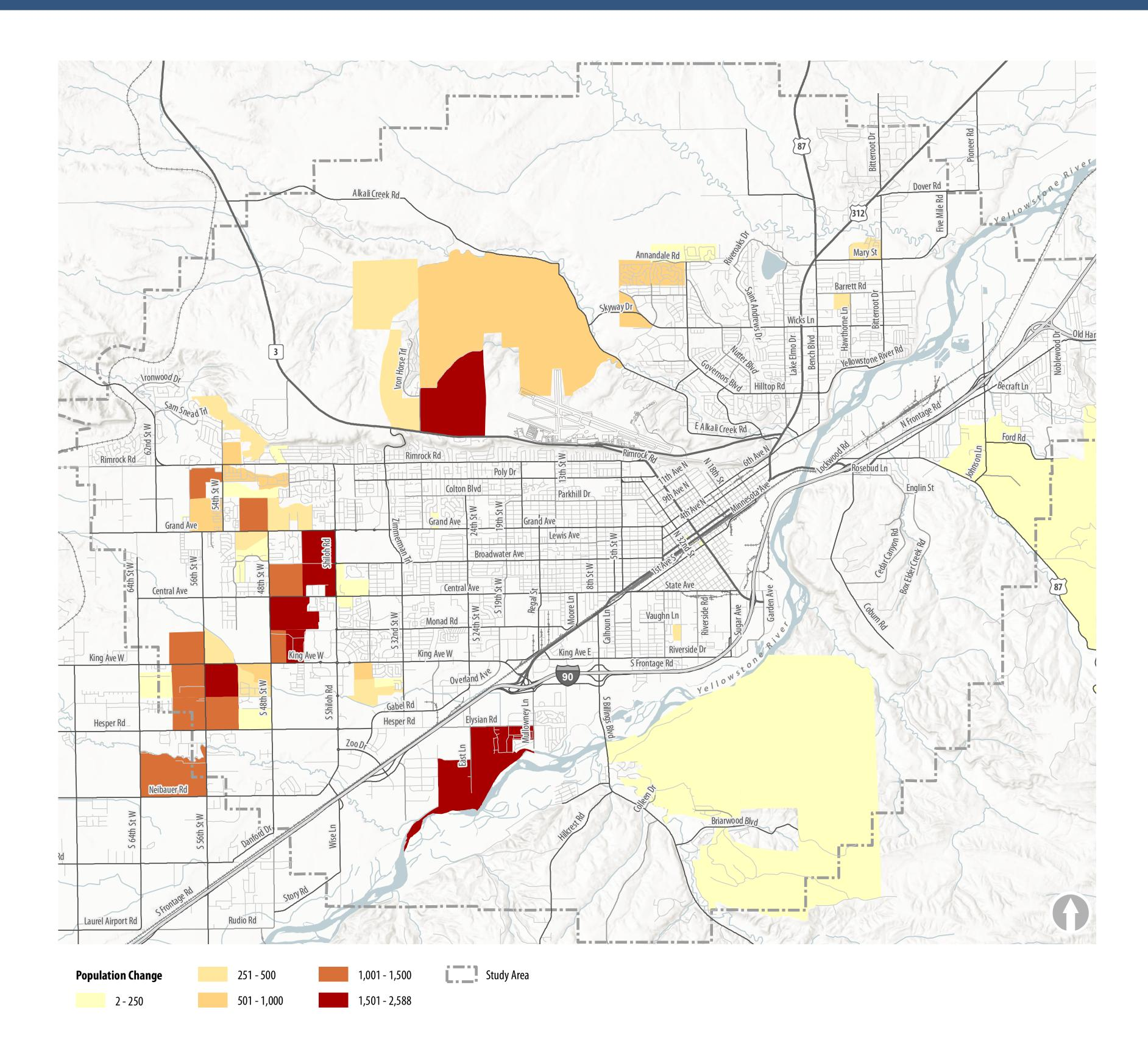




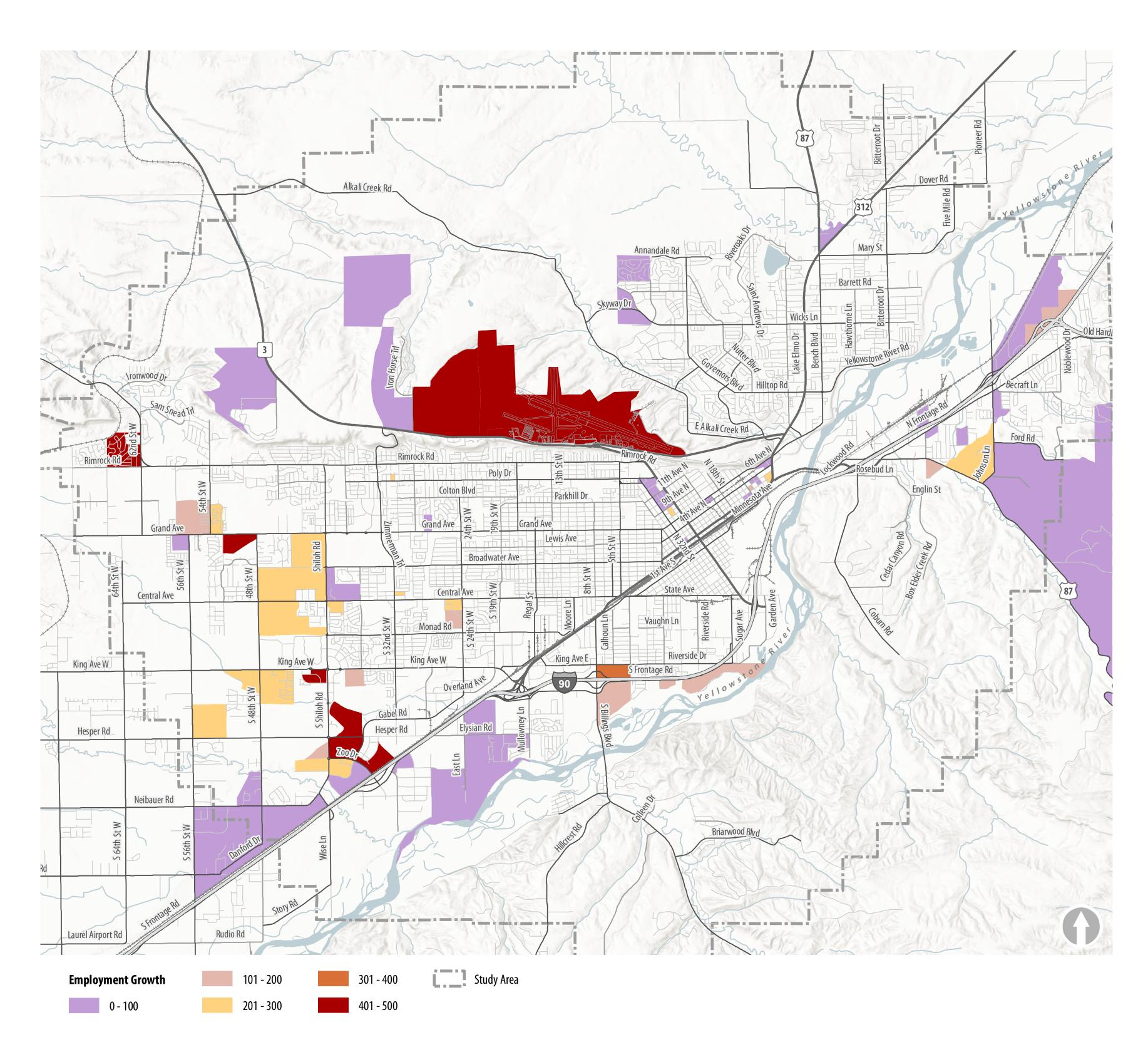
# EXISTING LAND USE

**SEPTEMBER 2018** 

## **PROJECTED POPULATION AND EMPLOYMENT GROWTH BY 2040**



Population projected to grow by 33.6% by 2040 2040 population projection = 170,000

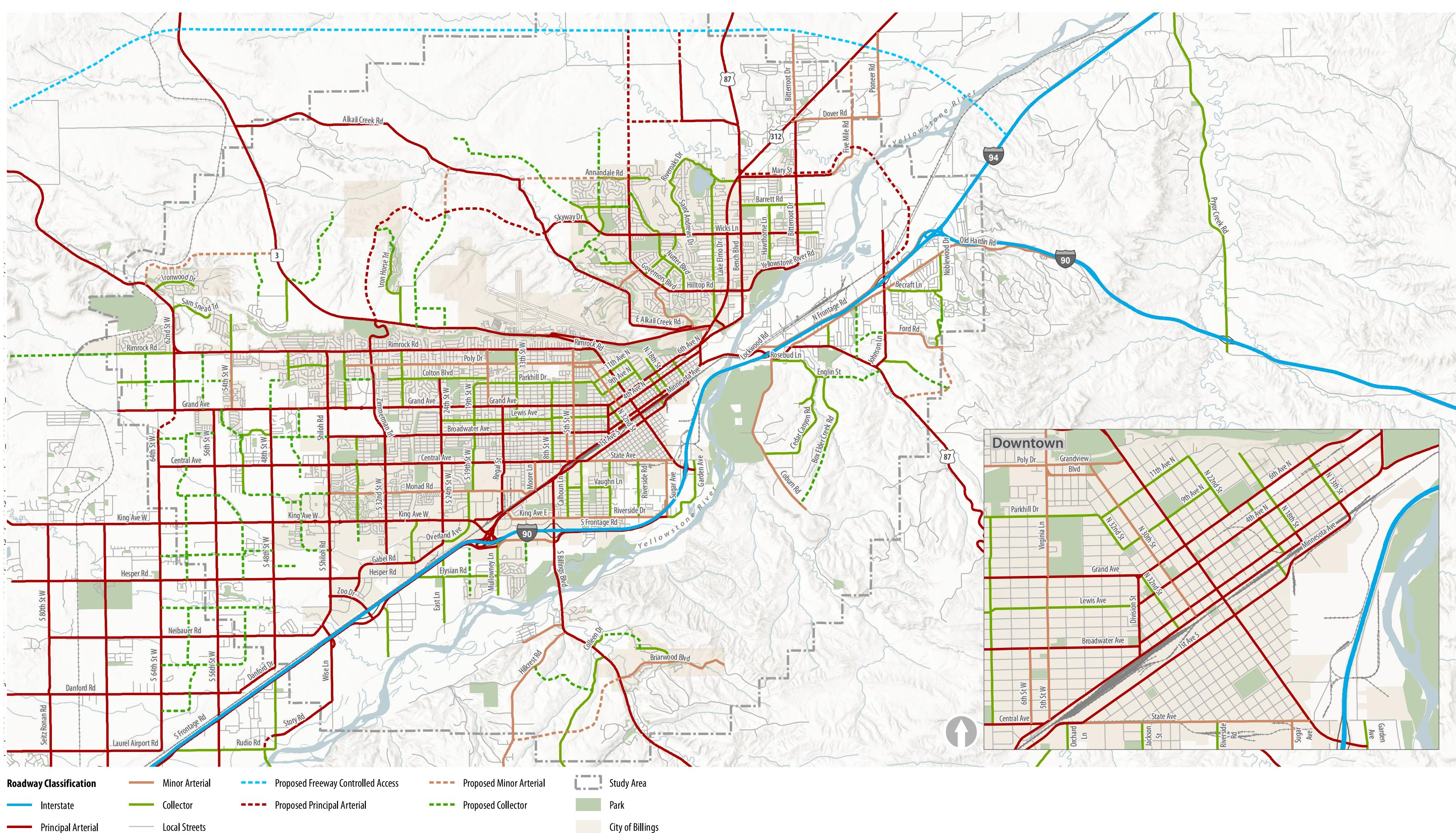


Employment projected to grow by 34.3% by 2040 2040 jobs projection = 104,000



**SEPTEMBER 2018** 





Note: This functional classification map does not represent the federally approved system.

970 Miles of roads 18 Roundabouts 173 Signalized intersections

# FUNCTIONAL CLASSIFICATION

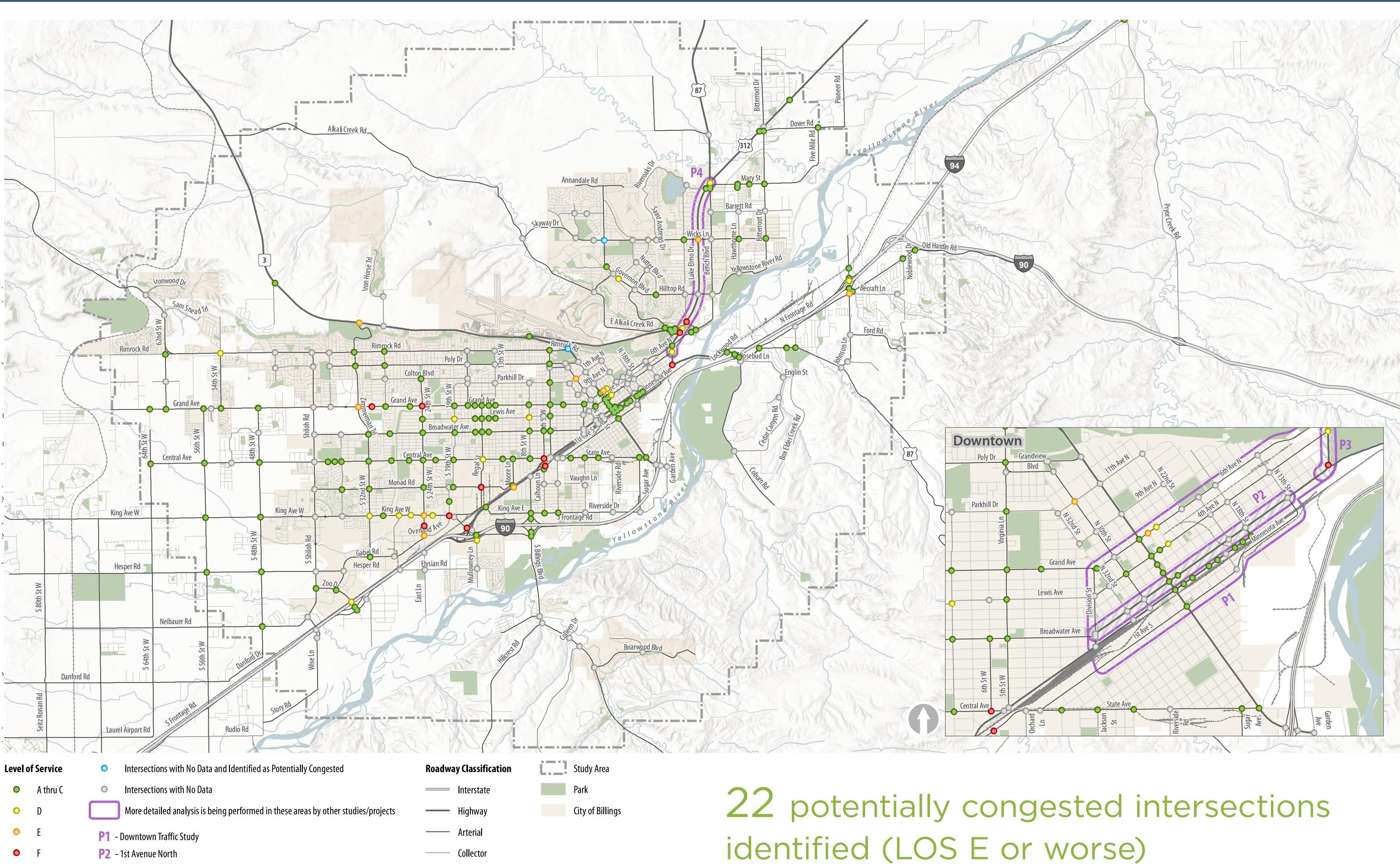
City of Billings

Freeways serve high speed, long distance travel movements and provide

limited access to adjacent lands. Arterials serve higher volumes of traffic, particularly through-traffic, at higher speeds.

Collectors carry locally generated traffic at lower speeds. **SEPTEMBER 2018** 

## **EXISTING CONDITIONS AND LEVEL OF SERVICE**

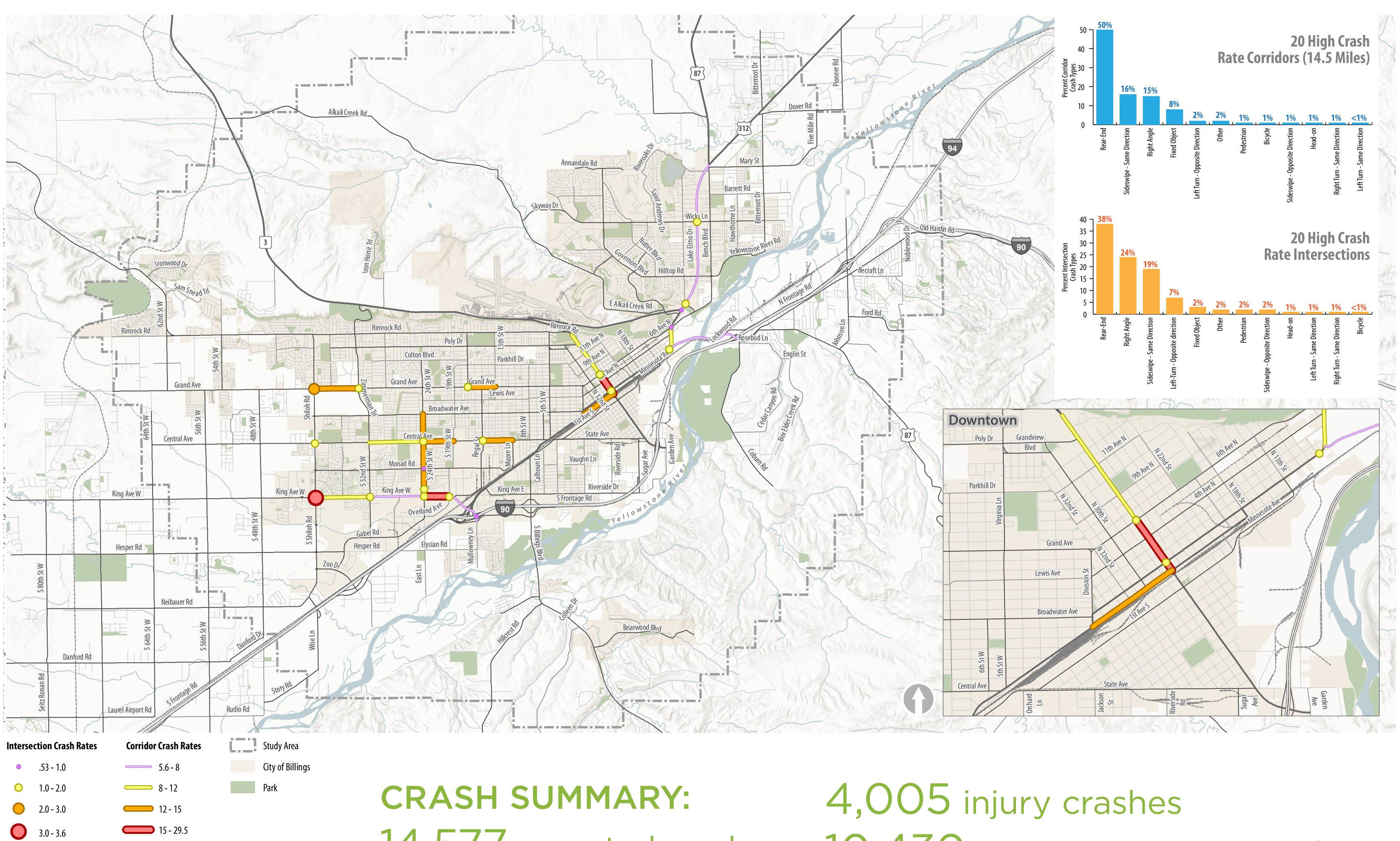


- - P2 1st Avenue North
  - P3 1st Avenue N / Expo

\_\_\_\_\_ local

## **SEPTEMBER 2018**

## INTERSECTIONS AND CORRIDORS WITH HIGH CRASH RATES



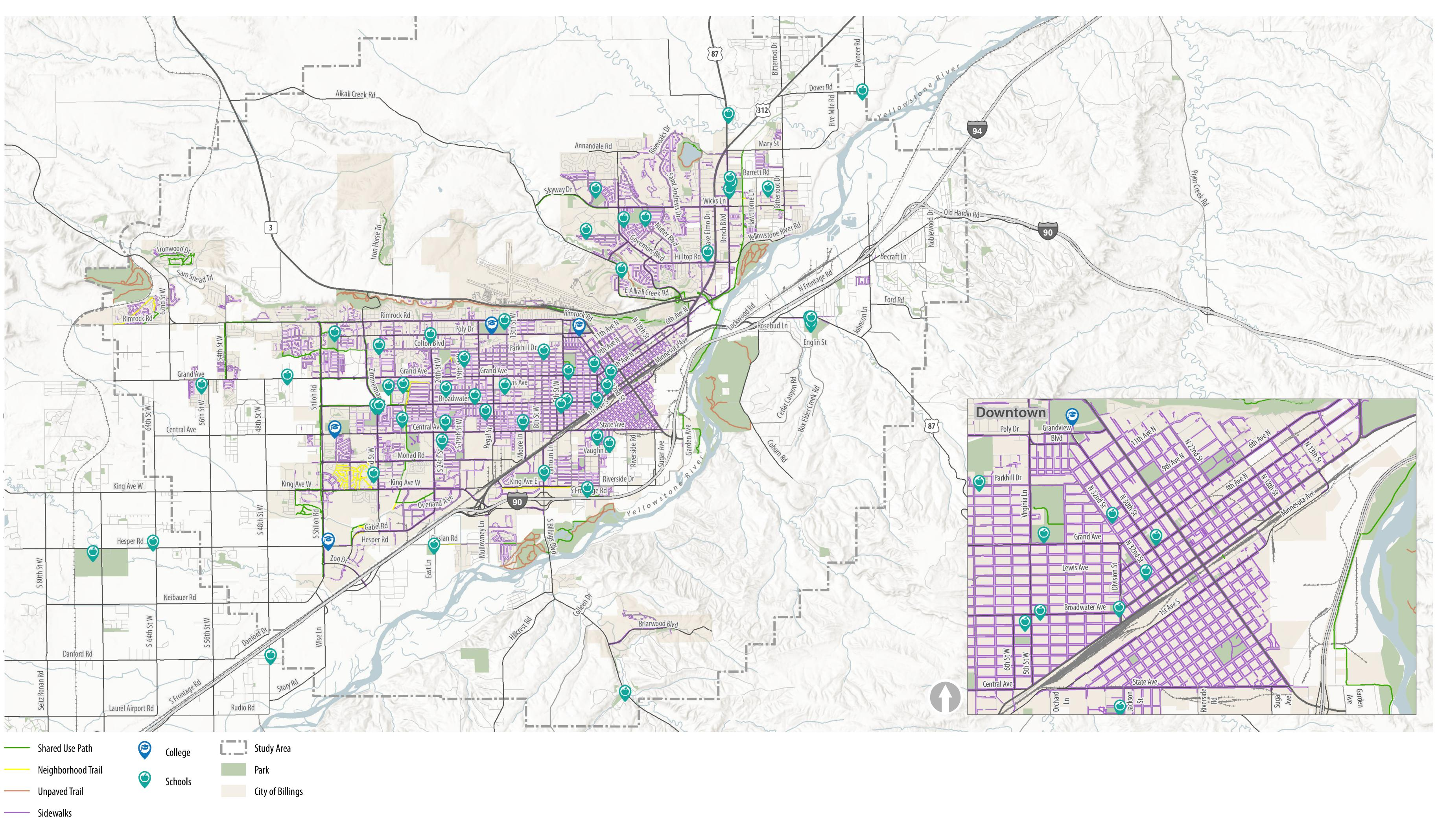
14,5// reported crashes between 2013 and 2017 42 fatal crashes

10,430 property damage only crashes 210 pedestrian crashes (8 fatal) 140 bicycle crashes (1 fatal)

## **SEPTEMBER 2018**



# **EXISTING PEDESTRIAN AND TRAIL FACILITIES**



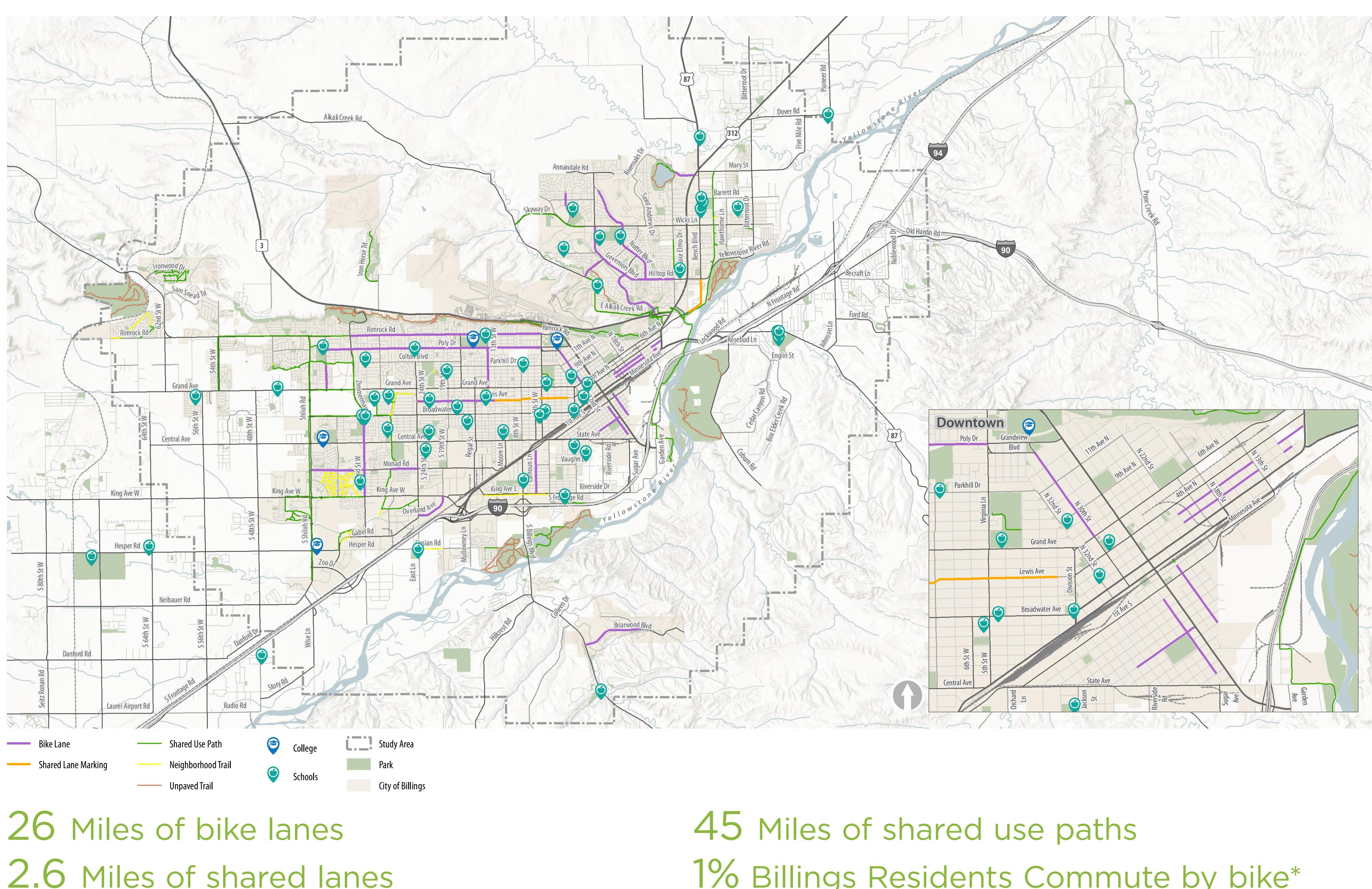
660 Miles of sidewalks 11 Miles of neighborhood trails

45 Miles of shared use paths 3.2% Billings residents commute by walking\*



\*2016 ACS Data **SEPTEMBER 2018** 

# **EXISTING BIKEWAYS AND TRAIL FACILITIES**



11 Miles of neighborhood trails

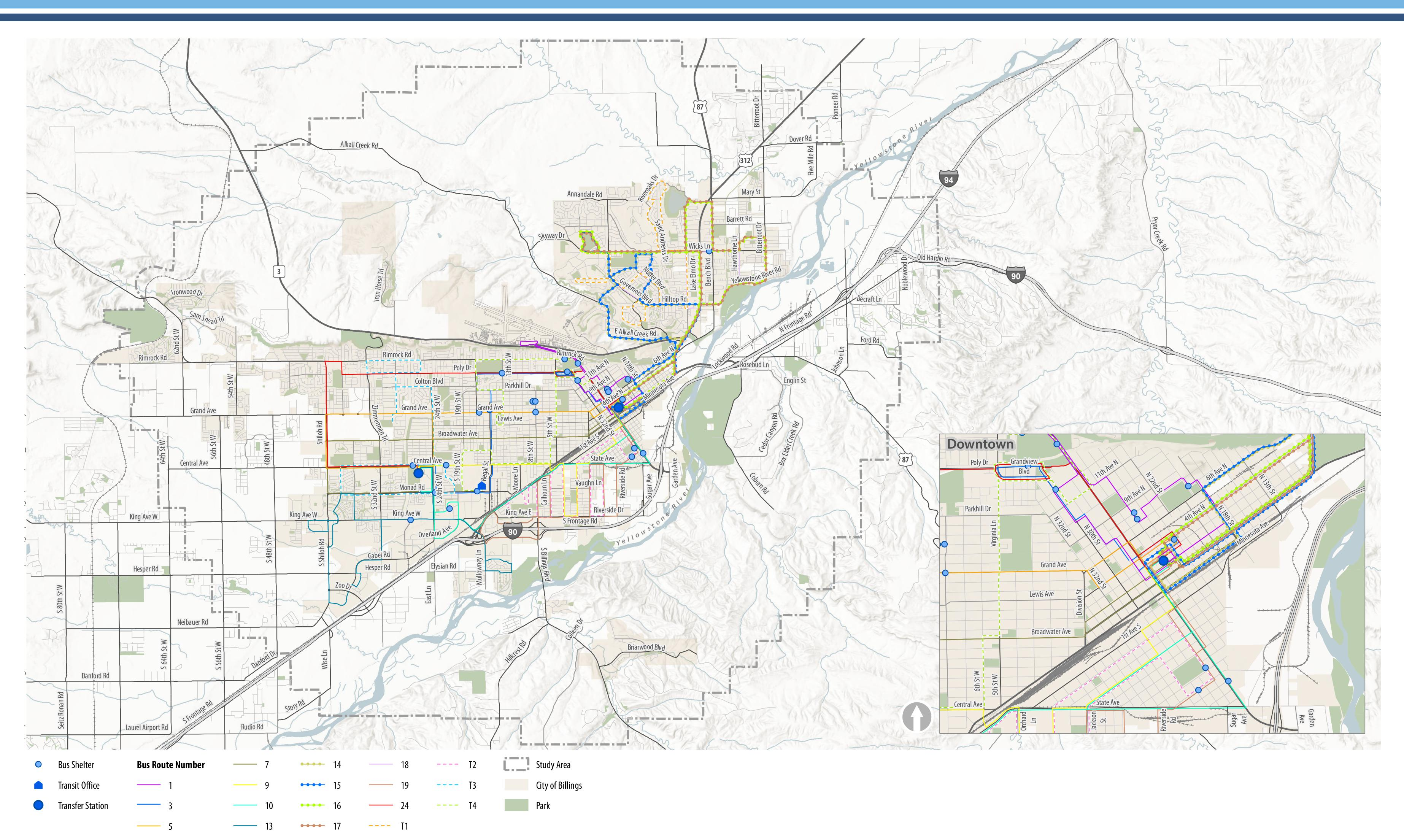


1% Billings Residents Commute by bike\*

## \*2016 ACS Data **SEPTEMBER 2018**







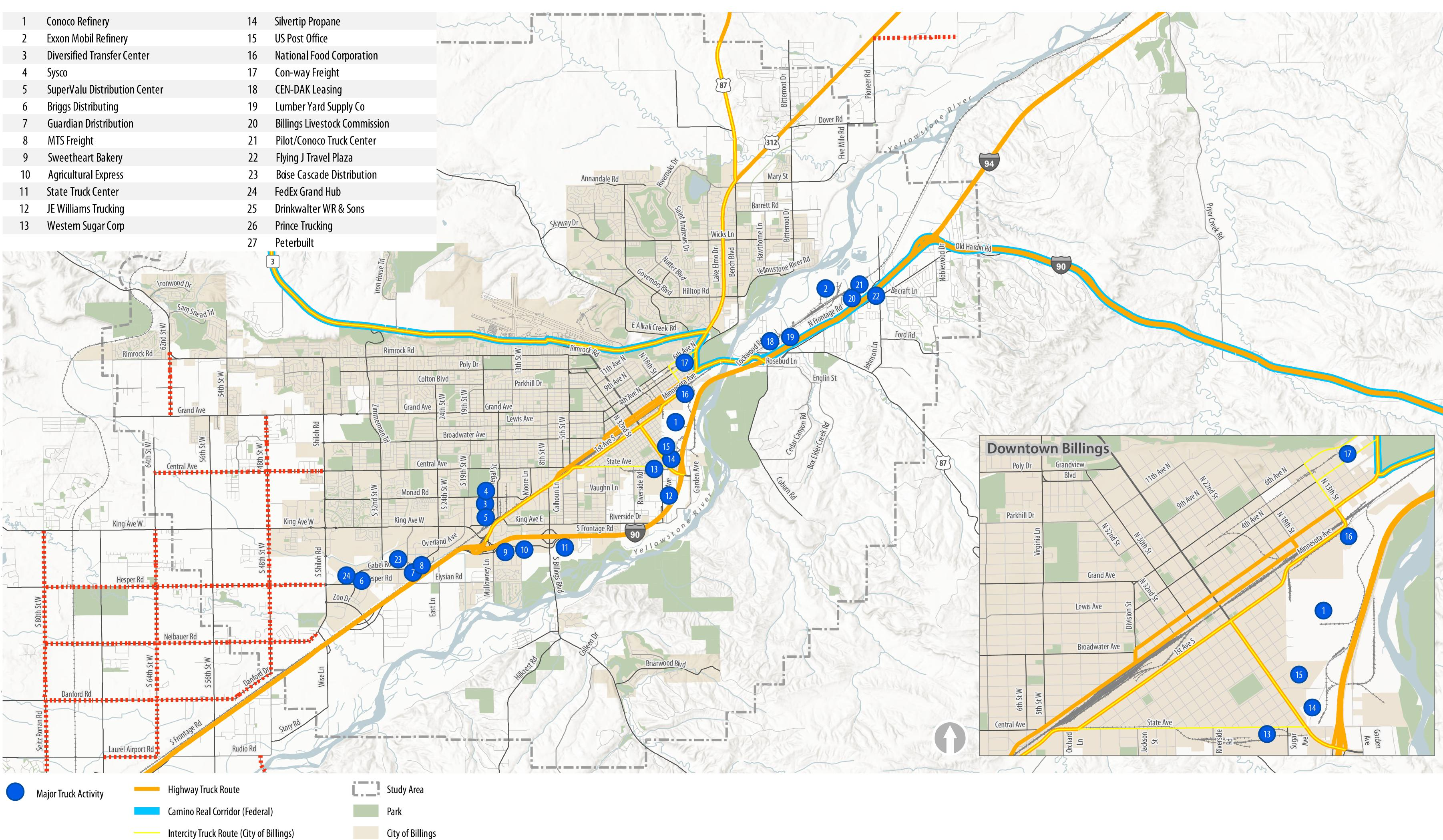
18 Routes 1% Billings Residents Commute by bus\* \*2016 ACS Data

# EXISTING BUS ROUTES

5:50a-6:50p Weekday hours 8:10a-5:45p Saturday hours



## **EXISTING TRUCK ROUTES, RESTRICTIONS, AND LOCAL GENERATORS**



29.8 Million tons of freight moved by truck in Montana in 2016

**Restricted Truck Routes (Yellowstone county)** 

# hubs in state

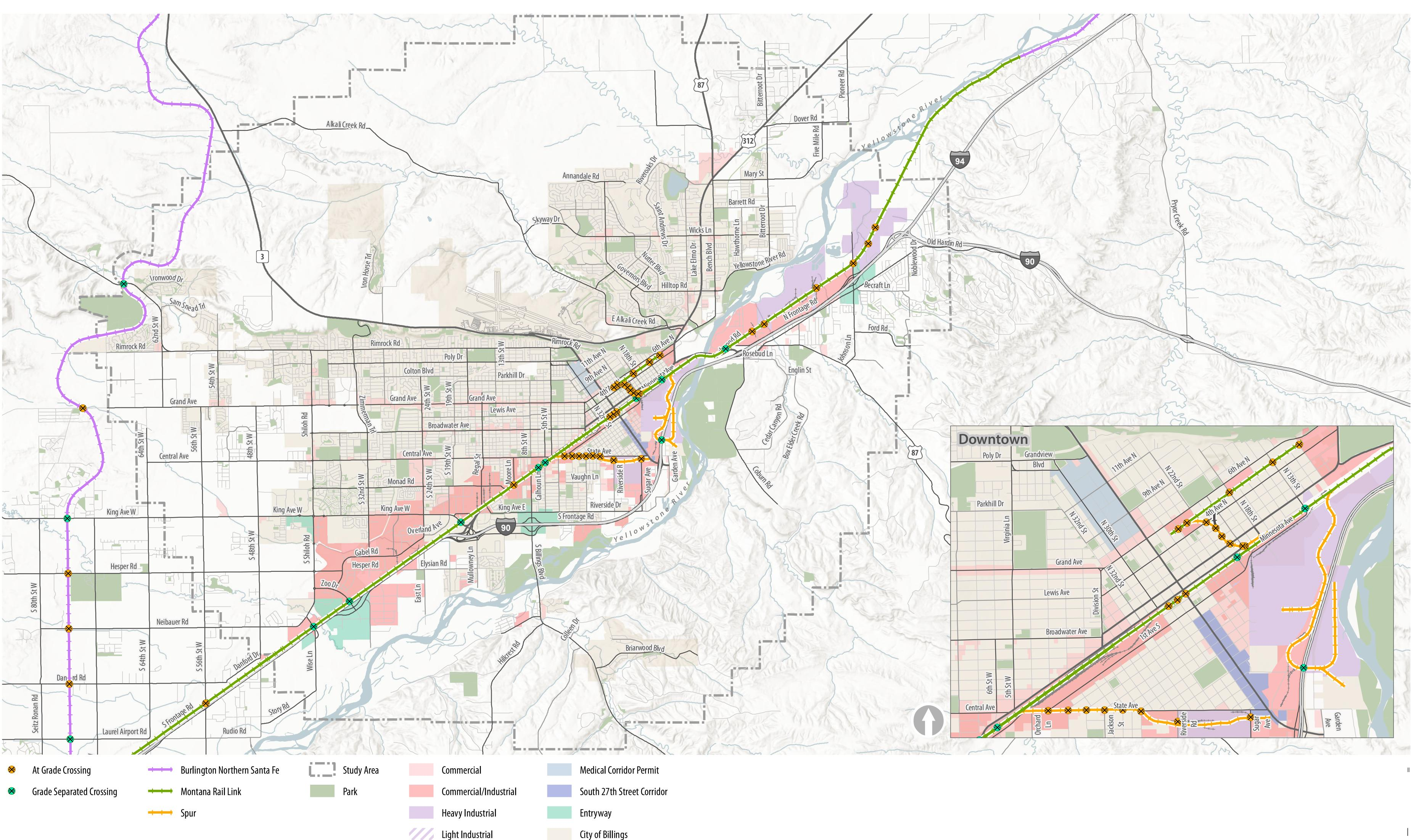
Billings urban area among busiest truck

**SEPTEMBER 2018** 









34 at-grade railroad crossings

# EXISTING RAILROAD FACILITIES

- Light Industrial

12 grade-separated railroad crossings

**SEPTEMBER 2018** 

## **Stay Involved**

- website: http://ci.billings.mt.us/ project website at www.billingslrtp.com
- Sign up on the "Notify Me" list on the City's Check back frequently for updates on our • Contact Scott Walker (MPO) at
- 406.657.8246 or via email at walkers@ ci.billings.mt.us

All displays and handouts from tonight will be posted on the project website at www.billingslrtp.com for review and comment.

## 

## What is Next?

## Thank you for participating!



 Review and address comments received from the public on the Draft LRTP Finalize the LRTP for plan adoption Coordinate the plan adoption process in October 2018





## **Project Tables**

Table 5.6 Roadway Projects

Project ID	Proposed Name	Length (miles)	Project Description	System	Estimated Planning- Level Cost <sup>1</sup>	Cost Reference
R1	Grand Avenue - 17th St W to 24th St	0.8	Reconstruct to a 5-lane urban roadway	Primary	\$10,200,000	Proposed by Consultant Team
R2	32nd Street West - King Ave West to Gabel Rd	0.8	Reconstruct to a 3-lane urban roadway	Primary	\$4,100,000	City of Billings Capital Improvement Program, FY 2019-2023
R3	Old Hardin Road - Lockwood Interchange to Johnson Ln	2.4	Reconstruct to a 3-lane urban roadway	Primary	\$5,700,000	Proposed by Consultant Team
R4	Zimmerman Trail	1	Roadway Improvements	Secondary	\$5,493,311	Billings Urban Area Transportation Improvement Program, FY 2017-2021
R5	Wicks Lane (Main to Hawthorne)	0.5	Reconstruct to a 3-lane urban roadway (includes Bitterroot)	Secondary	\$300,000	City of Billings Capital Improvement Program, FY 2019-2023
R6	I-90 Yellowstone River - Billings	0.2	Replace bridges	Interstate	\$72,160,000	Billings Urban Area Transportation Improvement Program, FY 2017-2021
R7	Inner Belt Loop - Alkali Creek Rd to Highway 3	5	Construction of a new road from Alkali Creek Road to Highway 3.	Primary	\$7,000,000	City of Billings Capital Improvement Program, FY 2019-2023
R8	1st Avenue South- Minnesota Avenue - 21st St to N 13th St	0.6	Reconstruct to urban roadway	Secondary	\$1,000,000	Proposed by Consultant Team
R9	Pemberton Lane - BBWA to Lake Elmo Dr	0.5	Reconstruct to urban roadway	Local	\$2,900,000	Proposed by Consultant Team
R10	Broadwater Avenue – BBWA to Shiloh Rd	1.5	Reconstruct to urban roadway	Primary	\$4,000,000	Proposed by Consultant Team
R11	Central Avenue – 19th Ave to 6th Ave	4.3	Road diet to 3 lanes	Secondary	\$1,000,000	Proposed by Consultant Team
R12	48th Street West – King Ave to Grand Ave	2	Reconstruct – cross section to be determined	Secondary	\$5,500,000	Proposed by Consultant Team
R13	King Avenue East – Orchard Ln to Sugar Ave	1.7	Reconstruct to a 3-lane urban roadway	Primary	\$1,528,586	City of Billings Capital Improvement Program, FY 2019-2023

FILENAME: H:\21\21353 - BILLINGS URBAN AREA LRTP - 2018 UPDATE\DRAFT CHAPTERS\05 - STREETS AND HIGHWAYS\PROJECT TABLES.DOCX

				r		
	Billings Bypass - Five Mile Road		New roadway and intersection improvements	Primary	\$4,500,000	
	Billings Bypass -			Filliary	,,,,,,,,,,,,,,,,,,,,,,,,,,,,,,,,,,,,,	-
1	Yellowstone River		New roadway and bridge	Primary	\$52,760,000	
	Billings Bypass - RR			,		
	O'pass		New roadway and overpass	Primary	\$14,400,000	
	Billings Bypass - Johnson					
	Ln Interchange - RR			_		
	O'Pass		New roadway and overpass	Primary	\$8,700,000	
	Billings Bypass - Five Mile		New readury and intersection improvements	Drimory	¢16,000,000	Billings Urban Area
	Road to US 87 Billings Bypass - Johnson		New roadway and intersection improvements	Primary	\$16,000,000	Transportation Improvement Program, FY
R14	Lane Interchange		New interchange, roadway, and intersection imrovements	Primary	\$25,800,000	2017-2021
	N 21st Street – Montana				\$23,000,000	Proposed by Consultant
R15	Ave to 1st Ave S	0.1	Reconstruct railroad underpass	Secondary	\$3,052,000	Team
	N 13th Street – 1st Ave N					Montana Department of
R16	to Minnesota Ave	0.1	Reconstruct railroad underpass	Secondary	\$18,400,000	Transportation
						Billings Urban Area
						Transportation
D47	27th Street – 1st Ave S to	2.00	Clearl Outlinite the Attlino rate - ADA Concern Citize all a	Dimension	¢15 200 000	Improvement Program, FY
R17	Airport Rd	2.99	Signal Optimization, Mill Overlay, ADA Corners, Sidewalks	Primary	\$15,300,000	2017-2021 Billings Urban Area
						Transportation
						Improvement Program, FY
R18	Main St - Billings	3.7	Pavement preservation with ADA work	Primary	\$5,735,460	2017-2021
						Billings Urban Area
						Transportation
	1st Avenue North -					Improvement Program, FY
R19	Division St to Main St	2	Reconstruct existing cross section	Primary	\$14,500,000	2017-2021
	Highway 3 to Molt Road					Molt Road Study / Public
R20	Connection	2.6	Construct a new Roadway connecting Highway 3 to Molt Road	Primary	\$11,605,115	comment
	Hawthorne Lane					City of Billings Capital Improvement Program, FY
R21	Reconstruction	0.6	Reconstruct the roadway between Yellowstone River Road and Wicks Lane	Local	\$1,000,000	2015-2019
		0.0		20001	+ 1,000,000	City of Billings Capital
	Lincoln Lane					Improvement Program, FY
R22	Reconstruction	0.6	Reconstruct the roadway between Bench Boulevard and Conway	Local	\$1,000,000	2015-2019
						City of Billings Capital
	Daniel Street					Improvement Program, FY
R23	Reconstruction	1	Reconstruct the roadway between Monad Road and King Avenue	Secondary	\$2,800,000	2015-2019
						Billings Urban Area
						Transportation
R24	Zimmerman Trail	0.6	Rockfall Mitigation	Primary	\$988,521	Improvement Program, FY 2017-2021
112-4		0.0		i i i i i ai y	γJ00,J21	Billings Urban Area
						Transportation
						Improvement Program, FY
R25	Various Projects	N/A	Pavement Preservation	N/A	Per Project	2017-2021

						Billings Urban Area
						0
						Transportation
<b>D</b> 26	MDT Preventive				D. D. Stat	Improvement Program, FY
R26	Maintenance	N/A	Pavement Preservation	N/A	Per Project	2017-2021
						Billings Urban Area
						Transportation
						Improvement Program, FY
R27	Billings - NW	N/A	Pavement Preservation	N/A	\$5,035,360	2017-2021
						Billings Urban Area
						Transportation
	Airport Rd - Zimmerman					Improvement Program, FY
R28	Trail	N/A	Pavement Preservation	Primary	\$2,303,073	2017-2021
						Billings Urban Area
						Transportation
	6th Ave N - 27th to 32nd					Improvement Program, FY
R29	(Blgs)	0.4	Pavement Preservation	Primary	\$657,238	2017-2021
				ŕ		Billings Urban Area
						Transportation
						Improvement Program, FY
R30	Division Street - Billings	0.5	Pavement Preservation	Primary	\$686,445	2017-2021
		0.0	Annual Program responsible for crack sealing, overlay, and chip seals of	· · · · · · · · · · · · · · · · · · ·	<i>ç</i> ccc) 110	
			various streets throughout the City. BARSAA funding will be used in PAVER			City of Billings Capital
			replacing some of the previously approved gas tax funding. The savings in gas			Improvement Program, FY
R31 - A	PAVER Program	N/A	tax funding will be used for the Inner Belt Loop project.	N/A	\$14,725,000	2019-2023
K31-A		N/A		N/A	\$14,725,000	City of Billings Capital
	Travel Corridor					, ,
D22 A		N1/A	Ensine will be done within Dublic Works	NI / A	¢400.000	Improvement Program, FY
R32 - A	Coordination	N/A	Engineering will be done within Public Works.	N/A	\$400,000	2019-2023
						City of Billings Capital
	Misc. curb, gutter, and					Improvement Program, FY
R33 - A	sidewalk	N/A	Annual replacement and infill program of curb, gutter, and sidewalk	N/A	\$3,825,000	2019-2023
						City of Billings Capital
			Replace handicapped ramps in accordance with the signed agreement			Improvement Program, FY
R34 - A	Annual ADA Replacement	N/A	between the City of Billings and the Department of Justice	N/A	\$1,250,000	2019-2023
						City of Billings Capital
			This project will provide SID funding for Public Work's property that may be			Improvement Program, FY
R35 - A	Annual SID Contribution	N/A	included in an SID for a given year.	N/A	\$6,650,000	2019-2023
			Snow melting system to melt some of the snow hauled from the City's streets.			City of Billings Capital
			Additional funding in FY 2019 will allow development of a storage and melting			Improvement Program, FY
R36 - A	Snow Melt Facility	N/A	location in addition to the other sites that will be used.	N/A	\$1,200,000	2019-2023
				1		City of Billings Capital
						Improvement Program, FY
R37	Mullowney Lane	0.8	Road reconstruction south of Midland Road	Secondary	\$4,100,000	2019-2023
	,			,,	. , ,	City of Billings Capital
	Hallowell Lane					Improvement Program, FY
R38	Improvements	1	Reconstruct to urban roadway	Secondary	\$1,781,058	2019-2023
		-		cecondary	<i> </i>	City of Billings Capital
	SBURA Unimproved					Improvement Program, FY
R39 - A	Streets Improvements	N/A		N/A	\$1,500,000	2019-2023
NJJ - A	Succes improvements	N/A		iv/n	000,000	2015-2025

R40	King Ave E	0.47	Pavement Preservation	Primary	\$100,000	MDT Committed Projects
	Grand - 24th to			,	, ,	,
R41	Zimmerman	1.17	Pavement Preservation	Primary	\$1,350,000	MDT Committed Projects
R42	Hardin Road	2.08	Pavement Preservation	Secondary	\$240,000	MDT Committed Projects
R43	Shiloh Road	1.99	Pavement Preservation	Primary	\$60,000	MDT Committed Projects
R44	Blue Creek Road	2.59	Pavement Preservation	Primary	\$881,000	MDT Committed Projects
R45	Billings Blvd	0.2	Pavement Preservation	Primary	\$60,000	MDT Committed Projects
	Highway 3 Widening -					Highway 3 Corridor
R46	Zimmerman to Apache	2	Widen Highway 3 from Zimmerman Trail to Apache Trail with TWLTL	Primary	\$2,600,000	Planning Study
	Highway 312 Capacity					
	Improvements - Shoulder					Old Highway 312 Corridor
R47	Widening	2.5	Shoulder Widening	Primary	\$341,000	Study
	Highway 312 Capacity					
	Improvements - Three-					Old Highway 312 Corridor
R48	lane Section	0.4	Three-lane section, including bridge replacement at seven mile creek	Primary	\$450,000	Study
	Highway 312 Pavement					Old Highway 312 Corridor
R49	Preservation	2.3	Pavement Preservation	Primary	\$2,000,000	Study
	Highway 312 Traffic					
	Control Devices and				\$3500 per	Old Highway 312 Corridor
R50	Safety/Warning Features	N/A	Signing	Primary	assembly	Study
						2016 West End
	Grand Ave - Shiloh Rd to					Multimodal Planning
R51	62nd St West	2.8	Widening/Reconstruction (5-lane section)	Primary	\$11,000,000	Study
						2016 West End
	Rimrock Rd - Shiloh Rd to					Multimodal Planning
R52	62nd St West	2.8	Widening/Reconstruction (5-lane section/3-lane section)	Primary	\$10,300,000	Study
1	King Ave West - MT					2016 West End
	Sapphire Dr to 64th St			<u>.</u>	40.000.000	Multimodal Planning
R53	West	2.6	Widening/Reconstruction (5-lane section/3-lane section)	Primary	\$9,300,000	Study
	54th St West - Grand Ave					2016 West End
R54	to Rimrock Rd	1	Widening/Reconstruction (3-lane section)	Secondary	\$3,300,000	Multimodal Planning Study
N34		T		Secondary	\$5,500,000	2016 West End
	Central Ave - Shiloh Rd to					Multimodal Planning
R55	48th St West	1	Widening/Reconstruction (3-lane section)	Primary	\$3,100,000	Study
100	62nd St West - Rimrock	1		Fillidiy	\$3,100,000	2016 West End
	Rd to Western Bluffs					Multimodal Planning
R56	Boulevard	0.5	Widening/Reconstruction (3-lane section)	Primary	\$1,100,000	Study
R50 R57	South Frontage Road	3.75	Pavement Preservation	Primary	\$670,000	MDT Committed Projects
1.57	South Hontage Road	5.75	Signage RP 1.7 - 2.17 (U-1026, King Ave. E); RP 3.45 - 3.65 (U-1027,	Trinidiy	<i>\$070,000</i>	WDT committee Hojeets
			Yellowstone River Rd); RP 2.35 - 2.45 (L-56-2389, Lake Elmo Drive); RP 1.9 - 2.1			
	SF 169 Blgs Area Safety		(X-56395, South Frontage Road); RP 0 - 1.379 (L-56-982, Garden Ave); RP 0 -			
R58	Imprv.	N/A	0.76 (L-56-23, Nahmis Ave); RP 0.05 - 0.3 (L-56-1665, Story Road)	Primary	\$21,000	MDT Committed Projects
	SF 169 I90 W King Ave				+==,000	
R59	Lighting	1.7	Roadway Lighting	Interstate	\$345,000	MDT Committed Projects
	King Avenue - Shiloh to					MDT Recommended
	72nd	4	Reconstruct to a five lane section	Primary	\$8,000,000	Projects

	I-90 from S Blgs Blvd Inch					MDT Recommended
R61	to 27th St Intch	2.9	Add a third travel lane to I-90	Interstate	\$4,000,000	Projects
	I-90 from Lockwood Intch					MDT Recommended
R62	to Johnson Lane Intch	2.5	Add a third travel lane to I-90	Interstate	\$3,000,000	Projects
						MDT Recommended
	Hwy 3 from Airport to					Projects / Highway 3
R63	Zimmerman Trail	3	Widen with two-way, left-turn lane	Primary	\$3,200,000	Corridor Planning Study
						Billings Urban Area
						Transportation
	Various Projects 2017-					Improvement Program, FY
R64	2021	N/A	Pavement Preservation	N/A	\$2,500,000	2017-2021

<sup>1</sup> Cost estimates based on recent plans/studies/bid items with adjustments for inflation to current year dollars

## Table 5.7 Intersection Projects

			Estimated	
Project			Planning-Level	
ID	Proposed Name	Project Description	Cost <sup>1</sup>	Cost Reference
11	Rimrock Rd/N 27th St	Improve intersection capacity, operations, and safety	\$4,700,000	Proposed by Consultant Team
12	Exposition Drive & 1st Ave N Blgs	Intersection Improvement	\$1,600,000	Billings Urban Area Transportation Improvement Program, FY 2017- 2021
13	Monad Rd/Daniel Ln	Improve intersection capacity, operations, and safety	\$400,000	City of Billings Capital Improvement Program, FY 2015-2019
14	Central Ave/24th St W	Improve intersection capacity, operations, and safety	\$400,000	City of Billings Capital Improvement Program, FY 2015-2019
15	Airport Rd & Main St - BLGS	Intersection Improvements	\$11,700,000	Billings Urban Area Transportation Improvement Program, FY 2017- 2021
16	Rimrock Rd/Virginia Ln	Improve intersection capacity, operations, and safety	\$410,000	Proposed by Consultant Team
17	Underpass Avenue Improvements	Intersection Improvements	\$8,600,000	Billings Urban Area Transportation Improvement Program, FY 2017- 2021
18	King Ave/24th St	Evaluate intersection to identify alternative intersection treatment	\$1,500,000	MDT Recommened Projects
19	Grand Ave/24th St	Evaluate intersection to identify alternative intersection treatment	\$250,000	Proposed by Consultant Team
110	Division/Grand/6th Ave/N 32nd St	Improve intersection capacity, operations, and safety	\$560,000	Proposed by Consultant Team / Part of Downtown Study
111	Division/Broadway/1st Ave N	Improve intersection capacity, operations, and safety	\$560,000	Proposed by Consultant Team / Part of Downtown Study
112	Lockwood Road & N Frontage Road	Reconfiguration of existing intersection	\$495,000	Proposed by Consultant Team
113	US Highway 87 & Old Hardin Road	Upgrade 3-way stop intersection to a roundabout	\$630,000	Proposed by Consultant Team
114	Johnson Lane & Old Hardin Road	Intersection improvements and access management around Johnson Lane Interchange	Included with R23	Montana Department of Transportation

Shiloh Interchange	Geometric improvements to improve operations and safety	\$1,900,000	I-90 Corridor Planning Study
South Billings Blvd Interchange	Additional EB and WB mainline lanes under and through the Interchange	\$1,600,000	I-90 Corridor Planning Study
	Construct additional EB and WB mainline lanes under and through		
27th Street Interchange	Interchange. Restripe EB off-ramp and improve pedestrian facilities	\$1,900,000	I-90 Corridor Planning Study
	Construct additional EB and WB mainline lanes under and through the		
Lockwood Interchange	Lockwood Interchange and improve pedestrian facilities	\$1,900,000	I-90 Corridor Planning Study
			Montana Department of
Johnson Ln Interchange	Geometric improvements to improve operations and safety	Included with R23	Transportation
West Billings Interchange		\$6.900.000	I-90 Corridor Planning Study
		1 - / /	
	5 S. J		
		\$12,600,000	I-90 Corridor Planning Study
		<i>\$12,000,000</i>	Billings Urban Area Transportation
			Improvement Program, FY 2017-
SE 129-RNDABOUT KING 56TH	Construct a roundabout at this intersection	\$4 246 201	2021
31 123 NINDADOOT KING SOTT		Ş4,240,201	Billings Urban Area Transportation
			Improvement Program, FY 2017-
	Construct a roundabout at this intersection	\$2,500,000	2021
31 139-KNDABOOT CENTRAL/ SOTT		\$3,300,000	Billings Urban Area Transportation
			Improvement Program, FY 2017-
	Construct a traffic signal at this intersection	6267 760	2021
SF 139 131H/PARKHILL SIGNAL		\$207,700	
			Billings Urban Area Transportation
Dis shills lateb. Dr. es CD lateb	Devenuent Dreese stier	6007 FF7	Improvement Program, FY 2012- 2016
Pinenilis Inten-Pryor CR Inten		\$667,557	
			Billings Urban Area Transportation
M Disclother Dischills Lotab		¢4.462.600	Improvement Program, FY 2017-
W Bigs Intch - Pinehills Intch	Mill Fill	\$4,462,609	2021
			Billings Urban Area Transportation
		4	Improvement Program, FY 2017-
MT3-Zimmerman Tr Intrsct Imprv	Intersection Improvement	\$1,891,867	2021
			Billings Urban Area Transportation
			Improvement Program, FY 2017-
27th Street RR Crossing	Railroad crossing study	\$300,000	2021
			Billings Urban Area Transportation
			Improvement Program, FY 2017-
IMPRV	Intersection Improvement	\$1,928,411	2021
			Billings Urban Area Transportation
			Improvement Program, FY 2017-
SF-149 HILLCREST RIGHT TURN LN	Intersection Improvement	\$331,073	2021
			Billings Urban Area Transportation
SF 129 BILLINGS HORIZONTAL CURVE			Improvement Program, FY 2017-
SIGNAGE	Signage	\$1,126,611	2021
			Billings Urban Area Transportation
			binings of ban Area Transportation
SF 169 ROUNDABOUT RIMROCK &			Improvement Program, FY 2017-
	27th Street Interchange         27th Street Interchange         Lockwood Interchange         Johnson Ln Interchange         West Billings Interchange         SF 129-RNDABOUT KING 56TH         SF 139-RNDABOUT CENTRAL/56TH         SF 139 13TH/PARKHILL SIGNAL         Pinehills Intch-Pryor CR Intch         W Blgs Intch - Pinehills Intch         MT3-Zimmerman Tr Intrsct Imprv         27th Street RR Crossing         MT3-ZIMMERMAN TR INTRSCT         MPRV         SF 129 BILLINGS HORIZONTAL CURVE	South Billings Bivd Interchange         Additional EB and WB mainline lanes under and through the Interchange           27th Street Interchange         Construct additional EB and WB mainline lanes under and through Interchange, Restripe EB off-ramp and improve pedestrian facilities           27th Street Interchange         Interchange, Restripe EB off-ramp and improve pedestrian facilities           Lockwood Interchange         Construct additional EB and WB mainline lanes under and through the Lockwood Interchange and improve pedestrian facilities           Johnson Ln Interchange         Geometric improvements to improve operations and safety           West Billings Interchange         Update geometry to match C standards, improve landscaping and improve pedestrian facilities           Construct additional EB and WB mainline lanes through Interchange, modify vertical curve, reconstruct bridge segments and restripe WB off-ramp at West Billings Interchange.           SF 129-RNDABOUT KING 56TH         Construct a roundabout at this intersection           SF 139-IRNDABOUT CENTRAL/56TH         Construct a traffic signal at this intersection           SF 139 13TH/PARKHILL SIGNAL         Construct a traffic signal at this intersection           Will Fill         MIII Fill           MT3-Zimmerman Tr Intrsct Imprv         Intersection Improvement           27th Street RR Crossing         Railroad crossing study           MT3-ZIMMERMAN TR INTRSCT         Intersection Improvement           SF 129 HILLICREST RIGHT TURN LN	South Billings Bivd Interchange         Additional EB and WB mainline lanes under and through the Interchange         \$1,600,000           27th Street Interchange         Construct additional EB and WB mainline lanes under and through the Interchange. Restripe EB off-ramp and improve pedestrian facilities         \$1,900,000           Lockwood Interchange         Construct additional EB and WB mainline lanes under and through the Lockwood Interchange         \$1,900,000           Johnson Ln Interchange         Geometric improve pedestrian facilities         \$1,900,000           West Billings Interchange         Geometric improvements to improve operations and safety         Included with R23           West Billings Interchange         Update geometry to match C standards, improve landscaping and improve pedestrian facilities         \$12,600,000           SF 129-RNDABOUT KING 56TH         Construct additional EB and WB mainline lanes through interchange, modify vertical curve, reconstruct bridge segments and restripe WB off-ramp at West Billings Interchange.         \$12,600,000           SF 139-RNDABOUT KING 56TH         Construct a roundabout at this intersection         \$4,246,201           SF 139 13TH/PARKHILL SIGNAL         Construct a traffic signal at this intersection         \$267,760           Pinehills Intch-Pryor CR Intch         Pavement Preservation         \$887,557           W BIgs Intch - Pinehills Intch         Mill Fill         \$4,462,609           MT3-Zimmerman Tr Intrsct Imprv         Inter

				Billings Urban Area Transportation
				Improvement Program, FY 2017-
132	SF 169 ITS INTERSECTION DETECTION	Intersection Improvement	\$73,000	2021
				Billings Urban Area Transportation
				Improvement Program, FY 2017-
133	SF 169 KING AVE E. RUMBLE STRIPS	Rumble Strips	\$11,000	2021
				Billings Urban Area Transportation
12.4	SF 169 YELLOWSTONE RIVER RD	C'ana an	¢C 000	Improvement Program, FY 2017-
134	CHEVRONS	Signage	\$6,000	2021 Billings Urban Area Transportation
				Improvement Program, FY 2017-
135	SF 169 JOHNSON LANE DELINEATION	Signage	\$700	2021
155			<i>\$</i> 700	Billings Urban Area Transportation
	SF 169 LAKE ELMO DRIVE			Improvement Program, FY 2017-
136	DELINEATION	Signage	\$420	2021
				Billings Urban Area Transportation
	SF 169 SOUTH FRONTAGE ROAD			Improvement Program, FY 2017-
137	SIGNAGE	Signage	\$6,700	2021
				Billings Urban Area Transportation
	SF 169 OLD HIGHWAY 312		40 - 00	Improvement Program, FY 2017-
138	DELINEATION	Signage	\$3,500	2021
				Billings Urban Area Transportation Improvement Program, FY 2017-
139	SF 169 GARDEN AVE SIGNAGE	Signage	\$26,000	2021
155	SI 105 GARDEN AVE SIGNAGE		\$20,000	Billings Urban Area Transportation
				Improvement Program, FY 2017-
140	SF 169 NAHMIS AVE DELINEATION	Signage	\$7,500	2021
				Billings Urban Area Transportation
				Improvement Program, FY 2017-
141	SF 169 STORY RD SIGNAGE	Signage	\$3,000	2021
				Billings Urban Area Transportation
				Improvement Program, FY 2017-
142	SF 149 - KING INTCH SFTY IMPRV	Safety	\$14,942	2021
142			¢2,000,000	City of Billings Capital Improvement
143	Intersection Capacity Improvements Monad and 19th/20th St W	Evaluate and construct improvements to selected intersection trouble areas.	\$2,000,000	Program, FY 2019-2023 City of Billings Capital Improvement
144	Intersection Reconstruction		\$3,500,000	Program, FY 2019-2023
144	SF-169 Frontage Rd Wise Ln Intx	Intersection Improvement	\$97,800	MDT Committed Projects
145		Install roundabout at Highway 3/Rod & Gun Club Road, including single	\$57,000	
		circulating lane, single-lane approaches, and bike and pedestrian		
146	Highway 3/Rod & Gun Club Road	accomodations	\$1,500,000	Highway 3 Corridor Planning Study
	Highway 312 Intersection		\$1500000 per	
147	Improvements - Intersection Control	Intersection Control	intersection	Old Highway 312 Corridor Study
				2016 West End Multimodal Planning
148	Neibauer Rd & 56th St West	All-way stop control/OH Flashing Beacons/Transverse Rumble Strips	\$200,000	Study
				2016 West End Multimodal Planning
149	Neibauer Rd & 48th St West	OH Flashing Beacons/Transverse Rumble Strips	\$200,000	Study

<b></b>				2016 Most Fiel Multimedal Discrime
150	Discussed, Del Q. 54th Ct. Wast	Tarffie Cines I an Deve de haut	ć1 500 000	2016 West End Multimodal Planning
150	Rimrock Rd & 54th St West	Traffic Signal or Roundabout	\$1,500,000	Study
			A. 500 000	2016 West End Multimodal Planning
151	Grand Ave & 48th St West	Traffic Signal or Roundabout	\$1,500,000	Study
			too 000	2016 West End Multimodal Planning
152	Molt Rd/Rimrock Rd/62nd St West	Design Study	\$30,000	Study
				2016 West End Multimodal Planning
153	Grand Ave & 56th St West	Traffic Signal or Roundabout	\$1,500,000	Study
				2016 West End Multimodal Planning
154	Mold Rd/Rimrock Rd/62nd St W	Traffic Signal or Roundabout	\$1,500,000	Study
				2016 West End Multimodal Planning
155	King Ave West & 48th St West	Traffic Signal or Roundabout	\$1,500,000	Study
				2016 West End Multimodal Planning
156	Central Ave & 48th St West	Traffic Signal or Roundabout	\$1,500,000	Study
				2016 West End Multimodal Planning
157	King Ave West & 64th St West	Traffic Signal or Roundabout	\$1,500,000	Study
				2016 West End Multimodal Planning
158	Grand Ave & 62nd St West	Traffic Signal or Roundabout	\$1,500,000	Study
				2016 West End Multimodal Planning
159	Hesper Rd & 56th St West	All-Way Stop	\$200,000	Study
160	King Ave/20th St	Evaluate intersection to identify alternative intersection treatment	\$1,500,000	MDT Recommended Projects
				Billings Urban Area Transportation
				Improvement Program, FY 2017-
161	Various Safety Projects	Safety	\$4,500,000	2021
162	Laurel Road & Moore Lane	Study for capacity improvements	\$250,000	Proposed by Consultant team
163	24th Street W & Overland Avenue	Study for capacity improvements	\$250,000	Proposed by Consultant team
164	11th Avenue N & N 30th Street	Study for capacity improvements	\$250,000	Proposed by Consultant team
165	24th Street W & Grant Road	Study for capacity improvements	\$250,000	Proposed by Consultant team
	24th Street West and Rosebud			
166	Drive/Market Place	Study for safety improvements	\$250,000	Proposed by Consultant team
	Blue Creek Rd at Briarwood and			
167	Riverfront Park	Add left turn lanes at the two intersections	\$1,000,000	MDT Recommended Projects

<sup>1</sup> Cost estimates based on recent plans/studies/bid items with adjustments for inflation to current year dollars

## **Table 5.8 Congestion Management Projects**

Project		Length		Estimated Planning-Level	
ID	Proposed Name	(Miles)	Project Description	Cost <sup>1</sup>	Cost Reference
	Grand Avenue – 3rd St W to 24th				
CM1	St W	2.6	Update signal timing for 10 signals	\$100,000	Proposed by Consultant Team
CM2	Broadwater Avenue – 5th St W to Zimmerman	3.3	Update signal timing for 8 signals	\$80,000	Proposed by Consultant Team
CM3	Central Avenue – 6th St W to Zimmerman	3.2	Update signal timing for 10 signals	\$100,000	Proposed by Consultant Team
CM4	24th St West Signal Improvements	2	Upgrade of signals from King Avenue to Grand Avenue	\$220,000	City of Billings Capital Improvement Program, FY 2019-2023
CM5	27th Street – State Ave to Poly Dr	2.1	Update signal timing for 11 signals	\$110,000	Proposed by Consultant Team
CM6	Main Street – 1st Ave N to Permberton Ln	3.4	Signals	\$218,000	Billings Urban Area Transportation Improvement Program, FY 2017-2021
CM7	Division Street – Broadwater Ave to 4th Ave N	0.3	Update signal timing for 3 signals	\$30,000	Proposed by Consultant Team
CM8	Grand Avenue – 24th St W to Zimmerman	1.2	Update signal timing for 3 signals	\$30,000	Proposed by Consultant Team
CM9	Rimrock Road – 38th St W to 13th St W	2.6	Update signal timing for 5 signals	\$50,000	Proposed by Consultant Team
	15th Street West – Central Ave to				
CM10	Grand Ave	1	Update signal timing for 5 signals	\$50,000	Proposed by Consultant Team
	Wicks Lane – Governors Blvd to			4	
CM11	Bench Blvd	2	Update signal timing for 5 signals	\$50,000	Proposed by Consultant Team
CM12	State Avenue Signals - Billings	1	Signals	\$45,395	Billings Urban Area Transportation Improvement Program, FY 2017-2021
CM13	19th Street West – Monad Rd to Grand Ave	1.5	Update signal timing for 5 signals	\$50,000	Proposed by Consultant Team
CM14	17th Street West – Grand Ave to Rimrock	1	Update signal timing for 5 signals	\$50,000	Proposed by Consultant Team
CM15	Monad Road – 19th St W to 32nd St W	1	Update signal timing for 4 signals	\$40,000	Proposed by Consultant Team
CM16	Governors Boulevard/Hilltop Road – Wicks Ln to Main St	2.4	Update signal timing for 3 signals	\$30,000	Proposed by Consultant Team
-	ITS Signage and Advanced		Implement a signage and advanced warning system to inform transportation users of crossing delays due to incoming and		
CM17	Warning System	N/A	stopped trains	\$500,000	Proposed by Consultant Team
Q11117	Downtown Billings Signal	,.	Traffic signal controller and signal timing upgrades at 36 signals	<i><i><i>qcco,ococ</i></i></i>	Montana Department of
CM18	Upgrades (No 27th Street signals)	N/A	in the downtown area, excluding 27th Street	\$305,875	Transportation
	Downtown Billings Signal		Traffic signal controller and timing upgrades at 13 signals in		Montana Department of
CM19	Upgrades	N/A	downtown	\$316,091	Transportation

	Downtown Billings Signal		Traffic signal controller and timing upgrades in the downtown		Montana Department of
CM20	Upgrades	N/A	area	\$3,160,911	Transportation
			Traffic signal controller and timing upgrades at 6 signals on S		Montana Department of
CM21	S. Billings Boulevard Signal Timing	N/A	Billings Blvd.	\$93,000	Transportation
			Traffic signal controller and timing upgrades at 24 signals within		Montana Department of
CM22	Citywide Signal Timing	N/A	Billings	\$372,000	Transportation
					Billings Urban Area Transportation
CM23	Billings Signal Upgrades	N/A	Signal Optimization	\$320,869	Improvement Program, FY 2017-2021
					Billings Urban Area Transportation
CM24	Lockwood Signals	N/A	Signal Optimization	\$18,948	Improvement Program, FY 2017-2021
					Billings Urban Area Transportation
CM25	Downtown State Signals BLGS		Signals	\$6,522,824	Improvement Program, FY 2017-2021
					Billings Urban Area Transportation
CM26	1st Ave South - ADA (BLGS)		Signals	\$1,830,700	Improvement Program, FY 2017-2021
					Billings Urban Area Transportation
CM27	Zoo Drive Signals		Signals	\$50,000	Improvement Program, FY 2017-2021
					Billings Urban Area Transportation
CM28	Johnson Lane Signals		Signals	\$12,970	Improvement Program, FY 2017-2021
					Billings Urban Area Transportation
CM29	MDT - MACI	N/A	Statewide CMAQ - Various	\$1,000,000	Improvement Program, FY 2017-2021
					Billings Urban Area Transportation
CM30	MDT - MACI	N/A	Statewide CMAQ - ADA Compliance	\$1,750,000	Improvement Program, FY 2017-2021
					City of Billings Capital Improvement
CM31	Traffic Signal Controller Upgrade	N/A		\$3,225,000	Program, FY 2019-2023

<sup>1</sup>Cost estimates based on recent plans/studies/bid items with adjustments for inflation to current year dollars

## **Table 9.8 Pedestrian Projects**

Project ID	Proposed Name	Project Description	Estimated Planning- Level Cost	Cost Reference <sup>1</sup>
P1	SRTS - Beartooth	Install a crosswalk on Barrett Road at Linden Drive and install a new sidewalk or multi-use trail along the south side of Barrett and the west side of the alley; install sidewalk along the east side of Bitterroot Drive from Cherry Creek Estates to Wicks Lane with a school crosswalk at Wicks Lane and the access to Emma Jean Estates Subdivision. Installation of sidewalk will likely require private property easements from adjacent landowners; Sign alley adjacent to school one-way northbound.	\$524,621	Safe Routes to School Study, Phase I & II, 2011 (8-3)
P2	SRTS - Bench	Install an east-west sidewalk or trail connection to the north end of school property along Lola Lane. This connection would shorten the walking distance coming from the north on Lake Elmo Drive. Install sidewalks on Rex Lane.	\$102,199	Safe Routes to School Study, Phase I & II, 2011 (8-3)
Р3	SRTS - Bitterroot	Construct pedestrian path connection and crossing over the Holling Drain from residential area to the east. (Requires local SID for roadwork). Install sidewalk or pedestrian path along Barrett Road. Installation of sidewalk will likely require private property easements from adjacent landowners. Install fluorescent yellow school crossing signs and ladder-style crosswalk at the multi-use trail crossing on Barrett Road.	\$840,585	Safe Routes to School Study, Phase I & II, 2011 (8-3)
P4	SRTS - Boulder	Install sidewalks and curb and gutter along Boulder Avenue. Consider installing a flasher on the existing school zone speed limit sign. Install sidewalks on Poly Drive west of 32nd Street West.	\$354,289	Safe Routes to School Study, Phase I & II, 2011 (8-3)
Р5	SRTS - Eagle Cliffs	Construct a trail connection from the intersection of Constitution Avenue and Kootenai Avenue to Marias Drive. Permission must be obtained from DNRC.	\$115,825	Safe Routes to School Study, Phase I & II, 2011 (8-3)
P6	SRTS - Meadowlark	Install enhanced school crossing with curb extensions or pedestrian refuge island on 32nd Street West near the intersection with St. John's Avenue.	\$144,782	Safe Routes to School Study, Phase I & II, 2011 (8-3)
P7	SRTS - Newman	Install sidewalks where missing along Calhoun Lane. Install sidewalks where missing along east-west side streets.	\$1,140,880	Safe Routes to School Study, Phase I & II, 2011 (8-3)
P8	SRTS - Poly Drive Sidewalk Improvements	Pedestrian Improvements at the Poly Drive and Arvin Road Intersection	\$97,147	Capital Improvement Program, FT 2015 - FY 2019 (8-11)
Р9	SRTS - Ponderosa	Improve the landing/pedestrian storage area on the northeast corner of King Avenue East and Hallowell Lane. Reconfigure intersection of Hallowell, Arlington, and school access to reduce pedestrian conflicts and improve traffic operations. Install trail connection and ditch crossing between Kings Green Subdivision and south end of school property. Construct a pedestrian path along King Avenue East.	\$1,192,320	Safe Routes to School Study, Phase I & II, 2011 (8-3)
P10	SRTS - Sandstone	Install sidewalks on neighborhood streets southeast of Babcock Boulevard. Install sidewalks on neighborhood streets north of Wicks Lane. Consolidate crosswalks on Nutter Boulevard in front of school to the north location and restripe as a ladder style crosswalk.	\$1,111,816	Safe Routes to School Study, Phase I & II, 2011 (8-3)

P11	SRTS - Alkali Creek	Install sidewalk along south side of Alkali Creek Road northwest of school. Install sidewalk along Pinon Drive just west of Alkali Creek Road. Install sidewalk along south side of Indian Trail.	\$472,443	Safe Routes to School Study, Phase I & II, 2011 (8-3)
P12	SRTS - Big Sky	Enhance crossing at 32nd Street West and Lampman Drive or move crossing to Granger Avenue and signalize. Perform a signal warrant analysis at 32nd Street West and Granger Avenue. If warranted, move th school crossing from Lampman Drive to Granger and signalize the intersection. Install crosswalk markings on the south leg of the intersection of Monad Road and 36th Street West. Enhance existing crossing on west leg.		Safe Routes to School Study, Phase I & II, 2011 (8-3)
P13	SRTS - Broadwater	Install curb extensions at the intersection of 4th Street West and Wyoming Avenue. Improve loading zone through alley by defining entry to separate from local business, improve sight distance around corner, reducing the exit to a single lane and providing physical separation between the walking area and the parking area.	\$398,427	Safe Routes to School Study, Phase I & II, 2011 (8-3)
P14	SRTS - Burlington	Install curb extensions at the intersection of Lewis Avenue and 22nd Street West. Install signing, striping and curb extensions for midblock crossing on 22nd Street West directly in front of main school entrance and consider requiring students to use this entrance.	\$119,686	Safe Routes to School Study, Phase I & II, 2011 (8-3)
P15	SRTS - Central Heights	<ul> <li>Widen sidewalks on Lexington Drive, Alamo Drive, and Pueblo Drive, and install curb extensions at mid-block crossings on Alamo Drive and Lexington Drive.</li> <li>Install curb extensions at intersection of Lexington Drive and Eldorado Drive and marked crosswalk on east leg. Install curb extensions or another form of traffic calming at Santa Fe Drive and Eldorado Drive.</li> <li>Install curb extensions for crosswalk at Monad Road/Monterey Drive.</li> </ul>	\$444,096	Safe Routes to School Study, Phase I & II, 2011 (8-3)
P16	SRTS - Highland	Install sidewalks and curb extensions at the intersection of O'Malley Drive and Virginia Lane. Install crosswalks with enhancements to shorten crossing distance at Rimrock Road/Missouri Street and Rimrock Road/Virginia Lane. Install sidewalk and/or a bike lane on Virginia Lane from Rimrock Road to Parkhill Drive.	\$330,710	Safe Routes to School Study, Phase I & II, 2011 (8-3)
P17	SRTS - McKinley	Install pedestrian crossings and enhancements at the intersections of Parkhill Drive/North 32nd Street and 11th Avenue North/North 32nd Street. Install curb extensions at 9th Avenue North/North 31st Street. Install curb extensions at 8th Avenue North/North 31st Street. Install curb extensions at 8th Avenue North/North 32nd Street.	\$403,151	Safe Routes to School Study, Phase I & II, 2011 (8-3)
P18	SRTS - Miles Avenue	Install curb extensions at 16th Street West and Miles Avenue. Install pull-out area along east side of alley to enhance loading zone and move loading away from pedestrian traffic. Sign alley "one-way" northbound, but allow exception for garbage trucks.	\$149,607	Safe Routes to School Study, Phase I & II, 2011 (8-3)
P19	SRTS - Orchard	Install curb extensions and crosswalk enhancements on Jackson Street crossings.	\$129,134	Safe Routes to School Study, Phase I & II, 2011 (8-3)
P20	SRTS - Rose Park	Install curb extensions at 19th Street West/Avenue E; eliminate crosswalk on south leg of this intersection and south leg of Avenue F intersection. Install traffic calming improvements on 19th Street West to slow traffic speeds. Complete curb and sidewalk on Parkhill Drive to provide continuous walking route, including curb extensions at corner; would also prevent most U-turns.	\$305,513	Safe Routes to School Study, Phase I & II, 2011 (8-3)
P21	S 32nd Street Pedestrian Crossing	Install a midblock crossing on S 32nd Street	\$210,000	Engineer's Estimate from Consultant Team
P22	6th Ave Underpass	Pedestrian Improvements to Existing Underpass	\$102,211	South Billings Master Plan, 2012 (8-10)
P23	King Ave Pedestrian Crossings	Seven proposed crossings along King Ave	\$264,992	South Billings Master Plan, 2012 (8-10)

P24	S. Billings Blvd & Simpson St Crossing	Pedestrian crossing treatment to be determined	\$158,995	South Billings Master Plan, 2012 (8-10)
P25	State Ave Pedestrian Crossings	Three proposed crossings along State Ave	\$149,910	South Billings Master Plan, 2012 (8-10)
P26	Moore Ln & Laurel Rd Pedestrian Crossing	Pedestrian crossing treatment to be determined	\$210,000	Engineer's Estimate from Consultant Team
P27	Washington St Pedestrian Crossing	Overpass or underpass crossing of Interstate 90	\$1,680,000	Engineer's Estimate from Consultant Team
P28	1st Ave N/US 87/ Main St (Exposition Dr)	Add pedestrian crossings to existing intersections	\$28,000	Engineer's Estimate from Consultant Team
P29	US 87 Pedestrian Easement	1.0 miles adjacent to Metra Park from Airport Rd to Yellowstone River	\$369,600	Engineer's Estimate from Consultant Team
P30	N 10th St/1st Ave N	Add pedestrian crossings to existing intersection (potential new signal with pedestrian phase)	\$280,000	Engineer's Estimate from Consultant Team
P31	1st Ave N/US 87 Sidewalk	Add 0.7 miles of sidewalks to N 10th Street to Yellowstone River	\$258,720	Engineer's Estimate from Consultant Team
P32	US 87 Sidewalks	Add 0.3 miles of sidewalks to northside of Bridge crossing Yellowstone River	\$110,880	Engineer's Estimate from Consultant Team
P33	Hope Church Sidewalk	New sidewalk and trail improvements along Grand Ave and 56th Street W	\$97,248	Capital Improvement Program, FT 2015 - FY 2019 (8-11)
P34	N 32nd Street Pedestrian Crossing	Install a midblock crossing on N 32nd Street	\$210,000	Engineer's Estimate from Consultant Team
P35	Aronson Ave Sidewalk	Add sidewalk along Aronson Ave south of E Alkali Creek	\$73,920	Engineer's Estimate from Consultant Team
P36	Jackson Street Sidewalks	Construct new 5-foot sidewalk on west side of Jackson/crossing at Orchard	\$216,500	City of Billings CTEP List
P37	Broadwater Elementary School	Install sidewalk, fencing, and landscaping	\$131,290	City of Billings CTEP List
P40	Evaluate re-opening of cut-through path at East Ridge Estates	Cut-through to connect residents to Highway 87 Sidewalk	Unknown	Lockwood Pedestrian Safety District Non- Motorized Transportation Plan (2015)
P41	School Bus Stop Waiting Areas	Lighting for students at bus stops; waiting area so children aren't forced to wait in street due to snow; install curb and gutter to add buffer for pedestrians; install bus stops every other year	\$15,000 each	Lockwood Pedestrian Safety District Non- Motorized Transportation Plan (2015)
P42	Becraft Lane Sidewalk	Path from Old Hardin Rd to Noblewood Drive; serves as Pedestrian Connection to the commercial area at the Old Hardin Rd/Johnson Ln intersection and to Harris Park; path to run along north side of Becraft Lane	\$500,000	Lockwood Pedestrian Safety District Non- Motorized Transportation Plan (2015)
P43	Piccolo Ln	Five foot concrete curb-walk from Old Harding Rd to Highway 87; serving housing along street and create a pedestrian connection to the IGA convenience store on the southwest corner of the Piccolo Ln/Old Hardin Rd intersection; Piccolo Ln has potential to become neighborhood shareway/greenway or a woonerf	\$250,000	Lockwood Pedestrian Safety District Non- Motorized Transportation Plan (2015)
P44	Old Hardin Road Sidewalk (Segment 1)	Path from US 87 to Piccolo Lane; path to run on the south side of Old Hardin Rd; possibility of using irrigation canal as a location for a pedestrian path	\$350,000	Lockwood Pedestrian Safety District Non-

				Motorized Transportation Plan (2015)
P45	Old Hardin Road Sidewalk (Segment 2)	Path from Piccolo Lane to Greenwood Avenue; path to run on the south side of Old Hardin Rd; possibility of using irrigation canal as a location for a pedestrian path	\$410,000	Lockwood Pedestrian Safety District Non- Motorized Transportation Plan (2015)
P46	Old Hardin Road Sidewalk (Segment 3)	Path from Greenwood Avenue to Johnson Lane; path to run on the south side of Old Hardin Rd; possibility of using irrigation canal as a location for a pedestrian path	\$250,000	Lockwood Pedestrian Safety District Non- Motorized Transportation Plan (2015)
P47	Old Hardin Rd Sidewalk (Segment 4)	Path from Johnson Lane to Noblewood Drive; path to run on the south side of Old Hardin Rd; possibility of using irrigation canal as a location for a pedestrian path	\$625,000	Lockwood Pedestrian Safety District Non- Motorized Transportation Plan (2015)
P48	Johnson Ln	Path from the I-90 Interchange to Ford Rd; pedestrian connection to Lockwood School and connection to Hillner Park; opportunity to use irrigation canal to construct pedestrian path; path would run along the west side of Johnson Ln from Old Hardin Rd to the irrigation canal, run along the north side of the canal from Johnson Lane to Greenwood Ave, run along the south side of Sunrise Ave, and along the east side of Hemlock Dr	\$587,000	Lockwood Pedestrian Safety District Non- Motorized Transportation Plan (2015)
P49	Billings Bypass Sidewalk	Current 8-foot shoulder planned; letter submitted to the Yellow County Commission indicating desire for a separated facility parallel to the road to provide pedestrian safety	\$600,000	Lockwood Pedestrian Safety District Non- Motorized Transportation Plan (2015)
P50	54th St W Mid-block Crossing	At terminus of multi-use path (north end of Cottonwood Park); mid-block pedestrian-actuated beacon, possibly a pedestrian hybrid beacon (HAWK Signal) or rectangular rapid flashing beacon (RRFB)	Unknown	West End Multimodal Planning Study (2016)
P51	Rimrock Rd/54th St Crosswalk	Crosswalk enhancements; possibly a traffic signal; to connect multi-use paths	Unknown	West End Multimodal Planning Study (2016)
P52	Grand Ave Sidewalk	From west boundary of Foxtail Subdivison to HAWK signal	Unknown	West End Multimodal Planning Study (2016)
P53	Pedestrian Overpass on Main Street	The East End TIFF will determine if adequate funding is available for this project in FY 2019	\$3,500,000	City of Billings Capital Improvement Program, FY 2019-2023

<sup>1</sup>Cost estimates from recent studies when available with adjustments for inflation to current year dollars

## **Table 9.9 Bicycle Projects**

Project ID <sup>1</sup>	Proposed Name	Length (Miles)	Project Description	Estimated Planning-Level Cost	Cost Reference <sup>2</sup>
			Bicycle Lane Projects		
BL1	38TH ST W	0.5	Bicycle Lane from Rimrock Rd to S of Colin Dr	\$32,330	Billings Area Bikeway and Trails Master Plan Update (2017)
BL2	RIMROCK RD	2	Bicycle Lane from Poly Dr to Zimmerman Trl	\$129,320	Billings Area Bikeway and Trails Master Plan Update (2017)

BL3	IRONWOOD DR	0.25	Bicycle Lane from Woodcreek Dr to Molt Rd	\$16,165	Billings Area Bikeway and Trails Master Plan Update (2017)
BL4	N 10TH ST	0.25	Bicycle Lane from 6th Ave N to 1st Ave N	\$16,165	Billings Area Bikeway and Trails Master Plan Update (2017)
BL5	1ST AVE N	1.25	Bicycle Lane from N 13th St to N 36th St	\$80,825	Billings Area Bikeway and Trails Master Plan Update (2017)
BL6	MONTANA AVE	0.5	Bicycle Lane from N 18th St to Division St	\$32,330	Billings Area Bikeway and Trails Master Plan Update (2017)
BL7	11TH AVE N	0.75	Bicycle Lane from N 22nd St to 19th St W	\$48,495	Billings Area Bikeway and Trails Master Plan Update (2017)
BL8	54TH ST W	0.75	Bicycle Lane from N of Billy Casper Dr to Rimrock Rd	\$48,495	Billings Area Bikeway and Trails Master Plan Update (2017)
BL9	N 30TH ST	0.25	Bicycle Lane from N 27th St to Virginia Ln	\$16,165	Billings Area Bikeway and Trails Master Plan Update (2017)
BL10	N 24TH ST	0.5	Bicycle Lane from 1st Ave N to North of 12th Ave N	\$32,330	Billings Area Bikeway and Trails Master Plan Update (2017)
BL11	N 13TH ST	2.25	Bicycle Lane from N 13th St to State Av	\$145,485	Billings Area Bikeway and Trails Master Plan Update (2017)
BL12	POLY DR	0.25	Bicycle Lane from N 27th St to Virginia Ln	\$16,165	Billings Area Bikeway and Trails Master Plan Update (2017)
BL13	17TH ST W	1	Bicycle Lane from Rimrock Rd to Yellowstone Ave	\$64,660	Billings Area Bikeway and Trails Master Plan Update (2017)
BL14	N 18TH ST	0.5	Bicycle Lane from 6th ave N to Montana Ave	\$32,330	Billings Area Bikeway and Trails Master Plan Update (2017)
BL15	COLTON BLVD	1.5	Bicycle Lane from 17th St W to Zimmerman Trl	\$96,990	Billings Area Bikeway and Trails Master Plan Update (2017)
BL16	8TH ST W	1	Bicycle Lane from Azalea Ln to Central Ave	\$64,660	Billings Area Bikeway and Trails Master Plan Update (2017)
BL17	15TH ST W	2.25	Bicycle Lane from Parkhill Dr to King Ave W	\$145,485	Billings Area Bikeway and Trails Master Plan Update (2017)
BL18	N 22ND ST	0.5	Bicycle Lane from 6th Ave N to 12th Ave N	\$32,330	Billings Area Bikeway and Trails Master Plan Update (2017)
BL19	REHBERG LN	1	Bicycle Lane from Rimrock Rd to Grand Ave	\$64,660	Billings Area Bikeway and Trails Master Plan Update (2017)
BL20	PARKWAY LN	0.25	Bicycle Lane from Laurel Rd to S Billings Blvd	\$16,165	Billings Area Bikeway and Trails Master Plan Update (2017)
BL21	HIGHWAY 3	3	Bicycle Lane from Shorey Rd to E Airport Rd	\$193,980	Billings Area Bikeway and Trails Master Plan Update (2017)
BL22	N 25TH ST	0.25	Bicycle Lane from 1st Ave N to Montana Ave	\$16,165	Billings Area Bikeway and Trails Master Plan Update (2017)
BL23	PARKHILL DR	1.5	Bicycle Lane from N 22nd St to 19th St W	\$96,990	Billings Area Bikeway and Trails Master Plan Update (2017)
BL24	MONAD RD	0.5	Bicycle Lane from S Plainview St to S 32nd St W	\$32,330	Billings Area Bikeway and Trails Master Plan Update (2017)
BL25	2ND AVE N	0.25	Bicycle Lane from N 22nd St to Yellowstone Ave	\$16,165	Billings Area Bikeway and Trails Master Plan Update (2017)
BL26	JELLISON RD	0.75	Bicycle Lane from Quanta Ln to Aldonna St	\$48,495	Billings Area Bikeway and Trails Master Plan Update (2017)
BL27	13TH ST W	0.25	Bicycle Lane from Rimrock Rd to Lewis Ave	\$16,165	Billings Area Bikeway and Trails Master Plan Update (2017)

BL28	GRANDVIEW BLVD	0.5	Bicycle Lane from N 27th St to Virginia Ln	\$32,330	Billings Area Bikeway and Trails Master Plan Update (2017)
BL29	24TH ST W	0.25	Bicycle Lane from Country Club Cir to Colton Blvd	\$16,165	Billings Area Bikeway and Trails Master Plan Update (2017)
BL30	7TH AVE N	0.75	Bicycle Lane from 6th Ave N to N 32nd St	\$48,495	Billings Area Bikeway and Trails Master Plan Update (2017)
BL31	ROLLING HILLS RD	1.25	Bicycle Lane from Annandale Rd to Uinta Park Dr	\$80,825	Billings Area Bikeway and Trails Master Plan Update (2017)
BL32	32ND ST W	0.5	Bicycle Lane from Poly Dr to Boulder Ave	\$32,330	Billings Area Bikeway and Trails Master Plan Update (2017)
BL33	N BROADWAY	0.75	Bicycle Lane from 9th Ave N to State Ave	\$48,495	Billings Area Bikeway and Trails Master Plan Update (2017)
BL34	HIGH SIERRA BLVD	0.25	Bicycle Lane from Siesta Ave to W Wicks Ln	\$16,165	Billings Area Bikeway and Trails Master Plan Update (2017)
BL35	STATE AVE	1.25	Bicycle Lane from Sugar Ave to Hallowell Ln	\$80,825	Billings Area Bikeway and Trails Master Plan Update (2017)
BL36	S 36TH ST W	0.75	Bicycle Lane from Broadwater Ave to King Ave W	\$48,495	Billings Area Bikeway and Trails Master Plan Update (2017)
BL37	MONAD RD	1	Bicycle Lane from S Plainview St to S 32nd St W	\$64,660	Billings Area Bikeway and Trails Master Plan Update (2017)
BL38	36TH ST W	0.25	Bicycle Lane from Broadwater Ave to King Ave W	\$16,165	Billings Area Bikeway and Trails Master Plan Update (2017)
BL39	GABEL RD	1.75	Bicycle Lane from S 24th St W to Hesper Rd	\$113,155	Billings Area Bikeway and Trails Master Plan Update (2017)
BL40	RIMROCK RD	0.25	Bicycle Lane from Normal Ave to Virginia Ln	\$16,165	Billings Area Bikeway and Trails Master Plan Update (2017)
BL41	LAKE ELMO DR	1.25	Bicycle Lane from Annandale Rd to Uinta Park Dr	\$80,825	Billings Area Bikeway and Trails Master Plan Update (2017)
BL42	SAINT ANDREWS DR	1.75	Bicycle Lane from Gleneagles Blvd to Wicks Ln	\$113,155	Billings Area Bikeway and Trails Master Plan Update (2017)
BL43	S 20TH ST W	0.5	Bicycle Lane from Rimrock Rd to King Ave W	\$32,330	Billings Area Bikeway and Trails Master Plan Update (2017)
BL44	KING AVE W	0.25	Bicycle Lane from S 15th St W to King Ave W	\$16,165	Billings Area Bikeway and Trails Master Plan Update (2017)
BL45	S 29TH ST W	0.75	Bicycle Lane from King Ave W to Gabel Rd	\$48,495	Billings Area Bikeway and Trails Master Plan Update (2017)
BL46	S 19TH ST W	0.5	Bicycle Lane from Rimrock Rd to King Ave W	\$32,330	Billings Area Bikeway and Trails Master Plan Update (2017)
BL47	N 26TH ST	0.25	Bicycle Lane from 6th Ave N to 3rd Ave N	\$16,165	Billings Area Bikeway and Trails Master Plan Update (2017)
BL48	6TH AVE S	0.25	Bicycle Lane from S 25th St to State Ave	\$16,165	Billings Area Bikeway and Trails Master Plan Update (2017)
BL49	6TH AVE S	0.25	Bicycle Lane from S 25th St to State Ave	\$16,165	Billings Area Bikeway and Trails Master Plan Update (2017)
BL50	OVERLAND AVE	0.5	Bicycle Lane from S 24th St W to Hesper Rd	\$32,330	Billings Area Bikeway and Trails Master Plan Update (2017)
BL51	GLENEAGLES BLVD	0.5	Bicycle Lane from Black Diamond Rd to W Wicks Ln	\$32,330	Billings Area Bikeway and Trails Master Plan Update (2017)
BL52	8TH ST W	0.25	Bicycle Lane from Azalea Ln to Central Ave	\$16,165	Billings Area Bikeway and Trails Master Plan Update (2017)

				4	
BL53	S 34TH ST	0.5	Bicycle Lane from 1st Ave S to State Ave	\$32,330	Billings Area Bikeway and Trails Master Plan Update (2017)
BL54	11TH AVE S	0.25	Bicycle Lane from 9th Ave N to State Ave	\$16,165	Billings Area Bikeway and Trails Master Plan Update (2017)
BL55	10TH AVE S	0.25	Bicycle Lane from S 29th St to S 28th St	\$16,165	Billings Area Bikeway and Trails Master Plan Update (2017)
BL56	N 35TH ST	0.25	Bicycle Lane from 2nd Ave N to 1st Ave N	\$16,165	Billings Area Bikeway and Trails Master Plan Update (2017)
BL57	MULLOWNEY LN	0.5	Bicycle Lane from Midland Rd to Elysian Rd	\$32,330	Billings Area Bikeway and Trails Master Plan Update (2017)
BL58	HAWTHORNE LN	0.25	Bicycle Lane from Hemingway Ave to Yellowstone River Rd	\$16,165	Billings Area Bikeway and Trails Master Plan Update (2017)
BL59	BABCOCK BLVD	1	Bicycle Lane from Annandale Rd to Governors Blvd	\$64,660	Billings Area Bikeway and Trails Master Plan Update (2017)
BL60	YELLOWSTONE RIVER RD	0.25	Bicycle Lane from E of Bench Blvd to West of Hansen Ln	\$16,165	Billings Area Bikeway and Trails Master Plan Update (2017)
BL61	BITTERROOT DR	0.25	Bicycle Lane from Elaine St to Wicks Ln	\$16,165	Billings Area Bikeway and Trails Master Plan Update (2017)
BL62	13TH ST W	0.25	Bicycle Lane from Rimrock Rd to Lewis Ave	\$16,165	Billings Area Bikeway and Trails Master Plan Update (2017)
BL63	BENCH BLVD	0.5	Bicycle Lane from Alexander Rd to Hilltop Rd	\$32,330	Billings Area Bikeway and Trails Master Plan Update (2017)
BL64	MOORE LN	0.5	Bicycle Lane from Rimrock Rd to Monad Rd	\$32,330	Billings Area Bikeway and Trails Master Plan Update (2017)
BL65	BENCH BLVD	0.25	Bicycle Lane along Bench Boulevard	\$16,165	Billings Area Bikeway and Trails Master Plan Update (2017)
BL66	ROD AND GUN CLUB RD	0.5	Bicycle Lane from Iron Horse Trl to High Way 3	\$32,330	Billings Area Bikeway and Trails Master Plan Update (2017)
BL67	HIGHWAY 87 N	0.75	Bicycle Lane from Alexander Rd to Hilltop Rd	\$48,495	Billings Area Bikeway and Trails Master Plan Update (2017)
BL68	HIGH SIERRA BLVD	0.25	Bicycle Lane from Benjamin Blvd to Matador Ave	\$16,165	Billings Area Bikeway and Trails Master Plan Update (2017)
BL69	S 44TH ST W	0.5	Bicycle Lane from Georgina Dr to Hesper Rd	\$32,330	Billings Area Bikeway and Trails Master Plan Update (2017)
BL70	N 13TH ST	0.5	Bicycle Lane from 6th Ave N to Minnesota Ave	\$32,330	Billings Area Bikeway and Trails Master Plan Update (2017)
BL71	RIMROCK RD	0.25	Bicycle Lane from Rimrock to 50th St W	\$16,165	Billings Area Bikeway and Trails Master Plan Update (2017)
BL72	Highway 3	3	Bike Lanes from North 27th St to Zimmerman Trail	\$4,500,000 (includes widening costs)	Highway 3 Corridor Study (2015)
BL73	Highway 3	2	Bike Lanes from Zimmerman Trail to Apache Trail	\$2,600,000 (includes widening costs)	Highway 3 Corridor Study (2015)
			Bicycle Boulevard Proje	cts	
BB1	Wentworth Drive	1.5	Bicycle route from Annandale Rd to Wicks Ln	\$10,080	Engineer's Estimate from Consultant Team
BB2	Butterfly Lake Lane	1	Bicycle route from Nutter Blvd to Uninta Park Dr	\$6,720	Engineer's Estimate from Consultant Team
BB3	Crist Drive	0.5	Bicycle route from Main St to Yellowstone River Trail	\$3,360	Engineer's Estimate from Consultant Team
BB4	Avenue C	0.5	Bicycle route from 3rd St W to N 32nd St	\$3,360	Engineer's Estimate from Consultant Team

BB5	15th Street West	2	Bicycle route from Parkhill Dr to Monad Rd	\$13,440	Engineer's Estimate from Consultant Team
BB6	28th Street West	0.5	Bicycle route from Grand Ave to Broadwater Ave	\$3,360	Engineer's Estimate from Consultant Team
BB7	10th Street West	1.5	Bicycle route from Parkhill Dr to Central Ave	\$10,080	Engineer's Estimate from Consultant Team
BB8	Wingate Lane	0.5	Bicycle route from Rimrock Rd to Colton Blvd	\$3,360	Engineer's Estimate from Consultant Team
BB9	12th Street West	1	Bicycle route from Lewis Ave to Central Ave	\$6,720	Engineer's Estimate from Consultant Team
BB10	Simpson Street	1	Bicycle route from Newman Ln to Jackson St	\$6,720	Engineer's Estimate from Consultant Team
BB11	13th Street West	0.5	Bicycle route from Rimrock Rd to Poly Dr	\$3,360	Engineer's Estimate from Consultant Team
BB12	Virginia Lane	0.5	Bicycle route from Rimrock Rd to Poly Dr	\$3,360	Engineer's Estimate from Consultant Team
BB13	Lewis Avenue	0.5	Bicycle route from 24th St W to Parkview Dr	\$3,360	Engineer's Estimate from Consultant Team
BB14	Kootenai Ave/Constitution Avenue	1	Bicycle Boulevard from Calico Ave to Nutter Blvd	\$337,459	Billings Bikeway and Trail Master Plan, 2011 (8-2)
BB15	Berthoud Drive/Santa Fe Drive	1	Bicycle Boulevard from Monad Rd to St Johns Ave	\$194,039	Billings Bikeway and Trail Master Plan, 2011 (8-2)
BB16	2nd Street West	1	Bicycle Boulevard from Avenue C to Miles Ave	\$230,597	Billings Bikeway and Trail Master Plan, 2011 (8-2)
BB17	4th Avenue South	1	Bicycle Boulevard from S 27th St to State Ave	\$258,719	Billings Bikeway and Trail Master Plan, 2011 (8-2)
BB18	Avenue D	2	Bicycle Boulevard from 21st St W to Virginia Ln	\$568,056	Billings Bikeway and Trail Master Plan, 2011 (8-2)
BB19	Miles Avenue/Terry Avenue	3.5	Bicycle Boulevard from 28th St W to Montana Ave	\$928,013	Billings Bikeway and Trail Master Plan, 2011 (8-2)
BB20	Yellowstone Avenue	3	Bicycle Boulevard from 22nd St W to Division St	\$815,526	Billings Bikeway and Trail Master Plan, 2011 (8-2)
BB21	North 32nd Street	1	Bicycle Boulevard from Grand Ave to Poly Dr	\$230,597	Billings Bikeway and Trail Master Plan, 2011 (8-2)
BB22	Lyman Ave/Avenue D/Avenue C/9th Ave		Bicycle Boulevard from 7th Ave N to West to Meadowood St	\$244,000	Billings Area Bikeway and Trails Master Plan Update (2017)
BB23	24th St W/Arvin Rd		Bicycle Boulevard from Country Club Cir to Colton Blvd	\$133,000	Billings Area Bikeway and Trails Master Plan Update (2017)
BB24	Terry Ave/Howard Ave/24th St W		Bicycle Boulevard from Montana Ave to 36th St W	\$68,000	Billings Area Bikeway and Trails Master Plan Update (2017)
BB25	Milton/Prince of Wales/Heights Ln/Shawnee Dr/Arronson/Nutter		Bicycle Boulevard from Heights Ln to West of Prince Charles Dr	\$50,000	Billings Area Bikeway and Trails Master Plan Update (2017)
BB26	Arronson/Uinta Park Dr/Riley/Cherry Creek Lp		Bicycle Boulevard from Cherry Creek Loop to Governors Blvd	\$44,000	Billings Area Bikeway and Trails Master Plan Update (2017)
BB27	Azalea Ln/10th St W/11th St W/Missouri St/Moore Ln		Bicycle Boulevard from Rimrock Rd to Monad Rd	\$75,000	Billings Area Bikeway and Trails Master Plan Update (2017)
BB28	S 41st St/Hallowell Ln/Arlington Dr/Carlton Ave SW		Bicycle Boulevard from 1st Ave S to Carlton Ave SW	\$20,000	Billings Area Bikeway and Trails Master Plan Update (2017)

		Bicycle Boulevard from S 28th St to King		
BB29	4th Ave S/Jackson St	Ave E	\$28,000	Billings Area Bikeway and Trails Master Plan Update (2017)
BB30	Avalong Rd/Vickery Dr/Vickery Ct	Bicycle Boulevard from Colton Blvd to Vickery Ct	\$11,000	Billings Area Bikeway and Trails Master Plan Update (2017)
BB31	Lampman Dr/Decathlon Pkwy/S 38th St W	Bicycle Boulevard from S 29th St W to S Shiloh Rd	\$12,000	Billings Area Bikeway and Trails Master Plan Update (2017)
BB32	Normal Ave/Ash St/Colton Blvd/N 32nd St	Bicycle Boulevard from Rimrock Rd/South of Avenue B	\$19,000	Billings Area Bikeway and Trails Master Plan Update (2017)
BB33	Pemberton Ln/Crist Dr/Columbine Dr	Bicycle Boulevard from Mary St/Main St	\$13,000	Billings Area Bikeway and Trails Master Plan Update (2017)
BB34	8th Ave S	Bicycle Boulevard from S 28th to S 34th St	\$7,000	Billings Area Bikeway and Trails Master Plan Update (2017)
BB35	Yellowstone/Clark	Bicycle Boulevard from Division to 10th St W	\$90,000	Billings Area Bikeway and Trails Master Plan Update (2017)
BB36	Constitution/Kootenai	Bicycle Boulevard from Nutter Blvd to West of Amendment Cir	\$20,000	Billings Area Bikeway and Trails Master Plan Update (2017)
BB37	12st W	Bicycle Boulevard from Avenue C to South of Kalmar Dr	\$24,000	Billings Area Bikeway and Trails Master Plan Update (2017)
BB38	Jerrie Ln/Kyhl Ln/Elaine/Primrose/Maurine	Bicycle Boulevard from East of Walter Rd to Lake Elmo Dr	\$162,000	Billings Area Bikeway and Trails Master Plan Update (2017)
BB39	Fantan St	Bicycle Boulevard from Siesta Ave to Wicks Ln	\$7,000	Billings Area Bikeway and Trails Master Plan Update (2017)
BB40	2nd St W	Bicycle Boulevard from Avenue C to Montana Ave	\$13,000	Billings Area Bikeway and Trails Master Plan Update (2017)
BB41	Simpson St/Moore Ln/Stone St	Bicycle Boulevard from Carlton Ave SW to Moore Ln	\$19,000	Billings Area Bikeway and Trails Master Plan Update (2017)
BB42	Cherry Hills/Black Diamond	Bicycle Boulevard from Saint Andrews Dr to Gleneagles Blvd	\$14,000	Billings Area Bikeway and Trails Master Plan Update (2017)
BB43	N 14th St	Bicycle Boulevard from Park PI to 6th Ave N	\$3,000	Billings Area Bikeway and Trails Master Plan Update (2017)
BB44	Marias Dr	Bicycle Boulevard from Keno St to Kootenai Ave	\$3,000	Billings Area Bikeway and Trails Master Plan Update (2017)
BB45	Piccolo Ln	Bicycle Boulevard from Old Hardin Rd to Highway 87E	\$6,000	Billings Area Bikeway and Trails Master Plan Update (2017)
BB46	Hemlock Dr	Bicycle Boulevard from Clayton St to Hillner Ln	\$8,000	Billings Area Bikeway and Trails Master Plan Update (2017)
BB47	Bobolink St/Canary Ave	Bicycle Boulevard from Dickie Rd to Old Hardin Rd	\$9,000	Billings Area Bikeway and Trails Master Plan Update (2017)
BB48	Constellation Trl/Eagle/Southern Hills/Venus	Bicycle Boulevard from Riveroaks Dr to Saint Andrews Dr	\$15,000	Billings Area Bikeway and Trails Master Plan Update (2017)
BB49	Maier Rd	Bicycle Boulevard from Highway 87E Rosebud Ln	\$4,000	Billings Area Bikeway and Trails Master Plan Update (2017)
BB50	Sunrise Ave/Greenwood Ave	Bicycle Boulevard from Nutter Blvd to West of Amendment Cir	\$9,000	Billings Area Bikeway and Trails Master Plan Update (2017)
BB51	Ironwood Dr/Ben Hogan Ln	Bicycle Boulevard from Molt Rd to 54th St W	\$32,000	Billings Area Bikeway and Trails Master Plan Update (2017)
BB52	Shamrock Ln	Bicycle Boulevard from North of Killarney St to Emerald Dr	\$3,000	Billings Area Bikeway and Trails Master Plan Update (2017)

September 13, 2018 Page 20

2018 Billings Urban Area Long Range Transportation Plan

BB53	Sam Snead Trl	Bicycle Boulevard from Ben Hogan Ln to Molt Rd	\$14,000	Billings Area Bikeway and Trails Master Plan Update (2017)
BB54	Tampico Dr	Bicycle Boulevard from El Paso St to Baja Pl	\$1,000	Billings Area Bikeway and Trails Master Plan Update (2017)
BB55	El Paso St/Tampico Dr	Bicycle Boulevard from Guadeloupe Dr to La Paz Dr	\$6,000	Billings Area Bikeway and Trails Master Plan Update (2017)
BB56	Tanglewood Dr/San Marino Dr/La Paz Pl/Mitzi Dr	Bicycle Boulevard from N 13th St to N 36th St	\$9,000	Billings Area Bikeway and Trails Master Plan Update (2017)
BB57	Lakewood Ln	Bicycle Boulevard from East of Constellation Trl to Riveroaks Dr	\$125,000	Billings Area Bikeway and Trails Master Plan Update (2017)
BB58	Spotted Jack Loop S/Westgate Dr	Bicycle Boulevard from Spotted Jack Loop E to Trailmaster Dr	\$9,000	Billings Area Bikeway and Trails Master Plan Update (2017)
BB59	Driftwood Ln/Marie Dr	Bicycle Boulevard from Driftwood Ln to Mitzi Dr	\$12,000	Billings Area Bikeway and Trails Master Plan Update (2017)
BB60	Tanglewood Dr/San Marino Dr/La Paz Pl/Mitzi Dr	Bicycle Boulevard from Noblewood Dr to La Paz Dr	\$17,000	Billings Area Bikeway and Trails Master Plan Update (2017)
BB61	58th Street	Construct Low-Stress Roadway from Rimrock Road to Grand Ave	Unknown	West End Multimodal Planning Study (2016)
BB62	66th Street	Construct Low-Stress Roadway from Rimrock Road to Grand Ave	Unknown	West End Multimodal Planning Study (2016)
BB63	60th Street Corridor	Construct Low-Stress Roadway along 60th St corridor	Unknown	West End Multimodal Planning Study (2016)
BB64	52nd Street Corridor	Construct Low-Stress Roadway along 52nd St corridor	Unknown	West End Multimodal Planning Study (2016)
BB65	Monad Road	Construct Low-Stress Roadway Extension of Monad Rd	Unknown	West End Multimodal Planning Study (2016)
BB66	Broadwater Ave	Construct Low-Stress Roadway Extension of Broadwater Ave	Unknown	West End Multimodal Planning Study (2016)
BB67	Colton Blvd	Construct Low-Stress Roadway Extension of Colton Blvd	Unknown	West End Multimodal Planning Study (2016)
		Separated or Buffered Bicycle Fac	ility Projects	
BBL1	54th St	Improvements from Rimrock Rd to Grand Ave; could include shoulder widening, protected bicycle lane, or sidepaths	Unknown	West End Multimodal Planning Study (2016)
BBL2	48th St	Improvements from Central Ave to Grand Ave; could include shoulder widening, protected bicycle lane, or sidepaths	Unknown	West End Multimodal Planning Study (2016)
BBL3	Grand Ave	Improvements from 58th St to Shiloh Rd; could include shoulder widening, protected bicycle lane, or sidepaths	Unknown	West End Multimodal Planning Study (2016)
BBL4	Central Ave	Improvements from 56th St to Shiloh Rd; could include shoulder widening, protected bicycle lane, or sidepaths	Unknown	West End Multimodal Planning Study (2016)

<sup>1</sup> BL = Bike Lane Project, BB = Bicycle Boulevard Project, BBL = Buffered Bicycle Lane Project

<sup>2</sup> Cost estimates from recent studies when available with adjustments for inflation to current year dollars

## Table 9.10 Multi-use Trail Projects

Project ID	Proposed Name	Length (Miles)	Project Description	Estimated Planning- Level Cost	Cost Reference <sup>1</sup>
MT1	Audubon Conservation Education Center Connector Trail	0.5	Construct a multi-use trail from ACEC Trails to Mullowney Lane	\$274,017	Engineer's Estimate from Consultant Team
MT2	Audubon Conservation Education Center Trail	0.5	Construct a multi-use trail from Riverfront Park to Josephine Crossing	\$456,695	Engineer's Estimate from Consultant Team
MT3	Alkali Creek Trail	0.5	Extend trail from Swords Park northeast along Alkali Creek or Swords Lane to Main Street Pedestrian Underpass	\$250,000	City of Billings Capital Improvements Project, FY 2015 - FY 2019 (8-11)
MT4	Arnold Drain Trail	0.5	Construct a multi-use trail from Arnold Drain Connector to Grand Ave	\$456,695	Engineer's Estimate from Consultant Team
MT5	Arnold Drain/Shiloh Road Connector Trail	1	Construct a multi-use trail from Broadwater Ave to Shiloh Rd	\$913,390	Engineer's Estimate from Consultant Team
MT6	BNSF Rail with Trail	15	Construct a multi-use trail from MRL Rail with Trail to Highway 3	\$8,220,506	Engineer's Estimate from Consultant Team
MT7	Briarwood to Blue Creek School	1.5	Construct a multi-use trail from Briarwood Blvd to Blue Creek School	\$1,370,084	Engineer's Estimate from Consultant Team
MT8	Briarwood to Pictograph Caves	2.5	Construct a multi-use trail from Briarwood Blvd to Pictograph Caves State Park	\$1,370,084	Engineer's Estimate from Consultant Team
MT9	Canyon Creek	6	Construct a multi-use trail from Zoo Montana to BNSF Rail with Trail	\$3,288,202	Engineer's Estimate from Consultant Team
MT10	Castle Rock	1	Construct a multi-use trail from Governors Blvd to BBWA Canal	\$913,390	Engineer's Estimate from Consultant Team
MT11	Colton Connector	1	Construct a multi-use trail from 32nd St W to 38 St W	\$913,390	Engineer's Estimate from Consultant Team
MT12	Cove Ditch	2	Construct a multi-use trail from Molt Rd to Hogans Slough	\$1,096,067	Engineer's Estimate from Consultant Team
MT13	Downtown - Coulson Park Trail Connection	1	Extend trail from South 25th Street to 8th Ave. South to South 26th Street to Lillian Avenue and Coulson Park Trail	\$1,000,000	City of Billings Capital Improvements Project, FY 2015 - FY 2019 (8-11)
MT14	Four Dances Connector	1	Construct a multi-use trail from Lockwood Trail to Four Dances Natural Area	\$548,034	Engineer's Estimate from Consultant Team
MT15	Heights BBWA	3	Construct a multi-use trail from Aronson Ave to Lake Elmo State Park	\$2,740,169	Engineer's Estimate from Consultant Team
MT16	Heights Upper Loop	4.5	Construct a multi-use trail from Yellowstone River to Alkali Creek Rd	\$4,110,253	Engineer's Estimate from Consultant Team
MT17	High Ditch	4	Construct a multi-use trail from Rimrock West Trail to Hogans Slough	\$2,192,135	Engineer's Estimate from Consultant Team
MT18	Hogans Slough	5.5	Construct a multi-use trail from Shiloh Rd to BNSF Rail with Trail	\$3,014,186	Engineer's Estimate from Consultant Team
MT19	Inner Belt Loop	6.5	Construct a multi-use trail from Governors Blvd to Highway 3	\$5,937,032	Engineer's Estimate from Consultant Team

MT20	King Avenue	1	Construct a multi-use trail from S 44th St W to Hogans Slough	\$913,390	Engineer's Estimate from Consultant Team
MT21	Lockwood	6	Construct a multi-use trail from Interstate-90 to Shiloh Rd	\$5,480,337	Engineer's Estimate from Consultant Team
MT22	Monad	1	Construct a multi-use trail from S 45th St W to Hogans Slough	\$913,390	Engineer's Estimate from Consultant Team
MT23	Monad	2.5	Construct a multi-use trail from BBWA Canal Trail to 48th St W	\$2,283,474	Engineer's Estimate from Consultant Team
MT24	MRL Rail with Trail	9	Construct a multi-use trail from Interstate-90 to Highway 312	\$8,220,506	Engineer's Estimate from Consultant Team
MT25	Rehberg Ranch	1	Construct a multi-use trail from Extension of Existing Trail to Inner Belt Loop	\$913,390	Engineer's Estimate from Consultant Team
MT26	Rimrock Road	1.5	Construct a multi-use trail from 54th St W to Cove Ditch	\$1,370,084	Engineer's Estimate from Consultant Team
MT27	Senators Park	1	Construct a multi-use trail from Aronson Ave to Inner Belt Loop Trail	\$913,390	Engineer's Estimate from Consultant Team
MT28	Snow Ditch	2	Construct a multi-use trail from Shiloh Rd to Big Ditch	\$1,096,067	Engineer's Estimate from Consultant Team
MT29	South Hogans Slough	1	Construct a multi-use trail from Suburban Ditch to MRL Rail with Trail	\$913,390	Engineer's Estimate from Consultant Team
MT30	Spring Creek Extension	1	Construct a multi-use trail from 24th St W to 15th St W	\$913,390	Engineer's Estimate from Consultant Team
MT31	Transtech Connector	0.5	Bring McCail trail segment up to standards and complete connection to Transtech Center Trail at 32nd Street West	\$480,000	City of Billings Capital Improvements Project, FY 2015 - FY 2019 (8-11)
MT32	Two Moon Park to Five Mile Creek	3	Construct a multi-use trail from Kiwannis Trail to Five Mile Creek	\$2,740,169	Engineer's Estimate from Consultant Team
MT33	Western Yellowstone River Trail	5	Construct a multi-use trail from Josephine Crossing Trail to Shiloh Rd Trail	\$4,566,948	Engineer's Estimate from Consultant Team
MT34	Riverfront Park	2.5	Construct a multi-use trail from Mystic Park Trails to Riverfront Park Trails	\$1,500,000	City of Billings Capital Improvements Project, FY 2015 - FY 2019 (8-11)
MT35	Zimmerman	1	Construct a multi-use trail from Highway 3 to Poly Dr	\$913,390	Engineer's Estimate from Consultant Team
MT36	25th Street Railroad Bridge	0.5	Construct a multi-use trail from Montana Avenue to Minnesota Avenue	\$1,700,000	Engineer's Estimate from Consultant Team
MT37	BBWA to Swords Park Trail	5.5	Construct a multi-use trail from Lillis Park to Aronson Ave	\$5,023,643	Engineer's Estimate from Consultant Team
MT38	Rim Top Trail from 27th Street West/Airport Road to Zim- merman Trail Vicinity	3.5	New Trail along the Rims resulting from Highway 3 corridor study	\$1,200,000	City of Billings Capital Improvements Project, FY 2015 - FY 2019 (8-11)
MT39	Downtown BBWA Corridor Trail/On Street Facilities	1.5	Complete Trail through MSU-B Campus in alignment with MSU-B Master Plan and trail/on- street facilities along Poly Dr. through Virginia Lane intersection to 13th/Poly Drive	\$210,000	City of Billings Capital Improvements Project, FY 2015 - FY 2019 (8-11)
MT40	34th Street Pedestrian Bridge	0.25	Construct a multi-use bridge to cross the tracks near 34th Street	\$2,000,000	City of Billings CTEP List

MT41	44th Street West	0.5	Construct a multiuse bike/pedestrian path along 44th Street from Shiloh Conservation Area to King Avenue West	\$102,000	City of Billings CTEP List
MT42	Heights Middle School Path	0.25	Construct a trail from the Kiwanis trail to New Heights Middle School near Bench and Barrett	\$131,290	City of Billings CTEP List
MT43	6th Avenue N		Multi-use Trail from 6th Avenue Bypass to N 19th St	\$1,062,000	Billings Area Bikeway and Trails Master Plan Update (2017)
MT44	BBWA Canal Trail		Multi-use Trail from 6th Avenue N to Transtech Way	\$6,115,000	Billings Area Bikeway and Trails Master Plan Update (2017)
MT45	Montana Ave/Underpass Ave		Multi-use Trail from Division St to S Billings Blvd	\$1,509,000	Billings Area Bikeway and Trails Master Plan Update (2017)
MT46	Wicks Ln		Multi-use Trail from Gleneagles Blvd to Kiwanis Trail	\$2,351,000	Billings Area Bikeway and Trails Master Plan Update (2017)
MT47	Rosebud Ln		Multi-use Trail from Highway 87E to West of Rosebud Ln	\$2,765,000	Billings Area Bikeway and Trails Master Plan Update (2017)
MT48	Central Ave North		Multi-use Trail from St Johns Ave to Shiloh Rd	\$340,000	Billings Area Bikeway and Trails Master Plan Update (2017)
MT49	N 27th St		Multi-use Trail from Rimrock Rd to Mountain View Blvd	\$312,000	Billings Area Bikeway and Trails Master Plan Update (2017)
MT50	Grand Ave		Multi-use Trail from 24th St W to Zimmerman Trl	\$674,000	Billings Area Bikeway and Trails Master Plan Update (2017)
MT51	Hesper Rd		Multi-use Trail from East of Shiloh Rd to S Shiloh Rd	\$181,000	Billings Area Bikeway and Trails Master Plan Update (2017)
MT52	Highway 87E		Multi-use Trail from Johnson Ln to Old Hardin Rd	\$824,000	Billings Area Bikeway and Trails Master Plan Update (2017)
MT53	Central Ave		Multi-use Trail from 24th St W to Shiloh Rd	\$1,152,000	Billings Area Bikeway and Trails Master Plan Update (2017)
MT54	24th		Multi-use Trail from Stillwater to South of King Ave W	\$332,000	Billings Area Bikeway and Trails Master Plan Update (2017)
MT55	Broadwater Ave		Multi-use Trail from 24th St W to 28th St W	\$505,000	Billings Area Bikeway and Trails Master Plan Update (2017)
MT56	1st Ave/Old Hardin Rd/Highway 87E		Multi-use Trail from N 13th St to Hogan Rd	\$6,168,000	Billings Area Bikeway and Trails Master Plan Update (2017)

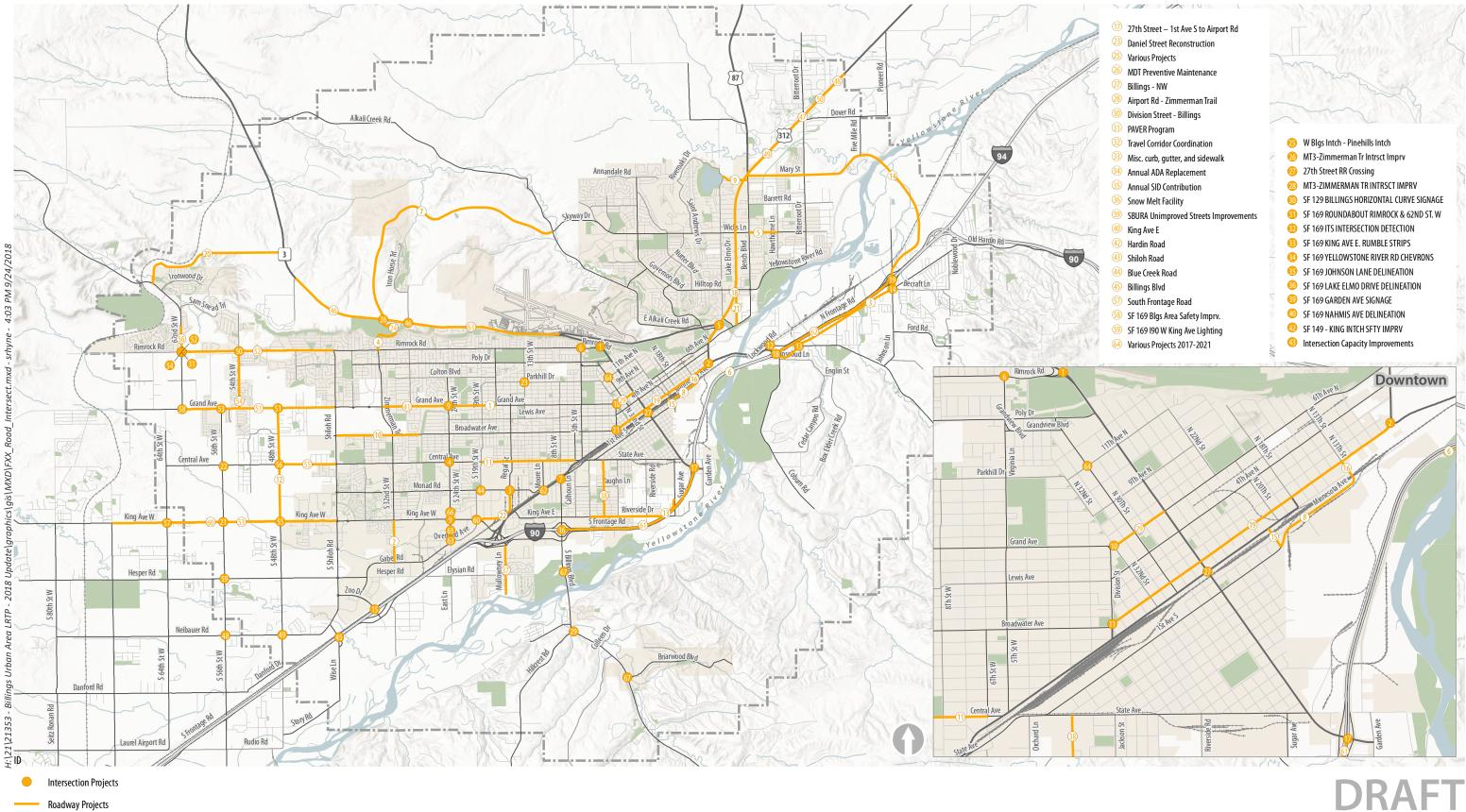
				Billings Area Bikeway and
MT57	BBWA Canal Trail North	Multi-use Trail from East of Shadow Heights to Aronsen Ave	\$3,337,000	Trails Master Plan
				Update (2017)
MT58	26th St Trail	Multi-use Trail from S 25th St to S 27th St	\$177,000	Billings Area Bikeway and Trails Master Plan
101130	2011 51 1141		\$177,000	Update (2017)
				Billings Area Bikeway and
MT59	Highway 3	Multi-use Trail from Terminal Cir to Inner Belt Loop	\$1,683,000	Trails Master Plan
				Update (2017)
				Billings Area Bikeway and
MT60	Gabel Rd	Multi-use Trail from Hesper Rd to Zoo Rd	\$317,000	Trails Master Plan
				Update (2017)
	South of Emerald			Billings Area Bikeway and
MT61	Dr/Sword Ln	Multi-use Trail from Emerald Dr to Sword Lane	\$540,000	Trails Master Plan
	,			Update (2017)
MT62	Rimrock Rd	Multi-use Trail from 54th St W to 66th St W	\$855,000	Billings Area Bikeway and Trails Master Plan
11102	RITITOCK RU		\$855,000	Update (2017)
				Billings Area Bikeway and
MT63	King Ave E	Multi-use Trail from Sugar Ave to King Ave W	\$1,297,000	Trails Master Plan
111105			<i>,,,,,,,,,,,,,,,,,,,,,,,,,,,,,,,,,,,</i>	Update (2017)
				Billings Area Bikeway and
MT64	King Ave W/Moland Rd	Multi-use Trail from S 29th St W to S Frontage Rd	\$2,796,000	Trails Master Plan
				Update (2017)
				Billings Area Bikeway and
MT65	Arnold Drain Trail	Multi-use Trail from 18th St W to 25th St W	\$849,000	Trails Master Plan
				Update (2017)
				Billings Area Bikeway and
MT66	Chrysalis Acres	Multi-use Trail from Van Buren St to Hallowell Ln	\$75,000	Trails Master Plan
				Update (2017)
MT67	Suburban Ditch Trail	Multi-use Trail from Songbird Dr to Mullowney Ln	\$526,000	Billings Area Bikeway and Trails Master Plan
101107	Suburban Diten main		\$520,000	Update (2017)
-				Billings Area Bikeway and
MT68	Falcon Ridge	Multi-use Trail; unspecified	\$200,000	Trails Master Plan
	5			Update (2017)
				Billings Area Bikeway and
MT69	Kiwanis Trail Corridor	Multi-use Trail from Bitterroot Dr to Mary St	\$559,000	Trails Master Plan
				Update (2017)
			4	Billings Area Bikeway and
MT70	Highway 87 Bypass	Multi-use Trail from Roundup Rd to Johnson Ln	\$6,747,000	Trails Master Plan
				Update (2017)
N4771	line Dutch on Tanil	Multi-use Tasil from Couth of Merry Chite 50 5 Ct	¢1 470 000	Billings Area Bikeway and
MT71	Jim Dutcher Trail	Multi-use Trail from South of Mary St to E&F St	\$1,479,000	Trails Master Plan Update (2017)
				Billings Area Bikeway and
MT72	Mullowney Ln	Multi-use Trail from S Frontage Rd to Story Rd	\$432,000	Trails Master Plan
			\$ 13 <b>2</b> ,000	Update (2017)
	1			

MT73	Terrace Park Trail	Multi-use Trail from High Sierra Blvd to Alkali Creek Rd	\$1,295,000	Billings Area Bikeway and Trails Master Plan Update (2017)
MT74	Tania Cir Ditch Trail	Multi-use Trail from Naples St to Bitterroot Dr	\$436,000	Billings Area Bikeway and Trails Master Plan Update (2017)
MT75	Colton Blvd	Multi-use Trail from Zimmerman Trl to 36th St W	\$304,000	Billings Area Bikeway and Trails Master Plan Update (2017)
MT76	S Billings Blvd/Blue Creek Rd	Multi-use Trail from King Ave S to Glengary Ln	\$3,712,000	Billings Area Bikeway and Trails Master Plan Update (2017)
MT77	SE Shiloh Rd/Entryway Dr/Shakelford Ln	Multi-use Trail from East of Mullowney Ln to Shiloh Rd	\$4,450,000	Billings Area Bikeway and Trails Master Plan Update (2017)
MT78	Gabel Rd	Multi-use Trail from S 32nd St W to Transtech Way	\$194,000	Billings Area Bikeway and Trails Master Plan Update (2017)
MT79	62nd St W	Multi-use Trail from Falcon Ridge Way to Rimrock Rd	\$183,000	Billings Area Bikeway and Trails Master Plan Update (2017)
MT80	West Wicks Ln	Multi-use Trail from Annandale Rd to Skyway Dr	\$1,012,000	Billings Area Bikeway and Trails Master Plan Update (2017)
MT81	Hesper Rd	Multi-use Trail from East of Majestic Ln to Gabel Rd	\$190,000	Billings Area Bikeway and Trails Master Plan Update (2017)
MT82	Alkali Creek Rim Trail	Multi-use Trail from Judicial Ave to Alkali Creek Rd	\$317,000	Billings Area Bikeway and Trails Master Plan Update (2017)
MT83	Peters St	Multi-use Trail from Highway 87E to East of Peters St	\$465,000	Billings Area Bikeway and Trails Master Plan Update (2017)
MT84	State Ave/S 27th St	Multi-use Trail from 12th Ave S to Garden Ave	\$601,000	Billings Area Bikeway and Trails Master Plan Update (2017)
MT85	Railroad/State Ave Trail	Multi-use Trail from 2nd Ave S to Trail near S 24th St W	\$3,225,000	Billings Area Bikeway and Trails Master Plan Update (2017)
MT86	Shiloh Rd	Multi-use Trail from Pierce Pkwy to Autumn Ln	\$755,000	Billings Area Bikeway and Trails Master Plan Update (2017)
MT87	Zimmerman Trl	Multi-use Trail from Highway 3 to Poly Dr	\$1,308,000	Billings Area Bikeway and Trails Master Plan Update (2017)
MT88	Unita Park/Twin Oaks Park	Multi-use Trail from Wicks Ln to Ditch Trail	\$547,000	Billings Area Bikeway and Trails Master Plan Update (2017)

				Billinge Area Billering and
NATOO	Courth of Courses and Dhud	Maulti una Turil forma MA/ Maialia La da Aranana Aus	¢071.000	Billings Area Bikeway and
MT89	South of Governors Blvd	Multi-use Trail from W Wicks Ln to Aronson Ave	\$871,000	Trails Master Plan
				Update (2017)
				Billings Area Bikeway and
MT90	Lockwood Tributary Trail	Multi-use Trail from Old Hardin Rd to Highway 87E	\$1,804,000	Trails Master Plan
				Update (2017)
				Billings Area Bikeway and
MT91	Central Ave	Multi-use Trail from Shiloh Rd to East of 64th St W	\$1,541,000	Trails Master Plan
IVIT 91	Central Ave		\$1,541,000	
				Update (2017)
				Billings Area Bikeway and
MT92	West of Governors Blvd	Multi-use Trail from South of W Wicks Ln to Constitution Ave	\$219,000	Trails Master Plan
				Update (2017)
				Billings Area Bikeway and
MT93	Innter Belt Loop Trail	Multi-use Trail from Alkali Creek Rd to Highway 3	\$3,367,000	Trails Master Plan
			+-,	Update (2017)
				Billings Area Bikeway and
14704	Disc Caral Dil	Maltinear Trail for an Caller a Data Data baile	¢ 400.000	J .
MT94	Blue Creek Rd	Multi-use Trail from Colleen Dr to Prestwick Rd	\$430,000	Trails Master Plan
				Update (2017)
				Billings Area Bikeway and
MT95	Broadwater Ave	Multi-use Trail from Shiloh Rd to unspecified	\$806,000	Trails Master Plan
				Update (2017)
				Billings Area Bikeway and
MT96	Monad Rd	Multi-use Trail from S 12th St W to Laurel Rd	\$221,000	Trails Master Plan
NVI 150		Multi-use that from 5 12th St W to Eaufer Ru	JZZ1,000	Update (2017)
				Billings Area Bikeway and
MT97	Hogans Slough Trail	Multi-use Trail from S 48th St W to Discovery Dr	\$1,778,000	Trails Master Plan
				Update (2017)
				Billings Area Bikeway and
MT98	Monad Rd	Multi-use Trail from S Shiloh Rd to East of S 64th St W	\$1,676,000	Trails Master Plan
				Update (2017)
				Billings Area Bikeway and
MT99	King Ave W	Multi-use Trail from S 44th St W to East of S 72nd St W	\$1,974,000	Trails Master Plan
1011 33	King Ave w		\$1,974,000	
				Update (2017)
				Billings Area Bikeway and
MT100	Lockwood Canal	Multi-use Trail from Nobelwood Dr to Hillner Ln	\$2,642,000	Trails Master Plan
				Update (2017)
				Billings Area Bikeway and
MT101	Coburn Rd	Multi-use Trail from Old Hardin Rd to South extent of Coburn Rd	\$2,921,000	Trails Master Plan
				Update (2017)
				Billings Area Bikeway and
MT102	Johnson Ln/Highway 87E	Multi-use Trail from Jim Dutchner Trail to Stonehaven Trl	\$5,123,000	Trails Master Plan
1011 102	Johnson Lil/ingnway 0/E		JJ,123,000	
				Update (2017)
			Ι.	Billings Area Bikeway and
MT103	Krumheuer Dr	Multi-use Trail from Old Hardin Rd to Mitzi Dr	\$497,000	Trails Master Plan
				Update (2017)
	E - Cald Ci / Eala da Ci / La			Billings Area Bikeway and
MT104	Enfield St/Toledo St/La	Multi-use Trail from Becraft Ln to Ford Rd	\$580,000	Trails Master Plan
-	Paz Dr			Update (2017)
	1		l	

MT105	Ford Rd		Multi-use Trail from East of Eagle Cliff Meadows Rd to Johnson Ln	\$669,000	Billings Area Bikeway and Trails Master Plan Update (2017)
MT106	S 52nd St W		Multi-use Trail from North of Rich Ln to South of Onyx Blvd	\$712,000	Billings Area Bikeway and Trails Master Plan Update (2017)
MT107	Nobelwood Dr		Multi-use Trail from Old Hardin Rd to Ford Rd	\$1,063,000	Billings Area Bikeway and Trails Master Plan Update (2017)
MT108	Highway 3 Multi-use Trail		Multi-use Trail from N 2th St to Apache Trail along south side of highway; intended to complement natural trails along the Rims; would hug highway right-of-way near private properties	\$2,250,000	Highway 3 Corridor Study (2015)
MT109	Highway 3 Bike/Pedestrian Underpasses		Install bike/pedestrian underpasses as needed for multi-use trail connection acros Zimmerman Trail, and north/south connections across Highway 3 for future development	\$500,000 each	Highway 3 Corridor Study (2015)
MT110	Highway 3 Multi-use Trail		Consider future paved multi-use trail on north side of highway as development occurs	\$2,000,000	Highway 3 Corridor Study (2015)
MT111	6th Avenue North Widening		Street widening project for a multi-use path from Main St. to 13th. PAVER funds will be used for the overlay.	\$450,000	City of Billings Capital Improvement Program, FY 2019-2023
MT112	Johnson Lane Multiuse Trail		Connects new trail alignment with Bypass	\$500,000	Lockwood TEDD Infrastructure Master Plan
MT113	Lower Lockwood Irrigation Ditch	n/a	Placing trails in the Lockwood Irrigation Ditch District; lower ditch trail would run from Maier Rd to Rykken Circle and Old Hardin Rd; parallel to Old Hardin Rd, may be an alternate route until solution for Old Hardin Rd can be obtained	\$200,000	Lockwood Pedestrian Safety District Non- Motorized Transportation Plan (2015)
MT114	Upper Lockwood Irrigation Ditch	n/a	Placing trails in the Lockwood Irrigation Ditch District; upper ditch trail would run from Dickie Rd, past Coburn Rd, and provides an alternative trail alignment for people wishing to connect from the Johnson area to Lockwood School; greatest potential to safely move people from east side of Lockwood ubranized area to the west side; opportunities for tourism route	\$30 per linear foot	Lockwood Pedestrian Safety District Non- Motorized Transportation Plan (2015)
MT115	Johnson Lane	n/a	Interest from property owners to construct trail corridor linking Johnson Ln at I-90 north to the Yellowstone River	Unknown	Lockwood Pedestrian Safety District Non- Motorized Transportation Plan (2015)
MT116	Bicycle Tourist Route	n/a	Route to promote tourism within the LPSD; starting point at Holiday Inn Express; route follows Lockwood Irrigation District canal over to Coburn Rd; route then extends to the Four Dances Natural Area and Pictograph Caves State Park; route could extend to Billings with an Interstate Bridge connection, connecting into the proposed "Marathon Loop"; tourists staying at Holiday Inn Express could potential ride north towards the future Dover Park, connect tot the Heights Kiwanis Bike trail, and also tie into the Marathon Loop adjustments for inflation to current year dollars	Unknown	Lockwood Pedestrian Safety District Non- Motorized Transportation Plan (2015)

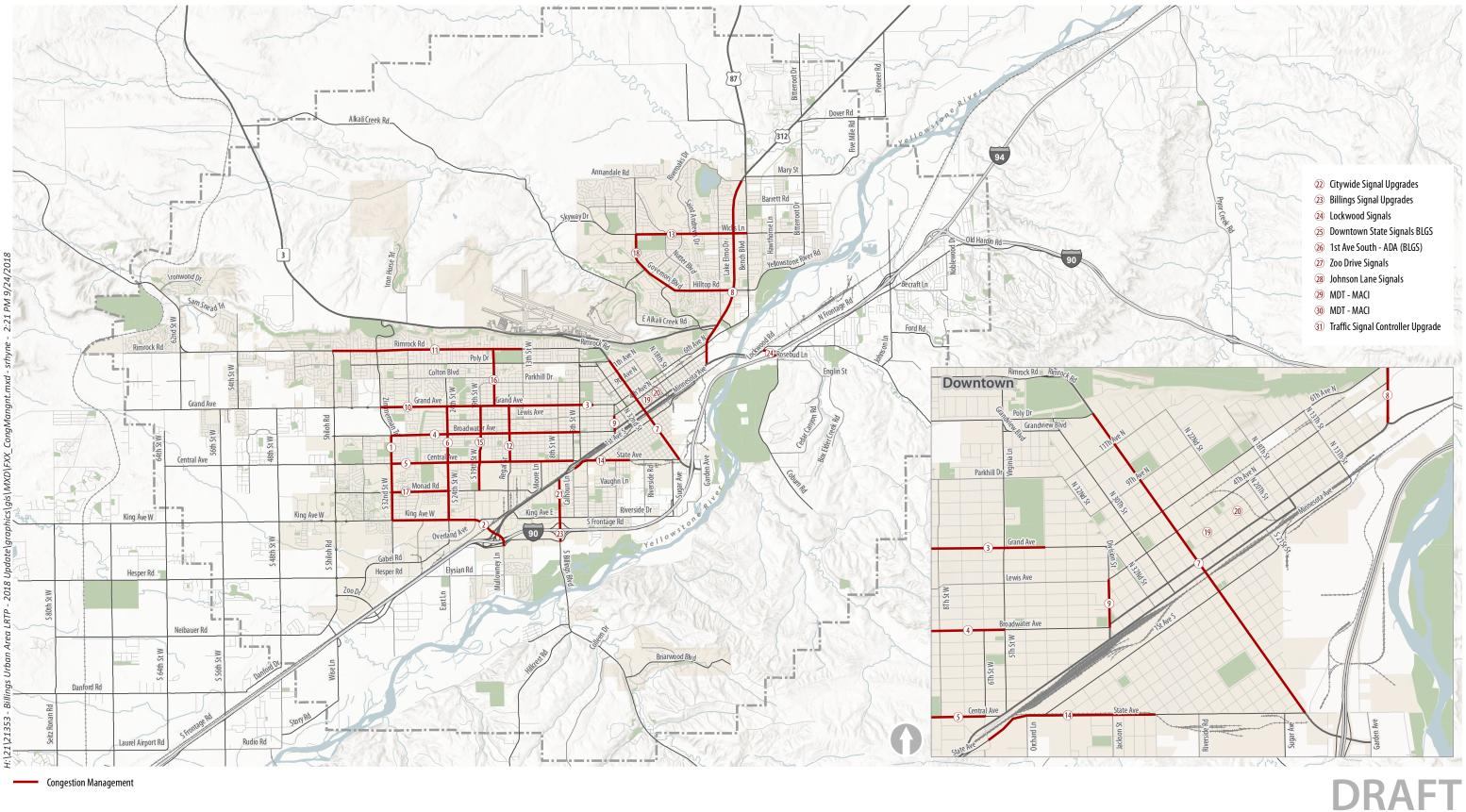
<sup>1</sup> Cost estimates from recent studies when available with adjustments for inflation to current year dollars



Roadway Projects

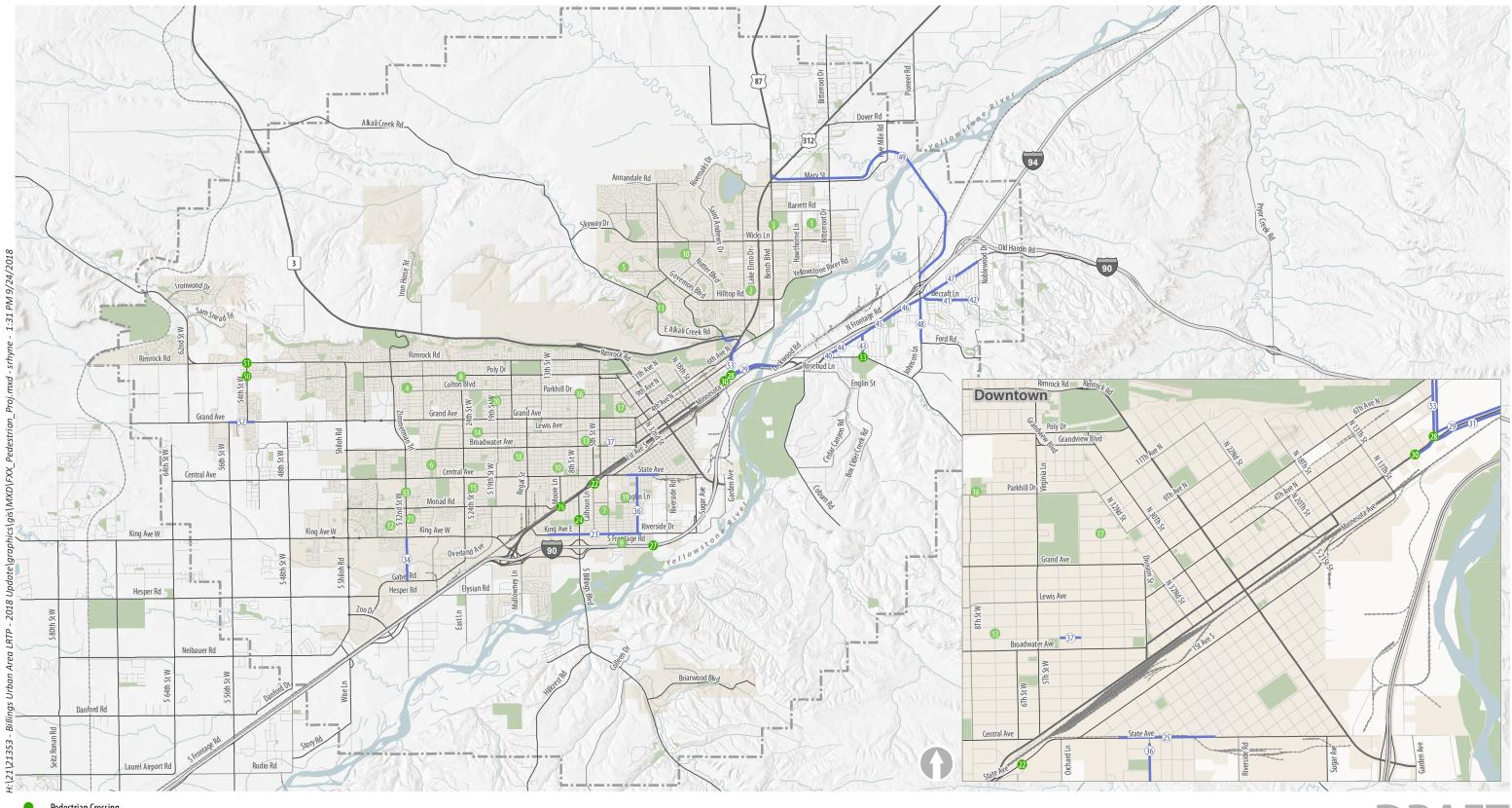
## Intersection and Roadway Projects

## Figure XX



Congestion Management

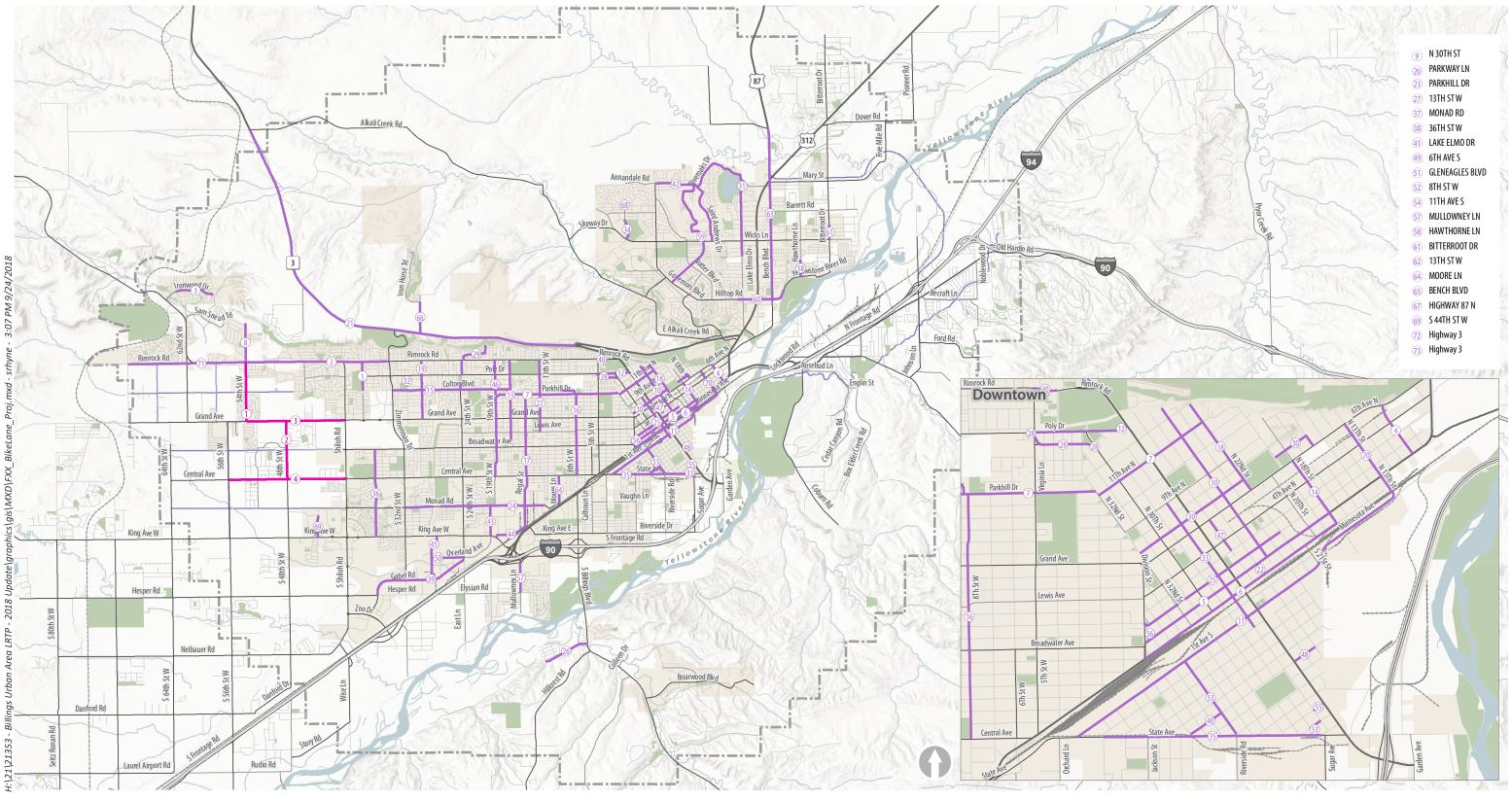
## Figure XX **Congestion Management Projects**



- Pedestrian Crossing
- Safe Routes to Schools
- Pedestrian Projects

## Figure XX Pedestrian Projects

## 



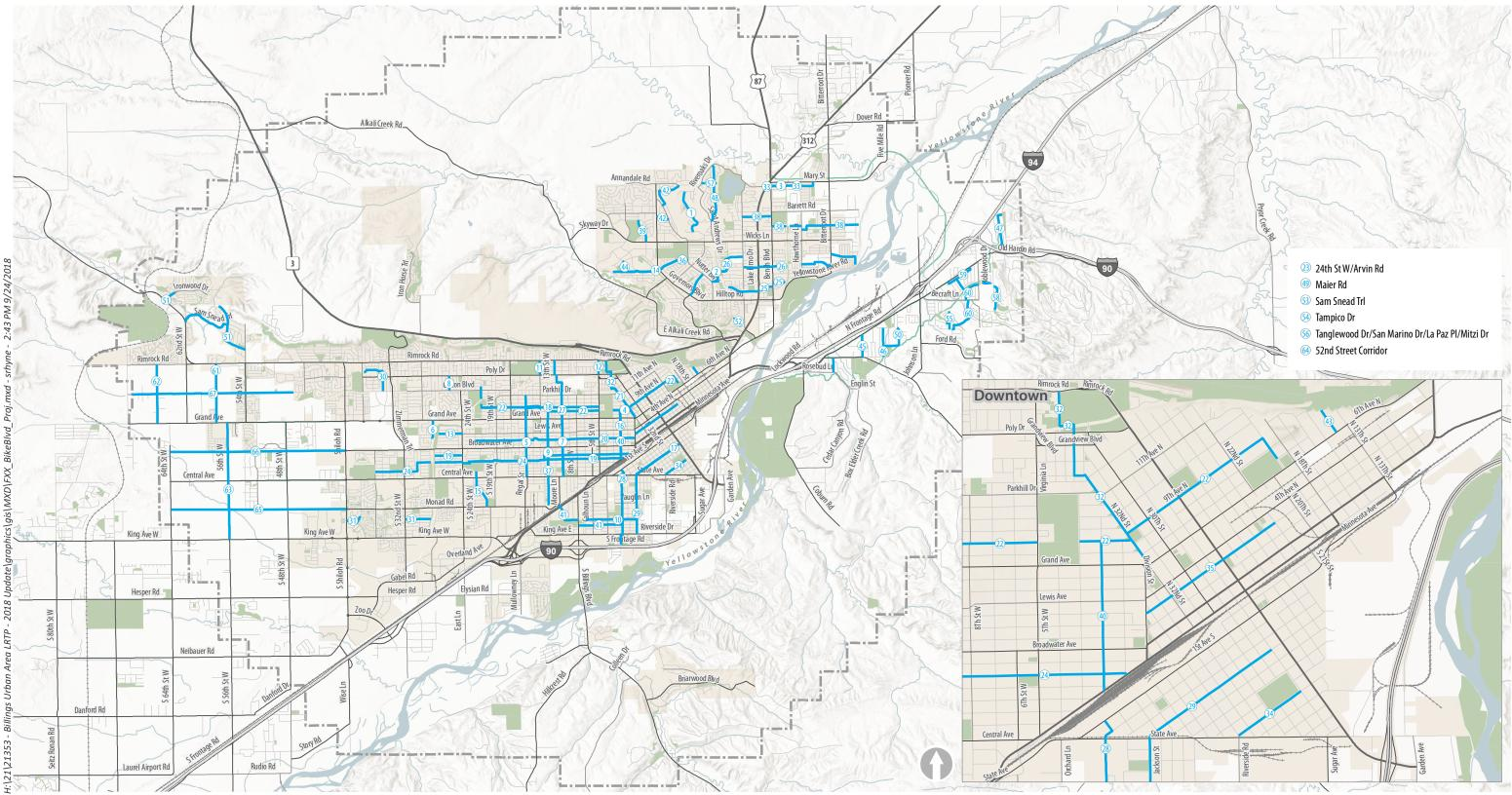
Bicycle Lane

Buffered Bike Lane

## **Bicycle Lane and Buffered Bike Projects**

Figure XX





Bicycle Boulevard

## Figure XX **Bicycle Boulevard Projects**



## What zip code do you live in?

What modes of transportation do you use? (check all that apply)

- Car/Truck/Motorcycle
- Bike Walk
- $\square$
- Public Transportation Other:

## **Project Areas**

Please rank below the project areas that you would most like to see the MPO prioritize.



Project Area	Rank Top 3 (1, 2, 3)
Roadway	
Intersection	
Congestion Management	
Pedestrian	
Bicycle	
Trail	
Transit	
Freight	
Rail	
Other	

Are there any projects you did not see on the project maps that you would like to see added? Please explain.

Are there any projects you saw on the project maps that you would like to see revised or removed? Please explain.

If you would like to receive project updates, please fill out the information below.

Name: \_\_\_\_\_

Email: \_\_\_\_\_

Please leave your completed comment sheet at the sign-in table. If you would like to complete it at a later date, please send it to the YCPB, 2825 3rd Avenue North, 4th Floor, Billings, MT 59101. While your comments are always welcome, they can be best utilized if received by October 9, 2018. Thank you!