

CET 2040 Transit Master Plan

TAC Meeting #2 – Sisters

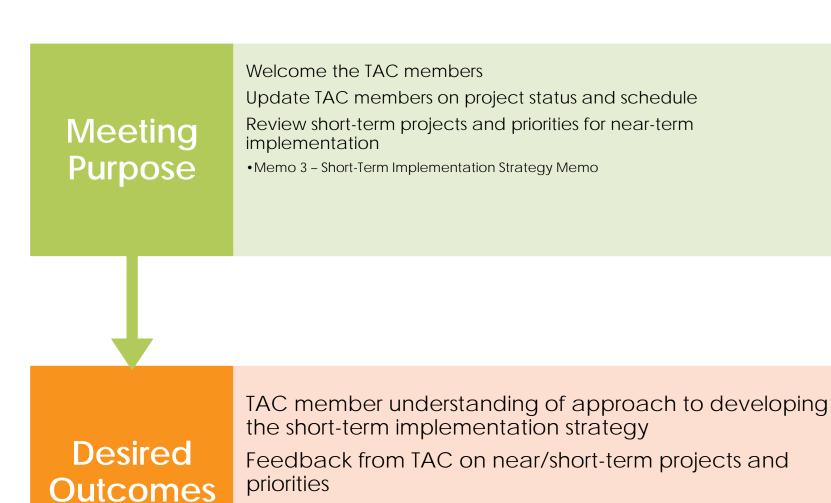
(Local TAC Meetings)

March 12th, 2019





Meeting Purpose and Desired Outcomes



Project team understands TAC member priorities for

near-term project implementation



Meeting Agenda

TIME	SUBJECT	LEAD PRESENTER	GUIDANCE REQUESTED
1:30	Welcome and Introductions	Andrea Breault COIC	
1:40	Project Status and Schedule	Andrea	Confirm Understanding, Questions for Clarification
1:55	Short-Term Projects and Priorities (Memo 3)	Andrea Breault COIC Oren Eshel Nelson Nygaard	 Memo 3 – Short-Term Implementation Strategy Are there other projects in past plans that should be considered for the near-term (next 1-2 years)? How should these projects be prioritized? Are there other projects that should be considered for the short-term (3-5 years)?
2:55	Next Steps/Adjourn	Andrea	



Project Status and Schedule

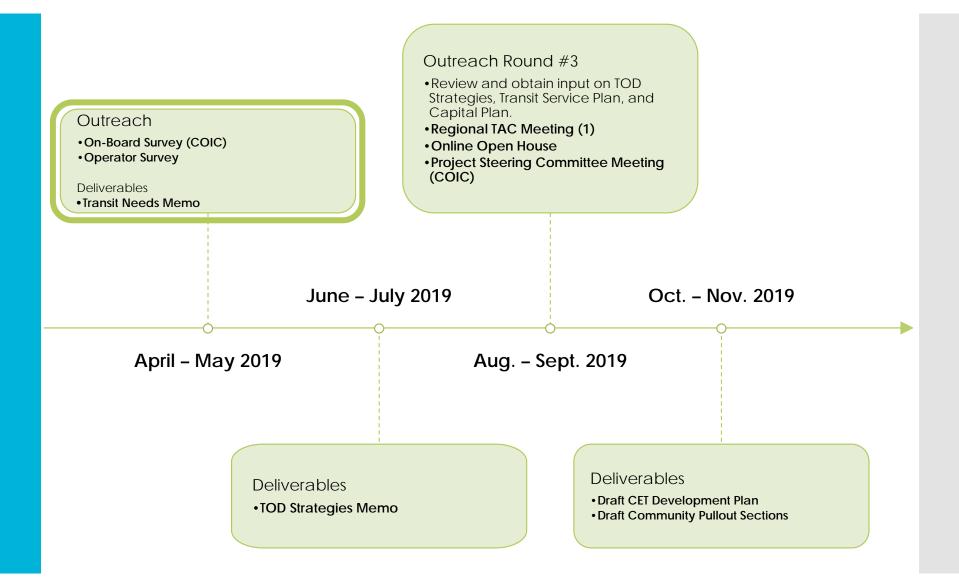
(Month 1-6)

Outreach Round #1 Review project background, Outreach Round #2 roles and responsibilities, project •Review TAC and Open House schedule, and procedures for feedback making decisions or providing feedback. • Review Short-Term Implementation Strategy Memo • Review Public Involvement Strategy, Existing Conditions, • Discuss Needs memo **Kickoff Meeting** and Planning Precedent development Public Involvement and memos. Local TAC Meeting (6) (COIC) • Discuss vision and goals, and **Communications Strategy** Local Open Houses (6) (COIC) short-term priorities. Project Steering Committee **Project Website** Regional TAC Meeting (1) Meeting (COIC) Online Open House Local Open Houses (6) (COIC) Project Steering Committee Meeting Dec. 2018 March 2019 Nov. 2018 **April 2019** Jan. - Feb. 2019 **Deliverables** Deliverables Short-Term Implementation Strategy • Existing Conditions Memo Memo Planning Precedent Memo



Project Status and Schedule

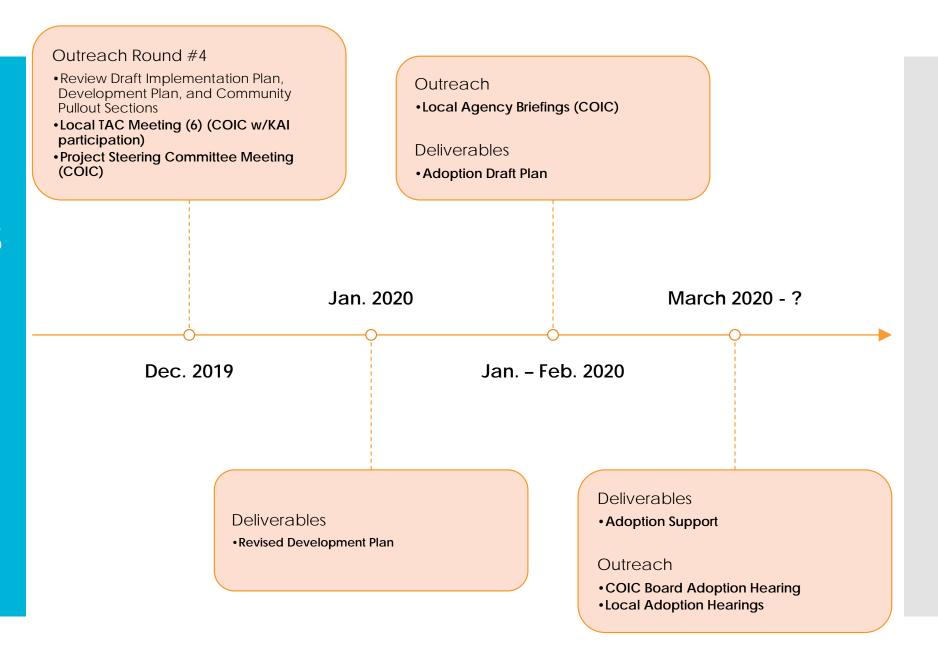
(Month 7-13)





Project Status and Schedule

(Month 14-17+)





Memo 3



Memo 3 – Short-Term Implementation Strategy

- Introduction
- Project Sources and Prioritization Criteria
- Evaluation of Potential Projects
- Detailed List of Project Components (Tasks)



Memo 3: Introduction

Potential Short-Term Projects

• Identifies projects prioritized in past plans and additional public priorities established in outreach efforts.

Project Screening & Prioritization

• Defines a methodology for screening and reprioritizing potential projects for the Qualified Entities' (QE's) STIF plans.

Recommendations for STIF Committee

• Provides preliminary short-term opportunity recommendations for consideration by the STIF Advisory Committee for each QE. STIF Advisory Committee to rank projects within 100% and 130% project lists.



Implementation Time Frames

- Near-term (FY 2019-2021):
 - Project is in an adopted plan (STIF requirement)
 - Project is reasonably well defined
- Short-term (FY 2022-2023):
 - Project is not in an adopted plan (not eligible for STIF funding until after TDP adoption)
 - Project requires additional definition



Sources of Potential Projects

Identified based on Memo 2 (Planning Precedents) and other sources

- Locally-adopted plans and policies eligible for STIF funding in near-term (FY 2019-21):
 - Central Oregon Regional Transit Master Plan (2013)
 - CET Rural Expansion Plan (2016)
 - Bend MPO Public Transit Plan (2013)
 - Central Oregon Coordinated Human Services Transportation Plan (2018)
 - Local Transportation System Plans or Transit Plans
- Other sources eligible for STIF funding in short-term (FY 2022-23) once CET 2040 plan is adopted:
 - Public outreach conducted for CET 2040 Transit Master Plan
 - Critical operational issues identified in Memo 1 (Existing Conditions) and/or by CET staff



Screening Questions & Criteria

Adopted Plan (Required)

Is the project in an adopted local/regional plan?

STIF Goals Does the project align with one or more of the seven STIF goals (following slides)

CET Goals Does the project align with one or more draft CET goals (following slides)

Critical Operational Issues Does the project address a critical operational issue or need (near-term implementation)?



STIF Goals

Criterion 1

•Increased frequency of bus service to areas with a high percentage of Low-Income Households.

Criterion 2

• Expansion of bus routes and bus services to serve areas with a high percentage of Low-Income Households.

Criterion 3

•Fund the implementation of programs to reduce fares for public transportation in communities with a high percentage of Low-Income Households.

Criterion 4

• Procurement of low or no emission buses for use in areas with 200,000 or more. [Irrelevant to CET]

Criterion 5

• The improvement in the frequency and reliability of service between communities inside and outside of the Qualified Entity's service area.

Criterion 6

• Coordination between Public Transportation Service Providers to reduce fragmentation in the provision of transportation services.

Criterion 7

• Implementation of programs to provide student transit service for students in grades 9-12.



CET Goals (Draft)

Goal 1

• Develop and maintain a public transit system that is well integrated with local communities, planning documents, and partner agencies.

Goal 2

• Provide convenient and attractive public transit choices for users throughout Central Oregon both within and between communities.

Goal 3

• Make riding easy and comfortable with improved stop amenities and information about how to ride readily available to residents, employees, and visitors.

Goal 4

• Enhance transit options to provide a time and cost competitive alternative to traveling by automobile and increase transit ridership while reducing automobile dependency.

Goal 5

• Evaluate emerging technologies and transit service models and how they might be used to support transportation options in Central Oregon.



Memo 3: Project Evaluation and Prioritization

Evaluation criteria to support prioritization

Community Support

Priorities from recent outreach for the TDP, or past plans

Demographics Number of people, low-income households (200% of federal poverty level), and jobs served within ½ mile

Service to Grade 9-12 Schools

Service to within ½ mile of high schools (grades 9-12)

Regional Connections

Connections between qualified entities or other transit service providers



- 237 participants during online open house (Jan-Feb 2019)
 - 19 Crook County residents
 - 121 Deschutes County residents
 - 14 Jefferson County residents
 - 83 unspecified residents
- Key takeaways:
 - **Systemwide**: Real-time information, reliability, customer information
 - Community Connector: More frequent, longer service hours, and Saturday service. Highest need on Redmond-Bend route.
 - Bend Local System: More frequent service, additional routes, longer weekday hours
 - Local Transit in Smaller Cities: additional input needed to define local priorities



	Overall	Assessment of Relative Priority by Geography			
Service Priorities and Needs	Assessment (237)	Crook County (19)	Deschutes County (121)	Jefferson County (14)	Unspecified County (83)
Bend Service Priorities					
More frequent routes	High	High	High	Medium	High
Additional service routes	Medium	Low	High	Low	Low
Additional service days	Low	Medium	Low	Medium	Low
Extended weekday hours	Medium	High	Medium	High	Medium
Extended Saturday hours	Low	Medium	Low	High	High
Community Connector/Other Rural Local Se	rvice Priorities				
More frequent routes	High	Low	High	Low	High
Additional service days	Medium	Medium	Medium	Low	Medium
Extended hours	Medium	Medium	High	High	Low
Rural Local City Circulators	High	High	High	Medium	High
Rider Experience Priorities					
Access to transit	Low	Medium	Low	Medium	Low
Shelters & bus stops	Medium	Medium	Medium	High	Medium
Technology	Medium	High	Medium	Medium	Low
Customer service/reliability	Medium	High	Low	High	High
Coverage Needs					
Better service in Bend	High	Low	High	Low	Medium
More Community Connector service	High	Medium	Medium	Medium	High
Expanded local services	Medium	High	Medium	High	Low
More connections outside Central Oregon	Low	Low	Low	Medium	Low



	Overall	Assessment of Relative Priority by Geography				
Service Priorities and Needs	Assessment (237)	Crook County (19)	Deschutes County (121)	Jefferson County (14)	Unspecified County (83)	
Bend Service Needs Service Fred	luency					
South 3 rd Street	High	Low	High	Low	High	
Brookswood	Low	Low	Medium	Low	Low	
Newport Ave	Medium	High	Low	Low	High	
North 3 rd Street	High	Low	High	Medium	High	
Wells Acres	Medium	Medium	Medium	Low	Medium	
Reed Market	Medium	Medium	Medium	High	Medium	
Greenwood Ave	High	High	High	High	High	
Colorado	Low	High	Low	Medium	Low	
Galveston/14 th	Low	Low	Low	Medium	Low	
Bend Service Needs New Service)					
Northwest Bend	Low	Medium	Low	Medium	Low	
Northeast Bend	High	High	High	Low	High	
Southwest Bend	Low	Low	Medium	Low	Low	
Southeast Bend	High	Medium	High	Low	Low	
Downtown Core	Medium	Medium	Medium	Medium	High	
Century/14 th Street corridor	Low	Low	Low	Low	Low	
3 rd Street corridor	Medium	Medium	Medium	Low	High	
OSU-Cascades area	Medium	Low	Medium	Medium	Medium	
St. Charles area	High	High	High	High	High	



	Overall	Assessment of Relative Priority by Geography					
Service Priorities and Needs	Assessment (237)	Crook County (19)	Deschutes County (121)	Jefferson County (14)	Unspecified County (83)		
Community Connector Needs Service Frequency							
Warm Springs-Madras	Low	Low	Low	High	Medium		
Madras-Redmond	Medium	Medium	Medium	High	Medium		
Redmond-Bend	High	Medium	High	Medium	High		
Prineville-Redmond	Medium	High	Medium	Medium	High		
Sisters-Redmond	Low	Medium	Low	Medium	Low		
Sisters-Bend	Low	Low	Low	Low	Low		
Bend-La Pine	Medium	Low	High	Low	High		
Community Connector Needs Sa	turday Service						
Warm Springs-Madras	Medium	Medium	Low	High	Low		
Madras-Redmond	Medium	Medium	Medium	High	Low		
Redmond-Bend	High	High	High	Medium	High		
Prineville-Redmond	Medium	High	Medium	Medium	Medium		
Sisters-Redmond	Low	Medium	Low	Medium	Low		
Sisters-Bend	Low	Low	Medium	Low	Medium		
Bend-La Pine	Medium	Medium	High	Low	High		



	Overall	Assessment of Relative Priority by Geography				
Service Priorities and Needs	Assessment (237)	Crook County (19)	Deschutes County (121)	Jefferson County (14)	Unspecified County (83)	
Local Service Needs New Fix	xed-Route/Deviat	ed Route				
Culver	Low	Low	Low	Medium	Low	
La Pine	Medium	Medium	High	Low	Medium	
Madras	Medium	Medium	Medium	High	Medium	
Metolius	Low	Low	Low	Medium	Low	
Prineville	High	High	Medium	Low	High	
Redmond	High	High	High	Medium	High	
Sisters	Low	Medium	Medium	Low	Medium	
Warm Springs	Medium	Low	Medium	High	Low	
Local Service Needs More D	ial-a-Ride Service	e				
Bend	High	Medium	High	Low	High	
Culver	Low	Low	Low	Medium	Low	
La Pine	Medium	Low	High	Low	Medium	
Madras	Medium	Medium	Medium	High	Low	
Metolius	Low	Low	Low	Medium	Low	
Prineville	High	High	Medium	Low	High	
Redmond	High	High	High	Medium	High	
Sisters	Low	Medium	Low	Low	Low	
Warm Springs	Medium	Low	Low	High	Medium	



	Overall	Assessment of Relative Priority by Geography					
Service Priorities and Needs	Assessment (237)	Crook County (19)	Deschutes County (121)	Jefferson County (14)	Unspecified County (83)		
Information & Technology Needs Information Sharing							
Wifi on buses	Low	Medium	Low	Low	Low		
Real-time arrival displays on shelters	High	Medium	High	Medium	High		
One app for fare payment and trip planning	Medium	High	Medium	Medium	Medium		
Real-time arrival displays on buses	Low	Low	Low	High	Medium		
Configure fare payments to allow credit cards on buses	High	High	Medium	High	Medium		
Information & Technology Needs Physical Improvements							
Better signage	High	High	Medium	Medium	Medium		
Visitor kiosks	Low	Low	Low	Low	High		
Better maps	High	Medium	High	High	Low		



Categories of Potential Projects

System Wide Projects of systemwide scope and significance, including vehicle replacement, capital technology projects, and programs

Community Connector

Projects related to the regional system connecting communities in Central Oregon

Local Fixed-Route Service Projects specific to fixed-route and demand-response service or facilities in Bend

Local
Service
In Smaller
Cities

Projects related to enhancing local service and facilities in communities including Redmond, Prineville, Madras, La Pine, Sisters, and Warm Springs



CET Service Types

Community Connector

 Limited stop service connecting communities

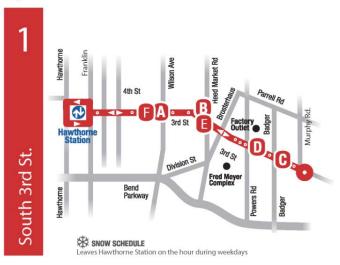


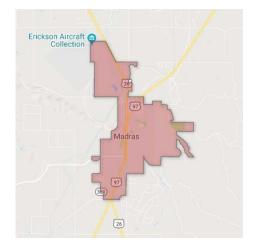
- Fixed stops and set schedule
- Plus ADA Paratransit within ¾ mile of fixed-route for persons with disabilities



- Curb-to-curb service
- Within smaller communities:
 - Open to general public
- Within Bend:
 - Limited to low-income seniors age 60+ (because there is fixed-route service and ADA Paratransit)









CET Service Types

Flex-Route (Deviated Fixed-Route)

- Fixed-route with some set stops
- Can "deviate" up to ¾
 mile (flexible) from the
 route with an advance
 reservation
- Open to general public
- Alternative to demandresponse service within smaller communities or as local service segment on Community Connector

Madras Flex-Route (Route 20)





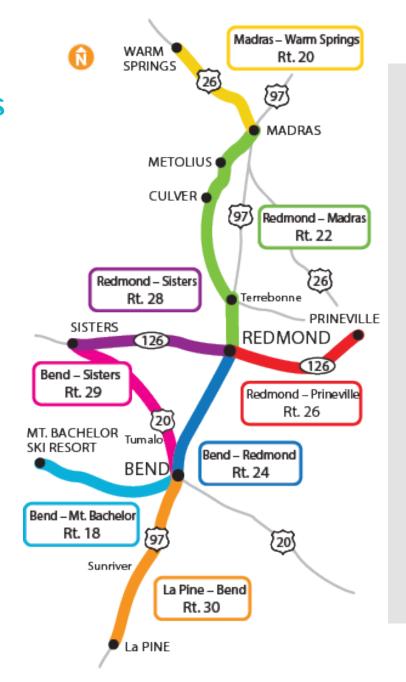
Systemwide Needs

- Replace end-of-life vehicles
 - Make transit reliable, comfortable, and attractive
- Technology
 - Replace dispatch system
 - More efficient scheduling
 - On-demand, mobile capabilities
 - Real-time information signage at secondary hubs:
 - North Bend
 - La Pine
 - Madras
- Marketing and outreach
 - Outreach for new/enhanced service, improve information and branding



Community Connector Overview of Potential Projects

- Additional AM/PM trips
 - Work/school trips
- More frequent AM/PM trips
 - Additional vehicles = highest cost
 - Priority: Route 24 Redmond-Bend
- Midday trips
 - Some routes have no midday service
 - Convenient for non-work trips (medical, shopping, etc.)
 - But can be lower ridership (varies)
- Later evening trips
 - Students, service sector jobs, entertainment
- Saturday service
 - Requires systemwide coordination
- New Routes
 - Madras-Warm Springs-Government Camp





Local Service in Bend Overview of Potential Projects

- More frequent weekday service on key routes
 - 3rd Street (1 and 4)
 - Greenwood (7)
 - Downtown Bend (short route)
 - Others?
- Early evening service hours
- New routes (additional buses and stops)
 - Northeast Bend
 - Southeast Bend
- Saturday frequency and/or longer hours
- Limited Sunday service
- Capital improvements



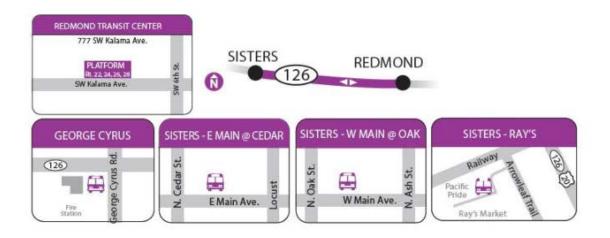
Local Service in Smaller Cities Overview of Potential Projects

- Fixed-route service in Redmond?
- Introduce/expand flex-route service
 - Some fixed stops and schedules, with the ability to deviate
 - Community Connecter bus can do local pickups/drop-offs
 - And/or can be operated by the Dial-A-Ride bus
 - Local design process needed
- Capital improvements
 - Bus stops for fixed-route or flex-route service
 - Real-time information at "secondary" hubs



Community Connector

- Route 28 Sisters-Redmond
 - Specific trips?
 - Additional stops?



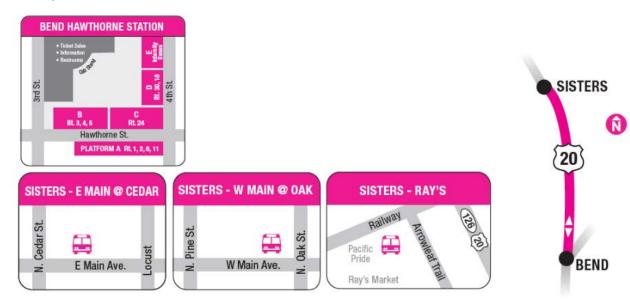
NOTE: Mon-Fri only. No Saturday or Sunday Service.

	REDMOND HUB	GEORGE CYRUS	E. MAIN @ CEDAR	W. MAIN @ OAK	RAYS' FOOD PLACE	GEORGE CYRUS	REDMOND HUB
	6:12	-	6:38	6:40	6:43	-	7:13
AM 🛧	7:23	7:43	7:50	7:52	7:55	8:06	8:26
PM 🖖	2:40	3:00	3:07	3:09	3:12	3:23	3:43



Community Connector

- Route 29 Sisters-Bend
 - Specific trips?
 - Additional stops?



NOTE: Mon-Fri only. No Saturday or Sunday Service.

	HAWTHORNE STATION	E. MAIN @ CEDAR	W. MAIN @ OAK	RAYS' FOOD PLACE	HAWTHORNE STATION
AM 🛧	6:40	7:08	7:10	7:13	7:47
PM 🖖	3:45	4:13	4:15	4:18	4:52
	5:10	5:38	5:40	5:43	6:17



Community Connector

- Routes 28/29
 - Specific trips?
 - Additional stops?
 - Black Butte Ranch?







Input on Near / Short-Term Priorities to/from Redmond


Community Connector

- Input on other routes?
 - Route 24 Redmond-Bend









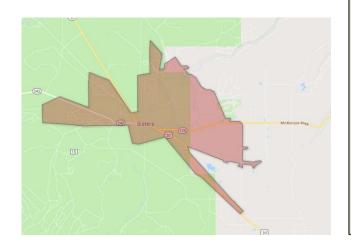
			J
b	01-	20	16

	SOUTHBOUND			NORTHBOUND			
	REDMOND HUB	HWY 97 @ ROBAL	HAWTHORNE STATION	HAWTHORNE STATION	ROBAL @ HUNNELL	REDMOND HUB	
	5:55	6:17	6:27	6:37	6:44	7:12	
	7:22	7:44	7:54	8:04	8:11	8:39	
	8:54	9:16	9:26	9:36	9:43	10:11	
AM 🛧	10:21	10:43	10:53	11:03	11:10	11:38	
PM ↓	12:23	12:45	12:55	1:05	1:12	1:40	
	2:23	2:45	2:55	3:05	3:12	3:40	
	3:50	4:13	4:23	5:05	5:12	5:40	
	5:50	6:12	6:22	6:32	6:39	7:07	
	7:10	7:32	7:42	7:52	7:59	8:27	

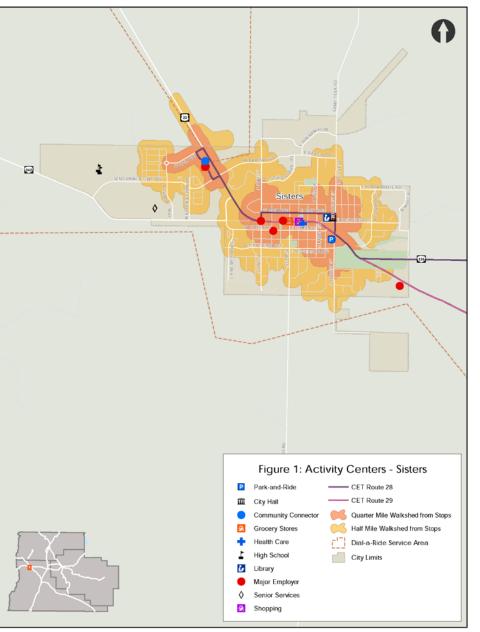


Local Service in Sisters

- Existing Dial-A-Ride
 - Tuesdays Only
 - 9:30-10:30 AM & 1-2 PM
- Potential Enhancements
 - Daily Dial-A-Ride service?
 - Flex route?
 - Community Connector extension?
 - Other?



¼ and ½ mile Walkshed of Community Connector Stops



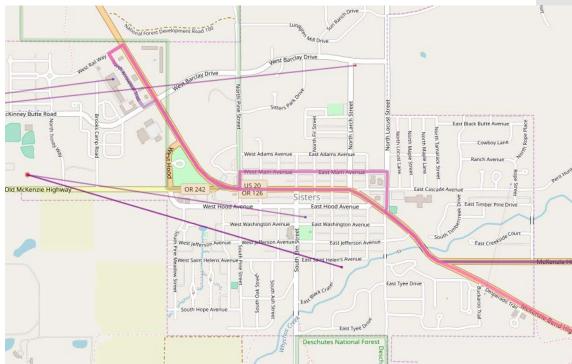


Local Service in Sisters

- Existing Dial-A-Ride
 - Tuesdays Only
 - 9:30-10:30 AM & 1-2 PM
- Potential Enhancements
 - Daily Dial-A-Ride service?
 - Flex route?
 - Community Connector extension?
 - Other?

Existing Dial-A-Ride Trips (2018)







Additional Short-Term Projects (Beyond FY 2019-2021)

- Not in an adopted plan or may need more definition/public input through master plan process:
 - Fare Programs
 - Ride-Hailing Services (e.g., Uber, Lyft, Taxis) Subsidy Pilot Program
 - Vanpool Programs
 - Service to Government Camp
 - Service to Sunriver area



Memo 2: Existing and Projected Funding

Statewide Transportation Improvement Fund

 STIF will provide an additional \$1.5 M in FY 2019 and an additional \$3.4 M to \$3.9 M in FY 2020 and FY 2021 for transit expansion/enhancement

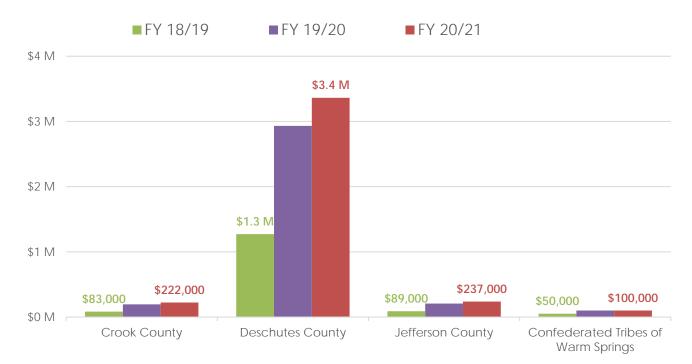




Memo 3: How to prioritize new funds?

Statewide Transportation Improvement Fund

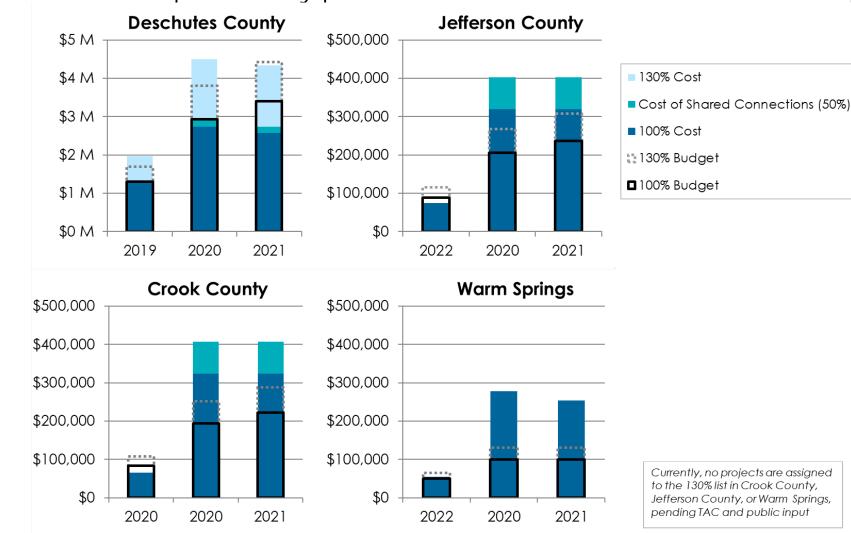
- Qualified Entities (QEs) allocate funds to a ranked list of projects
- Projects may be within one or multiple Qes
- FY 2019: partial year focused on one-time costs
- Goal of Memo 3 and TAC meetings: develop consensus around how to prioritize funds across the region





Costs vs. Available Funds - FY 2019 to 2021

Based on preliminary priorities/allocations



Summary of Costs - FY 2021

Deschutes County

- 100% List: **\$2.5 M** out of **\$3.4 M** allocated to projects
- With 130% List: \$4.3 M
 - Funding could be reserved for future priorities or 130% list items could be prioritized onto 100% list.
- Does not include shared connections
 - Route 26 serves Deschutes and Crook Counties
 - Route 22 serves Deschutes and Jefferson Counties
 - Total of \$333,000 in potential costs would need to be split by the QEs in some way
- Assuming a 50% split of shared connections:
 - Deschutes County 100% list: \$2.7 M out of \$3.4 M
 - Additional \$700,000 available

Summary of Costs - FY 2021

Crook County

- 100% List: **\$323,000** exceeds **\$222,000** in funds
- 130% List: no additional projects (to be classified based on TAC/public input)
- Does not include shared connections
 - Route 26 serves Deschutes and Crook Counties
 - Route 22 serves Deschutes and Jefferson Counties
 - Total of \$333,000 in potential costs would need to be split by the QEs in some way
- Assuming a 50% split of shared connections:
 - Crook County 100% list: \$407,000
 - Exceeds 100% projection by \$185,000

Summary of Costs - FY 2021

Jefferson County

- 100% List: **\$319,000** exceeds **\$237,000** in funds
- 130% List: no additional projects (to be classified based on TAC/public input)
- Does not include shared connections
 - Route 26 serves Deschutes and Crook Counties
 - Route 22 serves Deschutes and Jefferson Counties
 - Total of \$333,000 in potential costs would need to be split by the QEs in some way
- Assuming a 50% split of shared connections:
 - Jefferson County 100% list: \$402,000
 - Exceeds 100% projection by \$165,000



Summary of Costs - FY 2021

Confederated Tribe of Warm Springs

- 100% List: **\$254,000** exceeds **\$100,000** in funds
- 130% List: no additional projects (to be classified based on TAC/public input)
- Currently includes 100% of cost of Government Camp route on weekdays and Saturdays
- No current assumptions for cost sharing with other QEs
- Exceeds 100% projection by \$154,000
 - Other funding sources may be available



Near / Short-Term Priorities for Sisters

Discussion

- What are the priorities among the identified projects?
 - Local service or facilities in Sisters?
 - Community Connector Routes 28 and 29
 - Other Community Connector routes?
 - Local service connections in Bend, Redmond, or other communities?
 - Service on weekdays vs. Saturdays?
- Are there other needs that have not been included and what is the time frame?
 - Near-term (1-2 years within current STIF plan)
 - Short-term (3-5 years subsequent STIF plans or other funding sources)

Next Steps

- Local Open Houses
 - Following local TAC meetings
- Project Steering Committee (RPTAC)
 - 4/3/2019 (1:30 3:30)
- Revise priorities based on inputs
 - Each QE's STIF Advisory Committee ranks projects within 100% and 130% lists
 - STIF Plans are due May 1, 2019
- Next TAC Meeting
 - Needs, TOD Strategies, Transit Service Plan, and Capital Plan
 - Occurring regionally August/September