

CET 2040 Transit Master Plan

TAC Meeting #2 - Madras

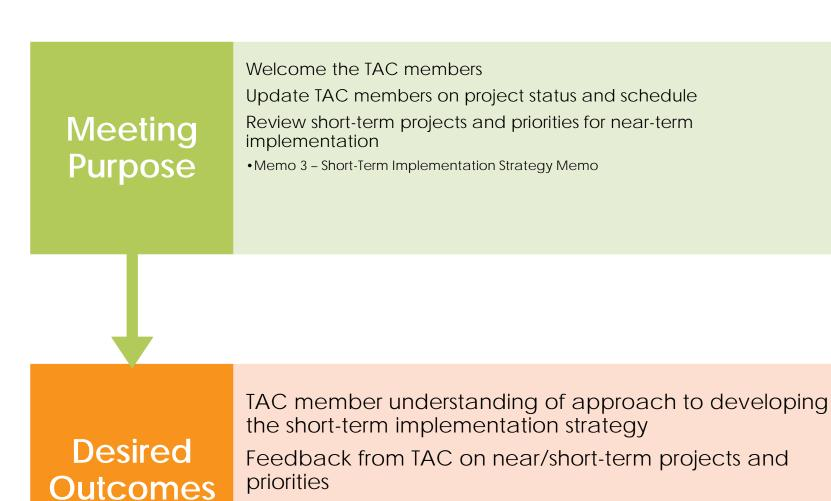
(Local TAC Meetings)

March 13th, 2019





Meeting Purpose and Desired Outcomes



Project team understands TAC member priorities for

near-term project implementation



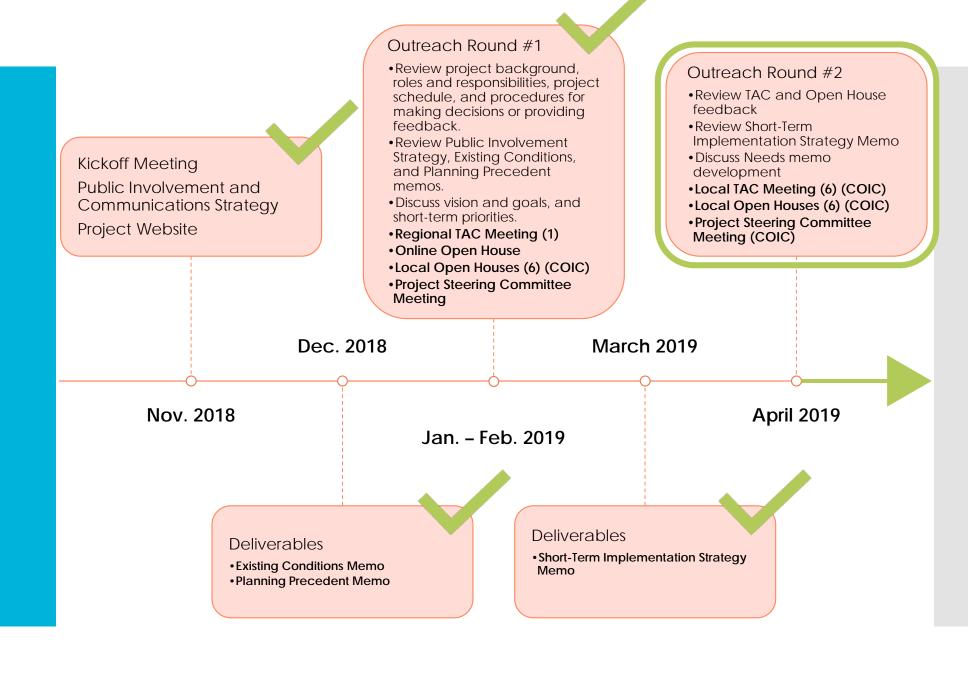
Meeting Agenda

TIME	SUBJECT	LEAD PRESENTER	GUIDANCE REQUESTED
1:30	Welcome and Introductions	Andrea Breault COIC	
1:40	Project Status and Schedule	Andrea	Confirm Understanding, Questions for Clarification
1:55	Short-Term Projects and Priorities (Memo 3)	Andrea Breault COIC Oren Eshel Nelson Nygaard	 Memo 3 – Short-Term Implementation Strategy Are there other projects in past plans that should be considered for the near-term (next 1-2 years)? How should these projects be prioritized? Are there other projects that should be considered for the short-term (3-5 years)?
2:55	Next Steps/Adjourn	Andrea	



Project Status and Schedule

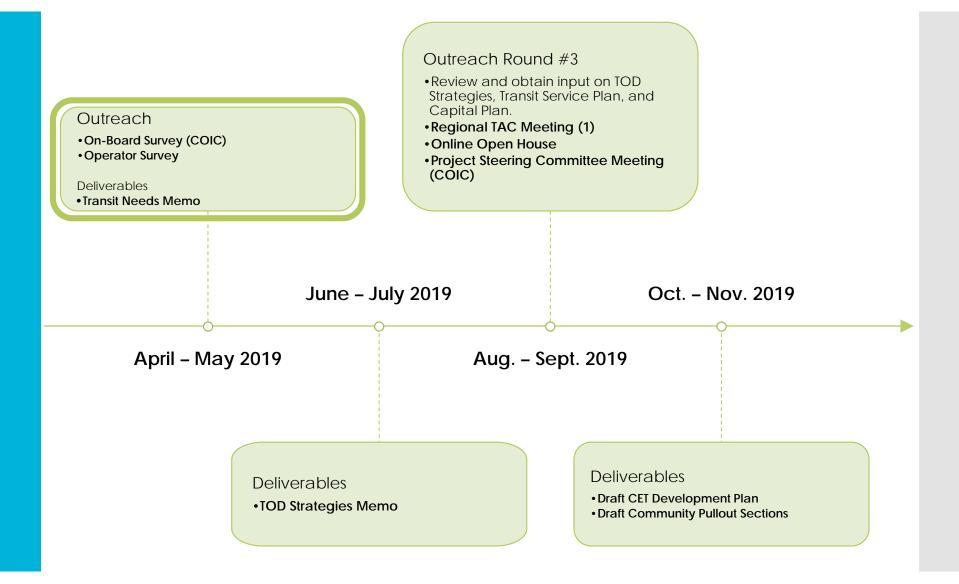
(Month 1-6)





Project Status and Schedule

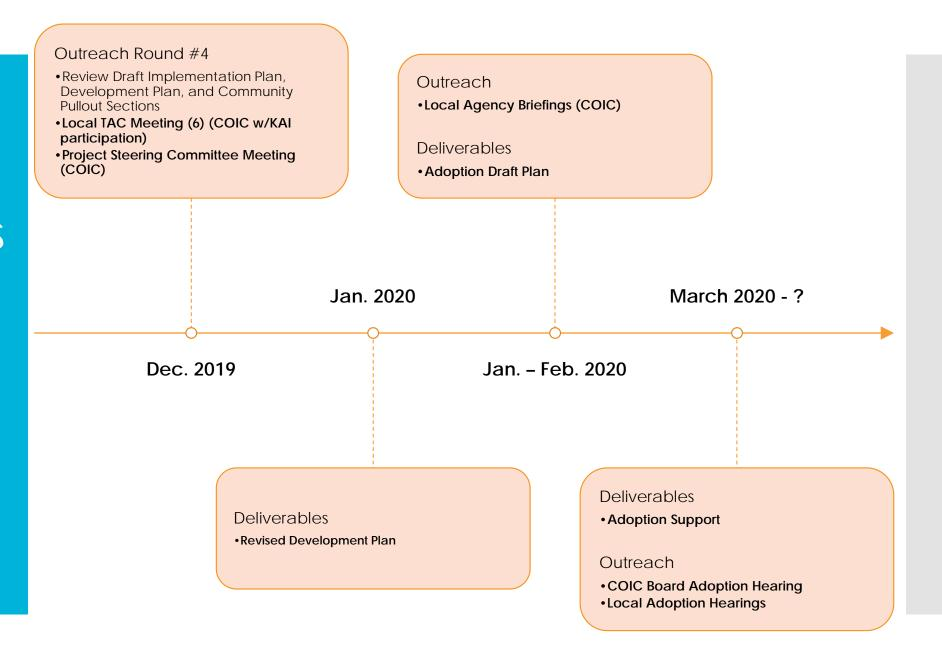
(Month 7-13)





Project Status and Schedule

(Month 14-17+)





CET Service Types

Community Connector

 Limited stop service connecting communities

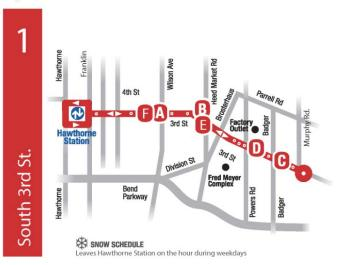


- Fixed stops and set schedule
- Requires door-to-door ADA Paratransit within ¾ mile of fixed-route for persons with disabilities



- Curb-to-curb service
- Within smaller communities:
 - Open to general public
- Within Bend:
 - Limited to low-income seniors age 60+ (because there is fixed-route service and ADA Paratransit)









CET Service Types

Flex-Route (Deviated Fixed-Route)

- Fixed-route with some set stops
- Can "deviate" up to ¾ mile (flexible) from the route with an advance reservation
- Open to general public
- Alternative to demandresponse service within smaller communities or as local service segment on Community Connector

Madras Flex-Route (Route 20)





Memo 3



Memo 3 – Short-Term Implementation Strategy

- Introduction
- Project Sources and Prioritization Criteria
- Evaluation of Potential Projects
- Detailed List of Project Components (Tasks)



Memo 3: Introduction

Potential Short-Term Projects

• Identifies projects prioritized in past plans and additional public priorities established in outreach efforts.

Project Screening & Prioritization

• Defines a methodology for screening and reprioritizing potential projects for the Qualified Entities' (QE's) STIF plans.

Recommendations for STIF Committee

• Provides preliminary short-term opportunity recommendations for consideration by the STIF Advisory Committee for each QE. STIF Advisory Committee to rank projects within 100% and 130% project lists.



Implementation Time Frames

- Near-term (FY 2019-2021):
 - Project is in an adopted plan (STIF requirement)
 - Project is reasonably well defined
- Short-term (FY 2022-2023):
 - Project is not in an adopted plan (not eligible for STIF funding until after TDP adoption)
 - Project requires additional definition



Sources of Potential Projects

Identified based on Memo 2 (Planning Precedents) and other sources

- Locally-adopted plans and policies eligible for STIF funding in near-term (FY 2019-21):
 - Central Oregon Regional Transit Master Plan (2013)
 - CET Rural Expansion Plan (2016)
 - Bend MPO Public Transit Plan (2013)
 - Central Oregon Coordinated Human Services Transportation Plan (2018)
 - Local Transportation System Plans or Transit Plans
- Other sources eligible for STIF funding in short-term (FY 2022-23) once CET 2040 plan is adopted:
 - Public outreach conducted for CET 2040 Transit Master Plan
 - Critical operational issues identified in Memo 1 (Existing Conditions) and/or by CET staff



Screening Questions & Criteria

Adopted Plan (Required)

Is the project in an adopted local/regional plan?

STIF Goals Does the project align with one or more of the seven STIF goals (following slides)

CET Goals Does the project align with one or more draft CET goals (following slides)

Critical Operational Issues Does the project address a critical operational issue or need (near-term implementation)?



STIF Goals

Criterion 1

• Increased frequency of bus service to areas with a high percentage of Low-Income Households.

Criterion 2

• Expansion of bus routes and bus services to serve areas with a high percentage of Low-Income Households.

Criterion 3

•Fund the implementation of programs to reduce fares for public transportation in communities with a high percentage of Low-Income Households.

Criterion 4

• Procurement of low or no emission buses for use in areas with 200,000 or more. [Irrelevant to CET]

Criterion 5

• The improvement in the frequency and reliability of service between communities inside and outside of the Qualified Entity's service area.

Criterion 6

• Coordination between Public Transportation Service Providers to reduce fragmentation in the provision of transportation services.

Criterion 7

•Implementation of programs to provide student transit service for students in grades 9-12.



CET Goals (Draft)

Goal 1

• Develop and maintain a public transit system that is well integrated with local communities, planning documents, and partner agencies.

Goal 2

• Provide convenient and attractive public transit choices for users throughout Central Oregon both within and between communities.

Goal 3

• Make riding easy and comfortable with improved stop amenities and information about how to ride readily available to residents, employees, and visitors.

Goal 4

•Enhance transit options to provide a time and cost competitive alternative to traveling by automobile and increase transit ridership while reducing automobile dependency.

Goal 5

• Evaluate emerging technologies and transit service models and how they might be used to support transportation options in Central Oregon.



Memo 3: Project Evaluation and Prioritization

Evaluation criteria to support prioritization

Community Support

Priorities from recent outreach for the TDP, or past plans

Demographics Number of people, low-income households (200% of federal poverty level), and jobs served within ½ mile

Service to Grade 9-12 Schools

Service to within ½ mile of high schools (grades 9-12)

Regional Connections

Connections between qualified entities or other transit service providers



- 237 participants during online open house (Jan-Feb 2019)
 - 19 Crook County residents
 - 121 Deschutes County residents
 - 14 Jefferson County residents
 - 83 unspecified residents
- Key takeaways:
 - Systemwide: Real-time information, reliability, customer information
 - Community Connector: More frequent, longer service hours, and Saturday service. Highest need on Redmond-Bend route.
 - Bend Local System: More frequent service, additional routes, longer weekday hours
 - Local Transit in Smaller Cities: additional input needed to define local priorities



	Overall	Assessment of Relative Priority by Geography				
Service Priorities and Needs	Assessment (237)	Crook County (19)	Deschutes County (121)	Jefferson County (14)	Unspecified County (83)	
Bend Service Priorities						
More frequent routes	High	High	High	Medium	High	
Additional service routes	Medium	Low	High	Low	Low	
Additional service days	Low	Medium	Low	Medium	Low	
Extended weekday hours	Medium	High	Medium	High	Medium	
Extended Saturday hours	Low	Medium	Low	High	High	
Community Connector/Other Rural Local Se	ervice Priorities					
More frequent routes	High	Low	High	Low	High	
Additional service days	Medium	Medium	Medium	Low	Medium	
Extended hours	Medium	Medium	High	High	Low	
Rural Local City Circulators	High	High	High	Medium	High	
Rider Experience Priorities						
Access to transit	Low	Medium	Low	Medium	Low	
Shelters & bus stops	Medium	Medium	Medium	High	Medium	
Technology	Medium	High	Medium	Medium	Low	
Customer service/reliability	Medium	High	Low	High	High	
Coverage Needs						
Better service in Bend	High	Low	High	Low	Medium	
More Community Connector service	High	Medium	Medium	Medium	High	
Expanded local services	Medium	High	Medium	High	Low	
More connections outside Central Oregon	Low	Low	Low	Medium	Low	



	Overall	Assessment of Relative Priority by Geography							
Service Priorities and Needs	Assessment (237)	Crook County (19)	Deschutes County (121)	Jefferson County (14)	Unspecified County (83)				
Bend Service Needs Service Fred	Bend Service Needs Service Frequency								
South 3 rd Street	High	Low	High	Low	High				
Brookswood	Low	Low	Medium	Low	Low				
Newport Ave	Medium	High	Low	Low	High				
North 3 rd Street	High	Low	High	Medium	High				
Wells Acres	Medium	Medium	Medium	Low	Medium				
Reed Market	Medium	Medium	Medium	High	Medium				
Greenwood Ave	High	High	High	High	High				
Colorado	Low	High	Low	Medium	Low				
Galveston/14th	Low	Low	Low	Medium	Low				
Bend Service Needs New Service)								
Northwest Bend	Low	Medium	Low	Medium	Low				
Northeast Bend	High	High	High	Low	High				
Southwest Bend	Low	Low	Medium	Low	Low				
Southeast Bend	High	Medium	High	Low	Low				
Downtown Core	Medium	Medium	Medium	Medium	High				
Century/14 th Street corridor	Low	Low	Low	Low	Low				
3 rd Street corridor	Medium	Medium	Medium	Low	High				
OSU-Cascades area	Medium	Low	Medium	Medium	Medium				
St. Charles area	High	High	High	High	High				



	Overall	Assessment of Relative Priority by Geography						
Service Priorities and Needs	Assessment (237)	Crook County (19)	Deschutes County (121)	Jefferson County (14)	Unspecified County (83)			
Community Connector Needs Service Frequency								
Warm Springs-Madras	Low	Low	Low	High	Medium			
Madras-Redmond	Medium	Medium	Medium	High	Medium			
Redmond-Bend	High	Medium	High	Medium	High			
Prineville-Redmond	Medium	High	Medium	Medium	High			
Sisters-Redmond	Low	Medium	Low	Medium	Low			
Sisters-Bend	Low	Low	Low	Low	Low			
Bend-La Pine	Medium	Low	High	Low	High			
Community Connector Needs Sa	turday Service							
Warm Springs-Madras	Medium	Medium	Low	High	Low			
Madras-Redmond	Medium	Medium	Medium	High	Low			
Redmond-Bend	High	High	High	Medium	High			
Prineville-Redmond	Medium	High	Medium	Medium	Medium			
Sisters-Redmond	Low	Medium	Low	Medium	Low			
Sisters-Bend	Low	Low	Medium	Low	Medium			
Bend-La Pine	Medium	Medium	High	Low	High			



	Overall	Assessment of Relative Priority by Geography								
Service Priorities and Needs	Assessment (237)	Crook County (19)	Deschutes County (121)	Jefferson County (14)	Unspecified County (83)					
Local Service Needs New Fixed-Route/Deviated Route										
Culver	Low	Low	Low	Medium	Low					
La Pine	Medium	Medium	High	Low	Medium					
Madras	Medium	Medium	Medium	High	Medium					
Metolius	Low	Low	Low	Medium	Low					
Prineville	High	High	Medium	Low	High					
Redmond	High	High	High	Medium	High					
Sisters	Low	Medium	Medium	Low	Medium					
Warm Springs	Medium	Low	Medium	High	Low					
Local Service Needs More D	ial-a-Ride Service	e								
Bend	High	Medium	High	Low	High					
Culver	Low	Low	Low	Medium	Low					
La Pine	Medium	Low	High	Low	Medium					
Madras	Medium	Medium	Medium	High	Low					
Metolius	Low	Low	Low	Medium	Low					
Prineville	High	High	Medium	Low	High					
Redmond	High	High	High	Medium	High					
Sisters	Low	Medium	Low	Low	Low					
Warm Springs	Medium	Low	Low	High	Medium					



	Overall	Assessment of Relative Priority by Geography						
Service Priorities and Needs	Assessment (237)	Crook County (19)	Deschutes County (121)	Jefferson County (14)	Unspecified County (83)			
Information & Technology Needs Information Sharing								
Wifi on buses	Low	Medium	Low	Low	Low			
Real-time arrival displays on shelters	High	Medium	High	Medium	High			
One app for fare payment and trip planning	Medium	High	Medium	Medium	Medium			
Real-time arrival displays on buses	Low	Low	Low	High	Medium			
Configure fare payments to allow credit cards on buses	High	High	Medium	High	Medium			
Information & Technology Needs Physical Improvements								
Better signage	High	High	Medium	Medium	Medium			
Visitor kiosks	Low	Low	Low	Low	High			
Better maps	High	Medium	High	High	Low			



Categories of Potential Projects

System Wide Projects of systemwide scope and significance, including vehicle replacement, capital technology projects, and programs

Community Connector Projects related to the regional system connecting communities in Central Oregon

Local Fixed-Route Service Projects specific to fixed-route and demand-response service or facilities in Bend

Local
Service
In Smaller
Cities

Projects related to enhancing local service and facilities in communities including Redmond, Prineville, Madras, La Pine, Sisters, and Warm Springs



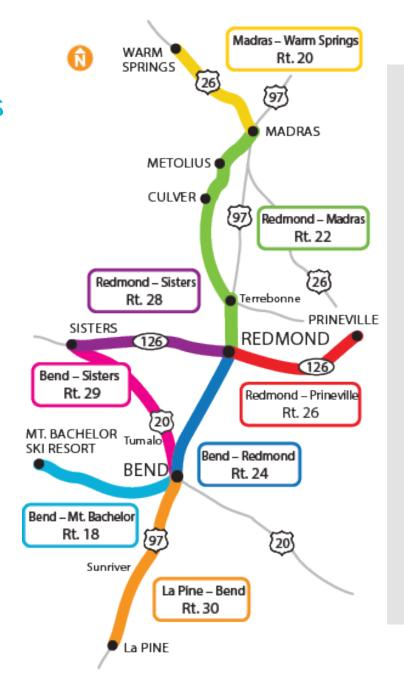
Systemwide Needs

- Replace end-of-life vehicles
 - Make transit reliable, comfortable, and attractive
- Technology
 - Replace dispatch system
 - More efficient scheduling
 - On-demand, mobile capabilities
 - Real-time information signage at secondary hubs:
 - North Bend
 - La Pine
 - Madras
- Marketing and outreach
 - Outreach for new/enhanced service, improve information and branding



Community Connector Overview of Potential Projects

- Additional AM/PM trips
 - Work/school trips
- More frequent AM/PM trips
 - Additional vehicles = highest cost
 - Priority: Route 24 Redmond-Bend
- Midday trips
 - Some routes have no midday service
 - Convenient for non-work trips (medical, shopping, etc.)
 - But can be lower ridership (varies)
- Later evening trips
 - Students, service sector jobs, entertainment
- Saturday service
 - Requires systemwide coordination
- New Routes
 - Madras-Warm Springs-Government Camp





Local Service in Smaller Cities Overview of Potential Projects

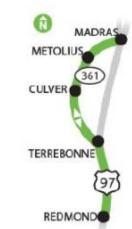
- Fixed-route service in Redmond?
- Deviated fixed-route (flex-route) service in other communities
 - Some fixed stops and schedules, with the ability to deviate off the route
 - Dial-A-Ride bus can operate
 - Community Connecter bus can also do local pickups/dropoffs with additional time in the schedule
 - Local design process needed
- Capital improvements
 - Bus stops for fixed-route or flex-route service
 - Facility improvements at secondary hubs
 - Real-time information



Community Connector

- Route 22 Madras-Redmond
 - Weekday trips:
 - AM/PM?
 - Midday?
 - Later evening?
 - Saturday service?





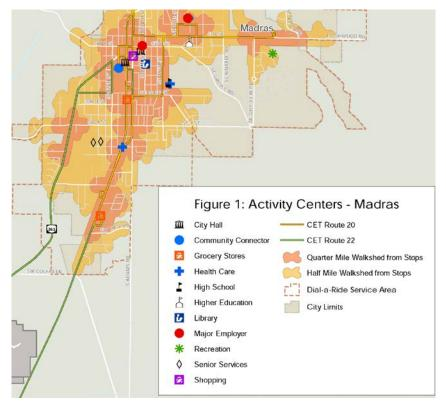
	NORTHBOUND					SOUTHBOUND				
	REDMOND HUB	TERREBONNE	CULVER E. 1ST ST.	METOLIUS	MADRAS DMV	MADRAS DMV	METOLIUS	CULVER E. 1ST ST.	TERREBONNE	REDMOND HUB
	5:38	-	6:03	6:11	6:18	6:28	6:35	6:43	7:00	7:10
	-	-	-	-	-	7:05	7:12	7:20	-	7:46
AM 🛧	7:18	-	7:43	7:51	7:58	8:08	8:15	8:23	8:40	8:50
PM ₩	2:30	2:39	2:56	3:04	3:11	3:21	3:28	3:36	-	4:02
	4:12	4:21	4:38	4:46	4:53	5:03	5:10	5:18	-	5:44
	5:54	6:03	6:20	6:28	6:35	6:45	6:52	7:00	-	7:26



Community Connector

- Route 22 Madras-Redmond
 - Additional stops in Madras?
 - South Madras?
 - Additional stops in Redmond?
 - Redmond Hospital/Walmart?









SAFEWAY

6:18

8:05

9:56

1:44

3:35

6:08

6:15

8:02

9:53

1:41

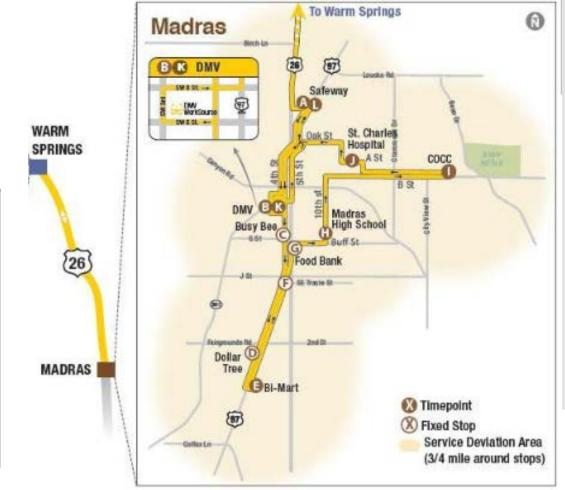
3:32

6:05

Community Connector

- Route 20 Warm Springs-Madras
 - Operates flex-route within Madras

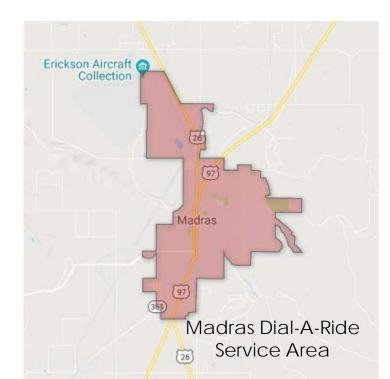
MADRAS										
1A	A	B	(3	H	0	0	K	0		
PLATEAU TRAVEL PLAZA	SAFEWAY	DMV	BI- MART	MADRAS HIGH SCHOOL	cocc	ST. CHARLES HOSPITAL	. DMV	SAFEWAY		
7:26	7:29	7:32	7:36	7:41	7:45	7:47	8:02	8:05		
9:17	9:20	9:23	9:27	9:32	9:36	9:38	9:53	9:56		
11:08	11:11	11:14	11:18	11:23	11:27	11:29	11:32	11:35		
2:56	2:59	3:02	3:06	3:11	3:15	3:17	3:32	3:35		
4:47	4:50	5:35	5:39	5:44	5:48	5:50	6:05	6:08		
6:59	7:02	7:05	-	-	-	-	-	-		

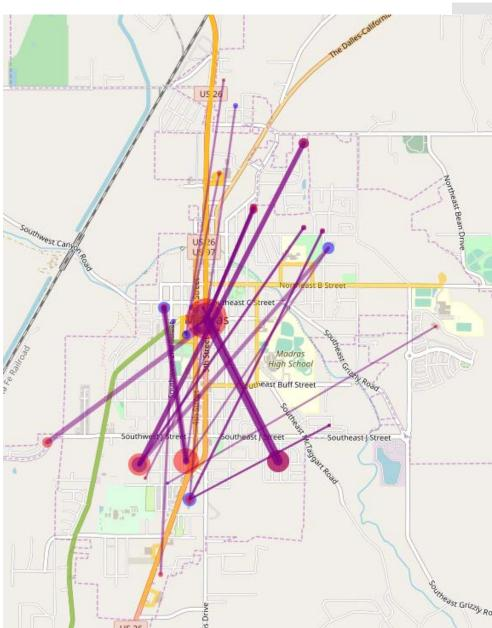




Local Service in Madras

- Existing Dial-A-Ride
 - Weekdays
 - 7:45am 5:30pm



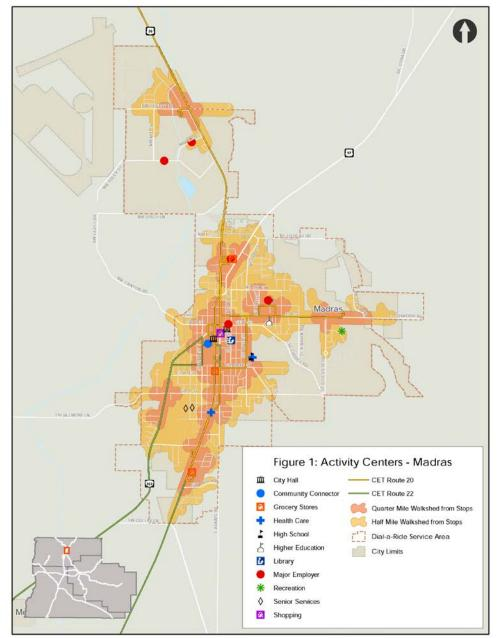




Potential Local Service Enhancements in Madras

- Additional flex-route service?
- Community Connector extension?
- Future Transit Center
- Saturday Service?
- Other?

¼ and ½ mile Walkshed of Route 20 and 22 Stops





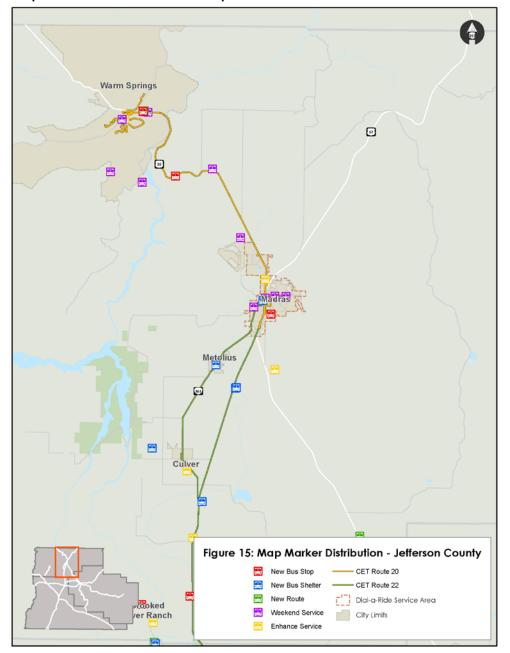
Needs in other communities:

- Served by Route 22:
 - Metolius
 - Culver
 - Terrebonne



Crooked River Ranch?

Open House #1 Input





Input on Near / Short-Term Priorities to/from Redmond


Community Connector

- Input on other routes?
 - Route 24 Redmond-Bend









01-20

	2	OUTHBOUND)	NORTHBOUND			
	REDMOND HWY 97 HUB @ ROBAL		HAWTHORNE STATION	HAWTHORNE STATION	ROBAL @ HUNNELL	REDMOND HUB	
	5:55	6:17	6:27	6:37	6:44	7:12	
	7:22	7:44	7:54	8:04	8:11	8:39	
	8:54	9:16	9:26	9:36	9:43	10:11	
AM 🛧	10:21	10:43	10:53	11:03	11:10	11:38	
PM ❖	12:23	12:45	12:55	1:05	1:12	1:40	
	2:23	2:45	2:55	3:05	3:12	3:40	
	3:50	4:13	4:23	5:05	5:12	5:40	
	5:50	6:12	6:22	6:32	6:39	7:07	
	7:10	7:32	7:42	7:52	7:59	8:27	



Local Service in Bend Overview of Potential Projects

- More frequent weekday service on key routes
 - 3rd Street (1 and 4)
 - Greenwood (7)
 - Downtown Bend (short route)
 - Others?
- Early evening service hours
- New routes (additional buses and stops)
 - Northeast Bend
 - Southeast Bend
- Saturday frequency and/or longer hours
- Limited Sunday service
- Capital improvements



Additional Short-Term Projects (Beyond FY 2019-2021)

- Not in an adopted plan or may need more definition/public input through master plan process:
 - Fare Programs
 - Ride-Hailing Services (e.g., Uber, Lyft, Taxis) Subsidy Pilot Program
 - Vanpool Programs
 - Service to Government Camp
 - Service to Sunriver area



Memo 2: Existing and Projected Funding

Statewide Transportation Improvement Fund

- STIF will provide an additional \$1.5 M in FY 2019 and an additional \$3.4 M to \$3.9 M in FY 2020 and FY 2021 for transit expansion/enhancement
- Existing and new funds total for all four QEs:





Memo 3: How to prioritize new funds?

Statewide Transportation Improvement Fund

- Qualified Entities (QEs) allocate funds to a ranked list of projects
- Projects may be within one or multiple Qes
- FY 2019: partial year focused on one-time costs
- Goal of Memo 3 and TAC meetings: develop consensus around how to prioritize funds across the region

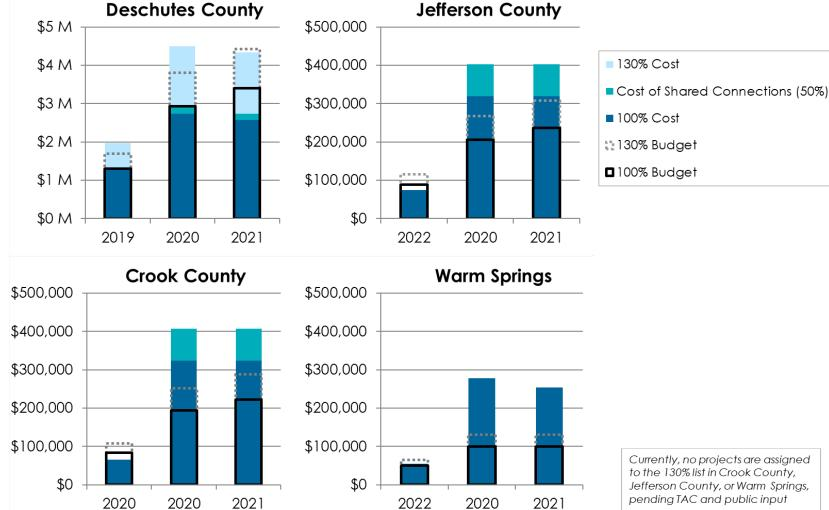




Memo 3: Funding Snapshot based on preliminary assignments

Costs vs. Available Funds - FY 2019 to 2021

Based on preliminary priorities/allocations



Currently, no projects are assigned to the 130% list in Crook County, Jefferson County, or Warm Springs, pending TAC and public input

Memo 3: Funding Snapshot based on preliminary assignments

Summary of Costs - FY 2021

Jefferson County

- 100% List: **\$319,000** exceeds **\$237,000** in funds
- 130% List: no additional projects (to be classified based on TAC/public input)
- Does not include shared connections
 - Route 26 serves Deschutes and Crook Counties
 - Route 22 serves Deschutes and Jefferson Counties
 - Total of \$333,000 in potential costs would need to be split by the QEs in some way
- Assuming a 50% split of shared connections:
 - Jefferson County 100% list: \$402,000
 - Exceeds 100% projection by \$165,000



Near / Short-Term Priorities for Madras

Discussion

- What are the priorities among the identified projects?
 - Local service in Madras?
 - Capital facilities in Madras (transit center and bus stops)
 - Community Connector Routes 20, 22, and 24
 - Other Community Connector routes?
 - Local service connections in Bend, Redmond, or other communities?
 - Service on weekdays vs. Saturdays?
- Are there other needs that have not been included and what is the time frame?
 - Near-term (1-2 years within current STIF plan)
 - Short-term (3-5 years subsequent STIF plans or other funding sources)

Next Steps

- Local Open Houses
 - Following local TAC meetings
- Project Steering Committee (RPTAC)
 - 4/3/2019 (1:30 3:30)
- Revise priorities based on inputs
 - Each QE's STIF Advisory Committee ranks projects within 100% and 130% lists
 - STIF Plans are due May 1, 2019
- Next TAC Meeting
 - Needs, TOD Strategies, Transit Service Plan, and Capital Plan
 - Occurring regionally August/September